NOTICE!!

These documents have been scanned!

Do not place un-scanned documents beneath this notice!

Do not remove this notice from this file!

GPO Jacket No. 560-102 Print Order 61540 Rise Business Services, LLC Job=AZ15 5/1/2019

Box Number= AZ15012

Claim Begin-End: AMC440526-AMC440549

1 Initial Receipt



AZ15012-4 AMC440519-AMC441162

AMC #	DATE CLOSED	ADJ INITIAL	REMARKS
	·····		
		-	

United States Department of the Interior Bureau of Land Management

DIV OF LANDS, MINRLS & ENERGY ONE N CENTRAL AVE PHOENIX, AZ 85004 -4427 Phone: 602-417-9200 Receipt

No:

3723680

Transaction #: 3828849 Date of Transaction: 12/15/2016 CUSTOMER: GRE INC 2091 E MURRAY HOLLADAY RD SUITE 22E SALT LAKE CITY, UT 84117-5017 US

LINE #	QTY	DESCRIPTION	REMARKS	UNIT PRICE	TOTAL
1	24.00	LOCATABLE MINERALS / MINING CLAIMS- NEW,UNADJUD, ONE OR MORE AUTH NOS / NEW MINING CLAIM PROCESSING FEE CASES: AMC440526/\$20.00, AMC440527/\$20.00, AMC440528/\$20.00, AMC440529/\$20.00, AMC440530/\$20.00, AMC440531/\$20.00, AMC440532/\$20.00, AMC440533/\$20.00, AMC440534/\$20.00, AMC440535/\$20.00, AMC440536/\$20.00, AMC440537/\$20.00, AMC440538/\$20.00, AMC440539/\$20.00, AMC440540/\$20.00, AMC440541/\$20.00, AMC440542/\$20.00, AMC440543/\$20.00, AMC440544/\$20.00, AMC440545/\$20.00, AMC440544/\$20.00, AMC440545/\$20.00, AMC440546/\$20.00, AMC440547/\$20.00, AMC440548/\$20.00, AMC440549/\$20.00		- n/a -	480.00
2	24.00	LOCATABLE MINERALS / MINING CLAIMS- NEW,UNADJUD, ONE OR MORE AUTH NOS / NEW MINING CLAIMS LOCATION FEE CASES: AMC440526/\$37.00, AMC440527/\$37.00, AMC440528/\$37.00, AMC440529/\$37.00, AMC440530/\$37.00, AMC440531/\$37.00, AMC440532/\$37.00, AMC440533/\$37.00, AMC440534/\$37.00, AMC440535/\$37.00, AMC440536/\$37.00, AMC440537/\$37.00, AMC440538/\$37.00, AMC440539/\$37.00, AMC440540/\$37.00, AMC440541/\$37.00, AMC440542/\$37.00, AMC440543/\$37.00, AMC440542/\$37.00, AMC440543/\$37.00, AMC440544/\$37.00, AMC440545/\$37.00, AMC440546/\$37.00, AMC440545/\$37.00, AMC440546/\$37.00, AMC440547/\$37.00, AMC440548/\$37.00, AMC440547/\$37.00,		- n/a -	888.00

3	LOCATABLE MINERALS / MINING CLAIMS- NEW,UNADJUD, ONE OR MORE AUTH NOS / NEW MINING CLAIMS MAINTENANCE FEE CASES: AMC440526/\$155.00, AMC440527/\$155.00, AMC440528/\$155.00, AMC440529/\$155.00, AMC440530/\$155.00, AMC440531/\$155.00, AMC440532/\$155.00, AMC440533/\$155.00, AMC440534/\$155.00, AMC440537/\$155.00, AMC440538/\$155.00, AMC440537/\$155.00, AMC440538/\$155.00, AMC440539/\$155.00, AMC440540/\$155.00, AMC440543/\$155.00, AMC440542/\$155.00, AMC440543/\$155.00, AMC440544/\$155.00, AMC440543/\$155.00, AMC440544/\$155.00, AMC440545/\$155.00, AMC440546/\$155.00, AMC440547/\$155.00, AMC440548/\$155.00, AMC440549/\$155.00		3720.00
		TOTAL: \$5	5,088.00

PAYMENT INFORMATION					
1	AMOUNT:	5088.00	POSTMARKED:	N/A	
	TYPE:	CHECK	RECEIVED:	12/14/2016	
	CHECK NO:	003839			
		GRE INC 2091 E MURRAY HOLLADAY RD SUITE 22E SALT LAKE CITY UT 84117-5017 US			

REMARKS

This receipt was generated by the automated BLM Collections and Billing System and is a paper representation of a portion of the official electronic record contained therein.

NOTICE!!

These documents have been scanned!

Do not place un-scanned documents beneath this notice!

Do not remove this notice from this file!

GPO Jacket No. 560-102 Print Order 61540 Rise Business Services, LLC Job=AZ15 5/1/2019

Box Number= AZ15012

Claim Begin-End: AMC440526-AMC440549

2 Correspondence



AZ15012-4 AMC440519-AMC441162



BUREAU OF LAND MANAGEMENT Arizona State Office One North Central Avenue, Suite 800 Phoenix, Arizona 85004-4427 www.blm.gov/az/



DEC 1 8 2018

In Reply Refer To: 3830 (9200) PB AMC437132, AMC440526, AMC443510

CERTIFIED MAIL - RETURN RECEIPT REQUESTED No. 9214 8901 9403 8376 3500 60

DECISION

:

:

GRE INC 331 S RIO GRANDE ST STE 201 SALT LAKE CITY, UT 84101-1436 This decision affects those claims shown in the block below.

AMC437134, AMC440532, AMC440534, AMC443511, AMC443512 HILLTOP, GIBSON EXTENSION, HOSEY, RADIO, UNITED STATES

MINING CLAIMS DECLARED FORFEITED

The mining claims listed above have been declared forfeited as of September 1, 2018, for failure to timely file the required maintenance fee payment or small miner's maintenance fee waiver (waiver).

Claimants are required to pay an annual non-refundable maintenance fee of \$155 per 20 acres or portion thereof, or submit a waiver, on or before September 1 of each year. These requirements were established by 30 U.S.C. 28f-1, as amended, and 43 CFR 3834 and 3835.

Our records do not show receipt of a maintenance fee payment or small miner waiver filed on or before the due date. Therefore, the claims listed above are forfeited.

Reclamation Requirements

This decision does not relieve you of the liability for reclamation of all areas disturbed by your activities on lands covered by the subject mining claim(s) and/or site(s). After you complete the reclamation, you must notify the authorized officer of the appropriate surface managing agency so that the authorized officer may conduct a final site inspection and determine whether you may

be released from liability. If you fail to reclaim the land to the satisfaction of the authorized officer, the surface management agency may cite you for noncompliance under its surface management regulations. For land administered by the Bureau of Land Management (BLM), if you fail to reclaim the land to the satisfaction of the authorized officer as required in 43 CFR Subpart 3809, the BLM will issue an order of noncompliance under 43 CFR 3809.601(a). If you fail to comply with the non-compliance order, BLM may take further action under 43 CFR 3809.604. Failure to conduct reclamation is a prohibited act that may subject you to criminal penalties. See 43 CFR 3809.605(h) and 43 CFR 3809.700.

Appeal Procedures

This decision may be appealed to the Interior Board of Land Appeals, Office of the Secretary, in accordance with the regulations contained in 43 CFR, Part 4, and the enclosed Form 1842-1. If an appeal is taken, your notice of appeal must be filed in this office (at the above address) within 30 days from receipt of this decision. The appellant has the burden of showing that the decision appealed from is in error.

If you wish to file a petition pursuant to regulation 43 CFR 4.21 (58 FR 4939, January 19, 1993) for a stay of the effectiveness of this decision during the time that your appeal is being reviewed by the Board, the petition for a stay must accompany your notice of appeal. A petition for a stay is required to show sufficient justification based on the standards listed below. Copies of the notice of appeal and petition for a stay **must** also be submitted to each party named in this decision and to the Interior Board of Land Appeals and to the appropriate Office of the Solicitor (see 43 CFR 4.413) at the same time the original documents are filed with this office. If you request a stay, you have the burden of proof to demonstrate that a stay should be granted.

Standards for Obtaining a Stay

Except as otherwise provided by law or other pertinent regulation, a petition for a stay of a decision pending appeal shall show sufficient justification based on the following standards:

- (1) The relative harm to the parties if the stay is granted or denied.
- (2) The likelihood of the appellant's success on the merits.
- (3) The likelihood of immediate and irreparable harm if the stay is not granted, and
- (4) Whether the public interest favors granting the stay.

Please include your AMC serial number(s) on all correspondence. If additional information is required, please call Pauline Brown at 602-417-9360.

Apren Jan

Lucas Lucero Deputy State Director Lands, Minerals, and Energy Division

Enclosure



Date Produced: 01/07/2019

ConnectSuite Inc.:

The following is the delivery information for Certified Mail[™]/RRE item number 9214 8901 9403 8376 3500 60. Our records indicate that this item was delivered on 01/02/2019 at 12:42 p.m. in SALT LAKE CITY, UT 84101. The scanned image of the recipient information is provided below.

Signature of Recipient :

Address of Recipient :

RIV CIMUM G

Thank you for selecting the Postal Service for your mailing needs. If you require additional assistance, please contact your local post office or Postal Service representative.

Sincerely, United States Postal Service

The customer reference number shown below is not validated or endorsed by the United States Postal Service. It is solely for customer use.



BUREAU OF LAND MANAGEMENT Arizona State Office One North Central Avenue, Suite 800 Phoenix, Arizona 85004-4427 www.blm.gov/az/



DEL 10 LUIS

In Reply Refer To: 3830 (9200) PB AMC440526

CERTIFIED MAIL - RETURN RECEIPT REQUESTED No. 9214 8901 9403 8376 3501 90

DECISION

:

:

:

KYLE D HUMBER 223 N 2ND E PRESTON, ID 83263-1108 This decision affects those claims shown in the block below.

AMC440530 DRAGOON

MINING CLAIMS DECLARED FORFEITED

The mining claims listed above have been declared forfeited as of September 1, 2018, for failure to timely file the required maintenance fee payment or small miner's maintenance fee waiver (waiver).

Claimants are required to pay an annual non-refundable maintenance fee of \$155 per 20 acres or portion thereof, or submit a waiver, on or before September 1 of each year. These requirements were established by 30 U.S.C. 28f-1, as amended, and 43 CFR 3834 and 3835.

Our records do not show receipt of a maintenance fee payment or small miner waiver filed on or before the due date. Therefore, the claims listed above are forfeited.

Reclamation Requirements

This decision does not relieve you of the liability for reclamation of all areas disturbed by your activities on lands covered by the subject mining claim(s) and/or site(s). After you complete the reclamation, you must notify the authorized officer of the appropriate surface managing agency so that the authorized officer may conduct a final site inspection and determine whether you may

be released from liability. If you fail to reclaim the land to the satisfaction of the authorized officer, the surface management agency may cite you for noncompliance under its surface management regulations. For land administered by the Bureau of Land Management (BLM), if you fail to reclaim the land to the satisfaction of the authorized officer as required in 43 CFR Subpart 3809, the BLM will issue an order of noncompliance under 43 CFR 3809.601(a). If you fail to comply with the non-compliance order, BLM may take further action under 43 CFR 3809.604. Failure to conduct reclamation is a prohibited act that may subject you to criminal penalties. See 43 CFR 3809.605(h) and 43 CFR 3809.700.

Appeal Procedures

This decision may be appealed to the Interior Board of Land Appeals, Office of the Secretary, in accordance with the regulations contained in 43 CFR, Part 4, and the enclosed Form 1842-1. If an appeal is taken, your notice of appeal must be filed in this office (at the above address) within 30 days from receipt of this decision. The appellant has the burden of showing that the decision appealed from is in error.

If you wish to file a petition pursuant to regulation 43 CFR 4.21 (58 FR 4939, January 19, 1993) for a stay of the effectiveness of this decision during the time that your appeal is being reviewed by the Board, the petition for a stay must accompany your notice of appeal. A petition for a stay is required to show sufficient justification based on the standards listed below. Copies of the notice of appeal and petition for a stay **must** also be submitted to each party named in this decision and to the Interior Board of Land Appeals and to the appropriate Office of the Solicitor (see 43 CFR 4.413) at the same time the original documents are filed with this office. If you request a stay, you have the burden of proof to demonstrate that a stay should be granted.

Standards for Obtaining a Stay

Except as otherwise provided by law or other pertinent regulation, a petition for a stay of a decision pending appeal shall show sufficient justification based on the following standards:

- (1) The relative harm to the parties if the stay is granted or denied,
- (2) The likelihood of the appellant's success on the merits.
- (3) The likelihood of immediate and irreparable harm if the stay is not granted, and
- (4) Whether the public interest favors granting the stay.

Please include your AMC serial number(s) on all correspondence. If additional information is required, please call Pauline Brown at 602-417-9360.

Jun Jan

Lucas Lucero Deputy State Director Lands, Minerals, and Energy Division

Enclosure



Date Produced: 12/31/2018

ConnectSuite Inc.:

The following is the delivery information for Certified Mail[™]/RRE item number 9214 8901 9403 8376 3501 90. Our records indicate that this item was delivered on 12/26/2018 at 04:35 p.m. in PRESTON, ID 83263. The scanned image of the recipient information is provided below.

Signature of Recipient :

Kyre Humber

Address of Recipient :

273 N Znd E

Thank you for selecting the Postal Service for your mailing needs. If you require additional assistance, please contact your local post office or Postal Service representative.

Sincerely, United States Postal Service

The customer reference number shown below is not validated or endorsed by the United States Postal Service. It is solely for customer use.



BUREAU OF LAND MANAGEMENT Arizona State Office One North Central Avenue, Suite 800 Phoenix, Arizona 85004-4427 www.blm.gov/az/



DEC 0 7 2017

In Reply Refer To: 3830 (9200) RM AMC440526

CERTIFIED MAIL - RETURN RECEIPT REQUESTED No. 7017 0660 0000 3024 2963

DECISION

•

TRAVIS JUNEAU; CHRISTA, JESSE JR, JOANNE AND LIAM SCHOONMAKER 127 ELLENBURG CENTER RD ELLENBURG CENTER, NY 12934-1923

This decision affects those claims shown in the block below.

AMC440526 BIG SPAR

MINING CLAIMS DECLARED FORFEITED

The mining claims listed above have been declared forfeited as of September 1, 2017, for failure to timely file the required maintenance fee payment or small miner's maintenance fee waiver (waiver).

Claimants are required to pay an annual non-refundable maintenance fee of \$155 per 20 acres or portion thereof, or submit a waiver, on or before September 1 of each year. These requirements were established by 30 U.S.C. 28f-1, as amended, and 43 CFR 3834 and 3835.

Our records do not show receipt of a maintenance fee payment or small miner waiver filed on or before the due date. Therefore, the claims listed above are forfeited.

Reclamation Requirements

This decision does not relieve you of the liability for reclamation of all areas disturbed by your activities on lands covered by the subject mining claim(s) and/or site(s). After you complete the reclamation, you must notify the authorized officer of the appropriate surface managing agency so that the authorized officer may conduct a final site inspection and determine whether you may be released from liability. If you fail to reclaim the land to the satisfaction of the authorized officer,

the surface management agency may cite you for noncompliance under its surface management regulations. For land administered by the Bureau of Land Management (BLM), if you fail to reclaim the land to the satisfaction of the authorized officer as required in 43 CFR Subpart 3809, BLM will issue an order of noncompliance under 43 CFR 3809.601(a). If you fail to comply with the non-compliance order, BLM may take further action under 43 CFR 3809.604. Failure to conduct reclamation is a prohibited act that may subject you to criminal penalties. See 43 CFR 3809.605(h) and 43 CFR 3809.700.

Appeal Procedures

This decision may be appealed to the Interior Board of Land Appeals, Office of the Secretary, in accordance with the regulations contained in 43 CFR, Part 4, and the enclosed Form 1842-1. If an appeal is taken, your notice of appeal must be filed in this office (at the above address) within 30 days from receipt of this decision. The appellant has the burden of showing that the decision appealed from is in error.

If you wish to file a petition pursuant to regulation 43 CFR 4.21 (58 FR 4939, January 19, 1993) for a stay of the effectiveness of this decision during the time that your appeal is being reviewed by the Board, the petition for a stay must accompany your notice of appeal. A petition for a stay is required to show sufficient justification based on the standards listed below. Copies of the notice of appeal and petition for a stay **must** also be submitted to each party named in this decision and to the Interior Board of Land Appeals and to the appropriate Office of the Solicitor (see 43 CFR 4.413) at the same time the original documents are filed with this office. If you request a stay, you have the burden of proof to demonstrate that a stay should be granted.

Standards for Obtaining a Stay

Except as otherwise provided by law or other pertinent regulation, a petition for a stay of a decision pending appeal shall show sufficient justification based on the following standards:

- (1) The relative harm to the parties if the stay is granted or denied,
- (2) The likelihood of the appellant's success on the merits,

Ϊ

- (3) The likelihood of immediate and irreparable harm if the stay is not granted, and
- (4) Whether the public interest favors granting the stay.

Please include your AMC serial number(s) on all correspondence. If additional information is required, please call RéAnn Myers at 602-417-9413.

Juras fuer

Lucas Lucero Deputy State Director Lands, Minerals, and Energy Division

Enclosure



BUREAU OF LAND MANAGEMENT Arizona State Office One North Central Avenue, Suite 800 Phoenix, Arizona 85004-4427 www.blm.gov/az/ NET CONTRACT SPACE CAUSE CAUSE

DEC 0 7 2017

In Reply Refer To: 3830 (9200) RM AMC440526

CERTIFIED MAIL - RETURN RECEIPT REQUESTED No. 7017 0660 0000 3024 2963

DECISION

:

÷

TRAVIS JUNEAU; CHRISTA, JESSE JR, JOANNE AND LIAM SCHOONMAKER 127 ELLENBURG CENTER RD ELLENBURG CENTER, NY 12934-1923

This decision affects those claims shown in the block below.

AMC440526 BIG SPAR

MINING CLAIMS DECLARED FORFEITED

The mining claims listed above have been declared forfeited as of September 1, 2017, for failure to timely file the required maintenance fee payment or small miner's maintenance fee waiver (waiver).

Claimants are required to pay an annual non-refundable maintenance fee of \$155 per 20 acres or portion thereof, or submit a waiver, on or before September 1 of each year. These requirements were established by 30 U.S.C. 28f-l, as amended, and 43 CFR 3834 and 3835.

Our records do not show receipt of a maintenance fee payment or small miner waiver filed on or before the due date. Therefore, the claims listed above are forfeited.

Reclamation Requirements

This decision does not relieve you of the liability for reclamation of all areas disturbed by your activities on lands covered by the subject mining claim(s) and/or site(s). After you complete the reclamation, you must notify the authorized officer of the appropriate surface managing agency so that the authorized officer may conduct a final site inspection and determine whether you may be released from liability. If you fail to reclaim the land to the satisfaction of the authorized officer,

the surface management agency may cite you for noncompliance under its surface management regulations. For land administered by the Bureau of Land Management (BLM), if you fail to reclaim the land to the satisfaction of the authorized officer as required in 43 CFR Subpart 3809, BLM will issue an order of noncompliance under 43 CFR 3809.601(a). If you fail to comply with the non-compliance order, BLM may take further action under 43 CFR 3809.604. Failure to conduct reclamation is a prohibited act that may subject you to criminal penalties. See 43 CFR 3809.605(h) and 43 CFR 3809.700.

Appeal Procedures

This decision may be appealed to the Interior Board of Land Appeals, Office of the Secretary, in accordance with the regulations contained in 43 CFR, Part 4, and the enclosed Form 1842-1. If an appeal is taken, your notice of appeal must be filed in this office (at the above address) within 30 days from receipt of this decision. The appellant has the burden of showing that the decision appealed from is in error.

If you wish to file a petition pursuant to regulation 43 CFR 4.21 (58 FR 4939, January 19, 1993) for a stay of the effectiveness of this decision during the time that your appeal is being reviewed by the Board, the petition for a stay must accompany your notice of appeal. A petition for a stay is required to show sufficient justification based on the standards listed below. Copies of the notice of appeal and petition for a stay **must** also be submitted to each party named in this decision and to the Interior Board of Land Appeals and to the appropriate Office of the Solicitor (see 43 CFR 4.413) at the same time the original documents are filed with this office. If you request a stay, you have the burden of proof to demonstrate that a stay should be granted.

Standards for Obtaining a Stay

Except as otherwise provided by law or other pertinent regulation, a petition for a stay of a decision pending appeal shall show sufficient justification based on the following standards:

- (1) The relative harm to the parties if the stay is granted or denied,
- (2) The likelihood of the appellant's success on the merits,
- (3) The likelihood of immediate and irreparable harm if the stay is not granted, and
- (4) Whether the public interest favors granting the stay.

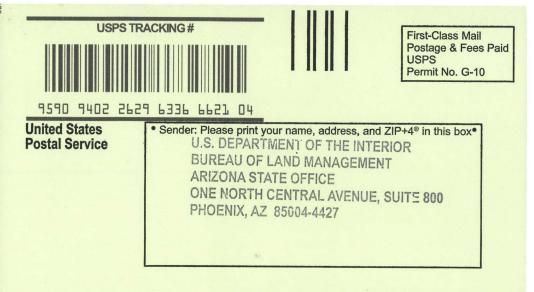
Please include your AMC serial number(s) on all correspondence. If additional information is required, please call RéAnn Myers at 602-417-9413.

Jureas Juse

Lucas Lucero Deputy State Director Lands, Minerals, and Energy Division

Enclosure

SENDER: COMPLETE THIS SECTION	COMPLETE THIS SECTION ON DELIVERY
 Complete items 1, 2, and 3. Print your name and address on the reverse so that we can return the card to you. Attach this card to the back of the mailpiece, or on the front if space permits. 	A. Signature A. Signature A. Signature A. Signature C. Agent Addressee B. Received by (Printed Name) C. Date of Delivery
1. Article Addressed to: TRAVIS JUNEAU; CHRISTA, JESSE JR, JOANNE V& LIAM SCHOONMAKER 127 ELLENBURG CENTER RD ELLENBURG CENTER NY 12934-1923 9200 RM AMC440526	 D. Is delivery address different from item 1? ☐ Yes If YES, enter delivery address below: ☐ No
9590 9402 2629 6336 6621 04 2 Article Number (Transfer from service label) 7017 0660 0000 3024 296	3. Service Type □ Priority Mail Express® □ Adult Signature □ Registered Mail™ □ Adult Signature Restricted Delivery □ Registered Mail ™ □ Certified Mail® □ Priority Mail Express® □ Certified Mail® □ Registered Mail Restricted Delivery □ Collect on Delivery Restricted Delivery □ Return Receipt for Merchandise □ Collect on Delivery Restricted Delivery □ Signature Confirmation ™ □ Insured Mail □ Signature Confirmation ™ □ 0) 0
PS Form 3811, July 2015 PSN 7530-02-000-9053	Domestic Return Receipt



UNITED STATES DEPARTMENT OF THE INTERIOR Bureau of Land Management Arizona State Office One North Central Avenue, Suite 800 Phoenix, Arizona 85004-4427

> OFFICIAL BUSINESS PENALTY FOR PRIVATE USE \$300

9200 RM

1st NSTA

RETURN

PHOENIX, ARIZONA

SOIS JAN - 2 D S: 01

TRAVIS JUNEAU; CHRISTA, JESSE JR, JOANNE & LIAM SCHOONMAKER 127 ELLENBURG CENTER RD ELLENBURG CENTER NY 12934-1923

7017 0660 0000 3024 2963

CERTIF

UNC

12931-19292

US POSTAGE

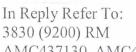
7IP 85004

041L111014

1. 1.



BUREAU OF LAND MANAGEMENT Arizona State Office One North Central Avenue, Suite 800 Phoenix, Arizona 85004-4427 www.blm.gov/az/ DEC 1 5 2017



AMC437130, AMC437935, AMC440367, AMC440526, AMC441034, AMC442189, AMC443322

CERTIFIED MAIL - RETURN RECEIPT REQUESTED No. 7017 0190 0000 4056 5607

DECISION

GRE INC 2091 E MURRAY HOLLADAY RD, STE 22 SALT LAKE CITY, UT 84117-5174 This decision affects those claims shown in the block below.

AMC437130, AMC437935, AMC440367, AMC440368, AMC440539, AMC441034, AMC442189, AMC443326, AMC443331 FESTERLING, MORNING STAR, RAWHIDE, RAWHIDE EXTENSION, MICA GIANT, BULL

CANYON, BLACK MOUNTAIN, COPPER QUEEN, TEXAS QUEEN

<u>MINING CLAIMS</u> DECLARED FORFEITED

The mining claims listed above have been declared forfeited as of September 1, 2017, for failure to timely file the required maintenance fee payment or small miner's maintenance fee waiver (waiver).

Claimants are required to pay an annual non-refundable maintenance fee of \$155 per 20 acres or portion thereof, or submit a waiver, on or before September 1 of each year. These requirements were established by 30 U.S.C. 28f-1, as amended, and 43 CFR 3834 and 3835.

Our records do not show receipt of a maintenance fee payment or small miner waiver filed on or before the due date. Therefore, the claims listed above are forfeited.

Reclamation Requirements

This decision does not relieve you of the liability for reclamation of all areas disturbed by your activities on lands covered by the subject mining claim(s) and/or site(s). After you complete the reclamation, you must notify the authorized officer of the appropriate surface managing agency so that the authorized officer may conduct a final site inspection and determine whether you may be released from liability. If you fail to reclaim the land to the satisfaction of the authorized officer, the surface management agency may cite you for noncompliance under its surface management regulations. For land administered by the Bureau of Land Management (BLM), if you fail to

reclaim the land to the satisfaction of the authorized officer as required in 43 CFR Subpart 3809, BLM will issue an order of noncompliance under 43 CFR 3809.601(a). If you fail to comply with the non-compliance order, BLM may take further action under 43 CFR 3809.604. Failure to conduct reclamation is a prohibited act that may subject you to criminal penalties. See 43 CFR 3809.605(h) and 43 CFR 3809.700.

Appeal Procedures

This decision may be appealed to the Interior Board of Land Appeals, Office of the Secretary, in accordance with the regulations contained in 43 CFR, Part 4, and the enclosed Form 1842-1. If an appeal is taken, your notice of appeal must be filed in this office (at the above address) within 30 days from receipt of this decision. The appellant has the burden of showing that the decision appealed from is in error.

If you wish to file a petition pursuant to regulation 43 CFR 4.21 (58 FR 4939, January 19, 1993) for a stay of the effectiveness of this decision during the time that your appeal is being reviewed by the Board, the petition for a stay must accompany your notice of appeal. A petition for a stay is required to show sufficient justification based on the standards listed below. Copies of the notice of appeal and petition for a stay **must** also be submitted to each party named in this decision and to the Interior Board of Land Appeals and to the appropriate Office of the Solicitor (see 43 CFR 4.413) at the same time the original documents are filed with this office. If you request a stay, you have the burden of proof to demonstrate that a stay should be granted.

Standards for Obtaining a Stay

Except as otherwise provided by law or other pertinent regulation, a petition for a stay of a decision pending appeal shall show sufficient justification based on the following standards:

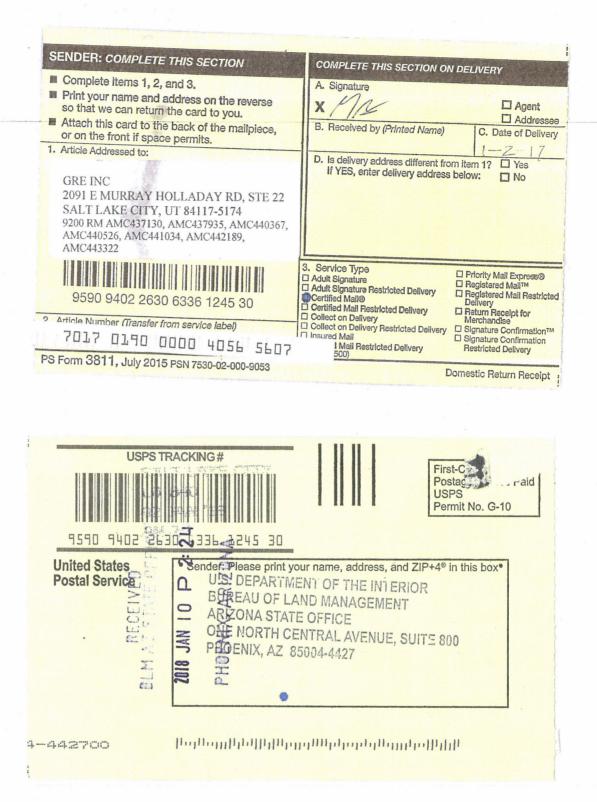
- (1) The relative harm to the parties if the stay is granted or denied,
- (2) The likelihood of the appellant's success on the merits,
- (3) The likelihood of immediate and irreparable harm if the stay is not granted, and
- (4) Whether the public interest favors granting the stay.

Please include your AMC serial number(s) on all correspondence. If additional information is required, please call RéAnn Myers at 602-417-9413.

Jueas from


Lucas Lucero Deputy State Director Lands, Minerals, and Energy Division

Enclosure





-442700





BUREAU OF LAND MANAGEMENT Arizona State Office One North Central Avenue, Suite 800 Phoenix, Arizona 85004-4427 www.blm.gov/az/

NOV 0 7 2017

In Reply Refer To: 3800 (9200) RM AMC440526

CERTIFIED MAIL – RETURN RECEIPT REQUESTED 7016 2140 0000 1629 2988

NOTICE

GRE INC : 2091 E MURRAY HOLLADAY RD STE 22E : SALT LAKE CITY, UT 84117-5174 : This Decision Affects Those Claims Shown in the Block Below.

AMC440531 GENERAL PATTON

Amendment(s) Not Processed

An amendment for the claim(s) listed above was received by the Bureau of Land Management (BLM) Arizona State Office. The amendment(s) cannot be processed for the following reason:

You cannot add new land to a claim with an amendment. It appears that you have moved the claim and taken in new land. The claim was originally located with a general course of North to South and in T. 4 N., R. 13 W., sec. 2, SW1/4 and sec. 3, SE1/4. The amendment puts the claim in a general course of Northeast to Southwest in T. 4 N., R. 13 W., sec. 2, SW1/4 and sec. 3, SE1/4. The tie-in from the survey monument to corner 1 of the claim has also changed.

If appropriate, please submit a corrected amendment or additional fees, within 30 days of your receipt of this notice. If the required information is not received with the 30-day timeframe, the amendment(s) will not be processed and the BLM will retain the non-refundable processing fees submitted.

If additional information is required, please contact RéAnn Myers at 602-417-9413. Please include your AMC serial number(s) on all correspondence.

ver fue

Lucas Lucero Deputy State Director Lands, Minerals and Energy Division

Enclosures





FAQs > (http://faq.usps.com/?articleId=220900)

Track Another Package +

Tracking Number: 70162140000016292988

Remove X

Your item was delivered at 8:56 am on November 16, 2017 in SALT LAKE CITY, UT 84101.

Oracle Content Oracle Content November 16, 2017 at 8:56 am DELIVERED SALT LAKE CITY, UT 84101 Get Updates 🗸 **Text & Email Updates Tracking History Product Information**

See Less 🔨

Can't find what you're looking for?

Go to our **FAQs (http://faq.usps.com/?articleId=220900)** section to find answers to your tracking questions.

SENDER: COMPLETE THIS SECTION

Complete items 1, 2, and 3.

Autiala Adda

1.

- Print your name and address on the reverse so that we can return the card to you.
- Attach this card to the back of the mailpiece, or on the front if space permits.

DARREN S LYONS 4229 79TH ST NW TULALIP WA 98271-6133 9200/RM/AMC440526



Service Type

Adult Signature

Certified Mail®

2995

Collect on Delivery

Mail

(00)

Adult Signature Restricted Delivery

Certified Mail Restricted Delivery

Collect on Delivery Restricted Delivery

Mail Restricted Delivery




2 Article Number (Transfer from service label) 7016 2140 0000 1629 Priority Mail Express®

- □ Registered Mail™
- Registered Mail Restricted Delivery
- Return Receipt for Merchandise
- □ Signature Confirmation™
- Signature Confirmation Restricted Delivery

PS Form 3811, July 2015 PSN 7530-02-000-9053

Domestic Return Receipt





BUREAU OF LAND MANAGEMENT Arizona State Office One North Central Avenue, Suite 800 Phoenix, Arizona 85004-4427 www.blm.gov/az/



NOV 0 7 2017

In Reply Refer To: 3800 (9200) RM AMC440526

CERTIFIED MAIL – RETURN RECEIPT REQUESTED 7016 2140 0000 1629 2995

NOTICE

DARREN S LYONS 4229 79TH ST NW TULALIP, WA 98271-6133 This Decision Affects Those Claims Shown in the Block Below.

AMC440531 GENERAL PATTON

Amendment(s) Not Processed

An amendment for the claim(s) listed above was received by the Bureau of Land Management (BLM) Arizona State Office. The amendment(s) cannot be processed for the following reason:

You cannot add new land to a claim with an amendment. It appears that you have moved the claim and taken in new land. The claim was originally located with a general course of North to South and in T. 4 N., R. 13 W., sec. 2, SW1/4 and sec. 3, SE1/4. The amendment puts the claim in a general course of Northeast to Southwest in T. 4 N., R. 13 W., sec. 2, SW1/4 and sec. 3, SE1/4. The tie-in from the survey monument to corner 1 of the claim has also changed.

If appropriate, please submit a corrected amendment or additional fees, within 30 days of your receipt of this notice. If the required information is not received with the 30-day timeframe, the amendment(s) will not be processed and the BLM will retain the non-refundable processing fees submitted.

If additional information is required, please contact RéAnn Myers at 602-417-9413. Please include your AMC serial number(s) on all correspondence.

tuens form

Lucas Lucero Deputy State Director Lands, Minerals and Energy Division

Enclosures

USPS.com® - USPS Tracking® Results





FAQs > (http://faq.usps.com/?articleId=220900)

Track Another Package +

Tracking Number: 70162140000016292995

Remove X

 \checkmark

Your item was delivered to an individual at the address at 2:20 pm on November 13, 2017 in MARYSVILLE, WA 98271.

Oracle Contract Delivered

November 13, 2017 at 2:20 pm DELIVERED, LEFT WITH INDIVIDUAL MARYSVILLE, WA 98271

Get Updates 🗸

Text & Email Updates

Tracking History

Product Information

See Less 🔨

Can't find what you're looking for?

Go to our FAQs (http://faq.usps.com/?articleId=220900) section to find answers to your tracking questions.

NOTICE!!

These documents have been scanned!

Do not place un-scanned documents beneath this notice!

Do not remove this notice from this file!

GPO Jacket No. 560-102 Print Order 61540 Rise Business Services, LLC Job=AZ15 5/1/2019

Box Number= AZ15012

Claim Begin-End: AMC440526-AMC440549

3 Transfers



AZ15012-4 AMC440519-AMC441162

AMC440526

2019-0018957 QCD 04/23/2019 01:40:54 PM Page: 1 of 1 Leslie M. Hoffman OFFICIAL RECORDS OF YAVAPAI COUNTY \$15.00 SILVER NICKEL MINING CO

When recorded mail to:

Silver Nickel Mining Co. 5822 W. Michelle Dr. Glendale, AZ 85308

1100

III BY CHRISTIAN THE THE CHE TO BAS DESCRIPTION AND A BUILT

	Space above this line for Recorder's use	PHq	2019	BLM
	QUITCLAIM DEED	DENIX	JUN 2	AZST
	(Exempt A.R.S. 11-1134 (A) (6)	ARIZ	D	IVED ATE O
KNOW ALL MEN BY THE	SE PRESENTS:	LONA	34 £	FFICE

FREDERIC M. and MARTHA M. ROTHERMEL, husband and wife, for the consideration of Ten,(10) Dollars, and other valuable considerations, does(do) hereby release, remise, and forever quitclaim unto, **SILVER NICKEL MINING CO.**, an Arizona corporation, all right, title and interest in that certain unpatented mining claim situated in YAVAPAI COUNTY, ARIZONA and described as follows:

AMC#	Claim Name	Recorded	T/R/Sec
440546	TUSCUMBIA	Fee # 2016-0063990	T11N R1W Sec21
IN WITNES	SS WHEREOF, I (we) have h	nereunto set my (our) hand and	seal this day o
Apr	1	2019	
Freek	les M Northen	2 Martha M. Ro.	ther me
FREDERIC	C M. ROTHERMEL	MARTHA M. ROTHE	ERMEL /
Λ			

State of Arizona County of Mauicopa

4/1/7,

ACKNOWLEDGMENT

On this 1 day of April

01 · 11

, 2019 before me, the undersigned Notary Public,

Personally appeared, **FREDERIC M. ROTHERMEL and MARTHA M. ROTHERMEL** Known to me to be the individual(s) who executed the foregoing instrument and acknowledged the same to be his (her) free act and deed.

May 29, 2022 My Commission Expires:

Notary Public



RD

Silver Nickel Mining Co 2222 W Clearview Trl Anthem, AZ 85086



Bureau of Land Mgt. One N. Central Ave. Phoenix, AZ 85004 BLM AZ STATE OFFICE

85004-442700

United States Department of the Interior Bureau of Land Management DIV OF LANDS, MINRLS & ENERGY ONE N CENTRAL AVE PHOENIX, AZ 85004 -4427 Phone: 602-417-9200

Receipt

No:

4488310

Transaction #: 4608423 Date of Transaction: 06/21/2019

CUSTOMER:

FRED M ROTHERMEL 5822 W MICHELLE DR GLENDALE,AZ 85308-1244 US

LINE #	QTY	DESCRIPTION	REMARKS	UNIT PRICE	TOTAL
1	1.00	LOCATABLE MINERALS / MINING CLAIMS- NOT NEW-UNADJUD,ONE AUTH NO. ONLY / MINING CLAIM MONEY RECEIVED CASES: AMC440546/\$15.00	TRANSFER (1)	- n/a -	15.00
	TOTAL: \$15.00				

PAYMENT INFORMATION					
1	AMOUNT:	15.00	POSTMARKED:	N/A	
	TYPE:	CHECK	RECEIVED:	06/21/2019	
	CHECK NO:	1302			
		ROTHERMEL, FRED M 2222 W CLEARVIEW TRL ANTHEM AZ 85086 US			

REMARKS

This receipt was generated by the automated BLM Collections and Billing System and is a paper representation of a portion of the official electronic record contained therein.

WHEN RECORDED MAIL TO RICHARD SLACK P.O., BOX 3602 RAMONA. CA 92065

440526

QUIT CLAIM DEED		
	N, the sufficiency and receipt of which is here	
RICHARO D SLACK	does bereby forever quit claim all his r	ight title and interact in
	the supplemental attachment, attached here	
4683 S. LA RIQUEZA	RD FORT MOHAUE, AZ 86	424
IN WITNESS WHEREOF, grantor has exect	RD F ART MOHAUE, AZ 86 uted this instrument as of this 15 day of	DEC, 2013
Richard D Stulles		
Exempt from A.R.S. 11-1133 and 11-11	37/B) by A D S 11 1134(A)(6)	
	57(b) by A.N.S. 11-1134(A)(b)	
	Antmall MODELL COTTON	AMP # 114AF49
STATE OF ARIZONA)	OPTED IN SER IT THE	MIL 4100 12
STATE OF ARIZONA) () ss. [County of <u>MOHAUE</u>)	OCATED TO DEC, IT TOWNSHIP I	YN RAMEE 20W
ŀ	e, a Notary Public, this day of	
Ву:		
Notary Public	SEE ATTACHED FOR	
My Commission Expires	OFFICIAL NOTARIZATION -	
	nuenia, Ak	DEC DEC
	> • •	18
	Ľ	S
		Form MCF120
This forms is an		Revised July 2014
I his form is av	vailable from the Arizona Geological Survey	and may be reproduced.
		a via di Alam II il Man
		JAN 3 0 2019

BY: RAM

GOVERNMENT CODE § 8202

CALIFORNIA JURAT WITH AFFIANT STATEMENT D See Attached Document (Notary to cross out lines 1-6 below) See Statement Below (Lines 1-6 to be completed only by document signer[s], not Notary) Signature of Document Signer No. 1 Signature of Document Signer No. 2 (if any) A notary public or other officer completing this certificate verifies only the identity of the individual who signed the document to which this certificate is attached, and not the truthfulness, accuracy, or validity of that document. State of California Subscribed and sworn to (or affirmed) before me County of San Diego on this 15 day of <u>Percenter</u>, 2018, by Date Month Year by Richard D. Slade (1) **BARRI GROVES** Commission No 2136742 DTARY PUBLIC - CALIFORNIA SAN DIEGO COUNTY (and (2)_ Name(s) of Signer(s) Commission Expires December 13, 2019

proved to me on the basis of satisfactory evidence to be the person(s) who appeared before me.

Signature	Mur with a
	Signature of Notary Public
	ON S F
	7 7

Though this section is optional, completing this information can deter alteration of the document or fraudulent reattachment of this form to an unintended document.

Seal Place Notary Seal Above

Description of Attached Document		
Title or Type of Document: Quit (INM Pled	_ Document Date:	12-15-2018
Number of Pages: Signer(s) Other Than Named Above:		
Number of Pages: 2 Signer(s) Other Than Named Above:		XXXXXXXXXXXXXXXXXXXXXXXXXXXXXXXXXXXXXX

©2014 National Notary Association • www.NationalNotary.org • 1-800-US NOTARY (1-800-876-6827) Item #5910

	PHOENIX	2016 DEC	1 1 1
			ARE D
BLM Date	•		RECEIVED
Stamp	41Z0	U T	-0
	HA A	:. 30	٠ ٦
		BLM X. Air Date Air	DEC 14 DENIX.

situated in <u>Mohave</u> County, Arizona. This claim is <u>1500</u> feet in length and <u>600</u> feet in width.

The <u>Oatman Northwestern</u> Lode Mining Claim is located pursuant to 43 C.F.R. 3832.12 (b), and described by metes and bounds, including a description of the tie to an official survey monument as follows: <u>Beginning at Northeast corner #1, thence 600 feet South at 180° to Southeast corner #2, thence 1500 feet West at 270° to Southwest corner #3, thence 600 feet North at 0°, to Northwest corner #4, thence 1500 feet East at 90° back to Northeast corner #1, place of beginning.</u>

Tie Point: Beginning at T<u>19N</u> R<u>20W</u> survey monument for corner of sections 7, 8, 17, 18 thence South 82° 2 minutes 11 seconds East a distance of 2,458 feet to claim corner #1.

The location monument on which this notice is posted is situated within Section <u>17</u>, Township <u>19N</u>, Range <u>20W</u>, Gila Salt River Base and Meridian, Arizona and this claim encompasses portions

of the following quarter section (s), section (s), Township (s) and Range (s) <u>NW ¼ OF SECTION 17</u> T19N R20W

Gila and Salt River Meridian, Arizona.

This Notice of Location has been written to capture mineral rights within its boundaries, only on open and locatable ground. In the case that some or parts of the claim boundaries overlap private or patented land it is understood that no rights or ownership is implied or assumed in relation to that portion of the claim. In the case that any part of this claim boundary may overlap another, pre-existing claim, it is understood that no rights or ownership is implied or assumed in relation of the claim. Any overlap or overstaking that has occurred is solely due to standard sizing of claims and there is no claim or ownership implied or assumed in claims and there is no claim or ownership implied or assumed in the claim.

DATED AND POSTED on the ground this 24 day of OCTOBER, 2016.

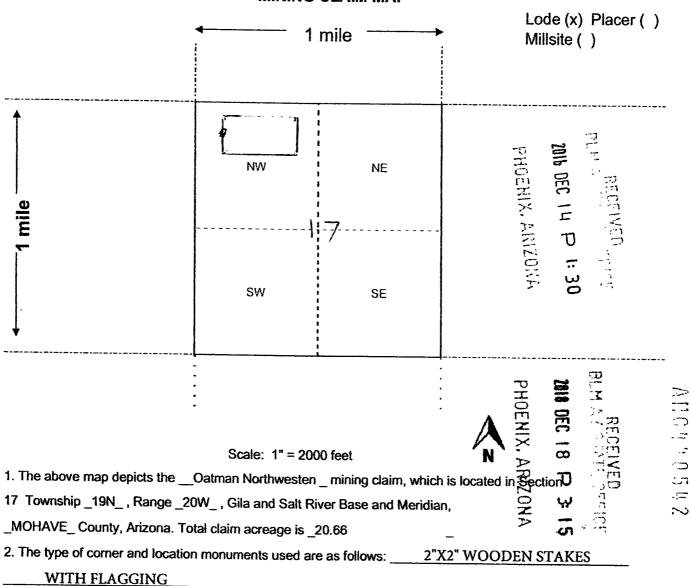
LOCATOR (s)

Crystal Sutton (agent for GRE Inc)

Form MCF100

OENIX. ARIZONA

8



MINING CLAIM MAP

3. The bearings and distances in degrees and feet between claim corners and to a public land survey monument are as depicted on the map.

4. If the claim is a placer or millsite claim with exterior limits conforming to legal subdivisions of the public survey, provide a legal description of the claim _____



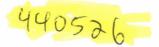
United States Department of the Interior Bureau of Land Management	Receipt		
DIV OF LANDS, MINRLS & ENERGY ONE N CENTRAL AVE PHOENIX, AZ 85004 -4427 Phone: 602-417-9200	No:	4338472	
Transaction #: 4455293 Date of Transaction: 12/19/2018			
CUSTOMER:			
RICHARD D SLACK PO BOX 3601 RAMONA,CA 92065-0962 US			

LINE #	QTY	DESCRIPTION	REMARKS	UNIT PRICE	TOTAL
1	1.00	LOCATABLE MINERALS / MINING CLAIMS- NOT NEW-UNADJUD,ONE AUTH NO. ONLY / MINING CLAIM MONEY RECEIVED CASES: AMC440542/\$15.00	QUIT CLAIM/1	- n/a -	15.00
			ΤΟΤ	AL:	\$15.00

		PAYMENT INFORMATION	1
1	AMOUNT:	15.00	POSTMARKED: N/A
	TYPE:	CHECK	RECEIVED: 12/19/2018
	CHECK NO:	285	
		SLACK, RICHARD D PO BOX 3601 RAMONA CA 92065-0962 US	

REMARKS

This receipt was generated by the automated BLM Collections and Billing System and is a paper representation of a portion of the official electronic record contained therein.



PHOENIX, ARIZONA

in σ



When Recorded Mail To: **GRE Inc** 331 S. Rio Grande Street Suite #201 SLC. UT 84101

Quit Claim Deed

Quit Claim Deed Exempt Per ARS 11-1134 A6

THE GRANTOR(S): GRE, Inc., of the City of Salt Lake, County of Salt Lake, State of Utah, 84101

For and in consideration of monetary compensation, do CONVEY and QUIT CLAIM to:

THE GRANTEE(S):

- Monty J Heffley of 24314 E. Sprague Ave, in the city Liberty Lake, county of Spokane, state of WA 99019
- John E Heffley of 24314 E. Sprague Ave, in the city Liberty Lake, county of Spokane, state of WA 99019, .

In the form of Sole Ownership, all interest in the following described Mining Claim Property(s) situated in the County of Mohave, in the State of Arizona, to wit:

St. Louis, AMC #440544 Located in Section. 8 and 17, Township 22N, Range 17W .

Hereby releasing and waiving all rights under and by virtue of the Mining and Location laws of the State of

Arizona. Dated this 26th day of September, 2018 Signature(s) of Grantor(s): an JESSICA SHUMAN GRE, Inc. Representative Name & Address of Preparer: JESSICA SHUMAN, an Agent for GRE, Inc. -331 S. Rio Grande Street, Suite #201, SLC, UT 84101 SIGNED SIGNED Signature of Claim owner's agent JESSICA SHUMAN JESSICA SHUMAN BY Printed name of Claim owner's agent STATE OF UTAH COUNTY OF SALT LAKE On the 26th day of September, 2018, JESSICA SHUMAN did personally appear before me, the Undersigned notary public in and for the County of Salt Lake, in said State of Utah, Who acknowledged to me that he/she signed it freely and voluntarily for the purposes therein mentioned. Notary Public of Salt Lake County, Utah PARKER C. STECK Notary Public State of Utah 2019 My commission expires on: My Commission Expires on: November 5, 2019 Comm. Number: 686065 2018

9/26/2018 BLM AZ STATE OFFICE PHOENIX. ARIZONA

GRE, Inc. 331 S. Rio Grande Street Suite #201 SLC, UT 84101

Arizona BLM

Re: 1 Quit Claim Deed

Dear Arizona BLM Cashier,

Please find enclosed one quit claim deed (s) for filing. I understand there is a fee for recording this documents. Please find a check addressed to the BLM for these fees. Please send the recorded documents back to GRE, Inc.

12


00

Thank you for your time and efforts.

Sincerely,

GRE Accounting 385-218-2138 accounting@goldrushexpeditions.com www.goldrushexpeditions.com

4279792



United States Department of the Interior Bureau of Land Management Receipt			
DIV OF LANDS, MINRLS & ENERGY ONE N CENTRAL AVE PHOENIX, AZ 85004 -4427 Phone: 602-417-9200	No: 4279792		
Transaction #: 4395685 Date of Transaction: 10/09/2018			
CUSTOMER:			
GRE INC 331 S RIO GRANDE ST STE 201 SALT LAKE CITY,UT 84101-1136 US			

LINE #	QTY	DESCRIPTION	REMARKS	UNIT PRICE	TOTAL	- P ⁰
1	1.00	LOCATABLE MINERALS / MINING CLAIMS- NOT NEW-UNADJUD,ONE AUTH NO. ONLY / MINING CLAIM MONEY RECEIVED CASES: AMC440544/\$20.00	TRF/2	- n/a -	20.00	BS. and earneally marrially
			ТОТ	AL:	\$20.00	

PAYMENT INFORMATION					
1	AMOUNT:	20.00	POSTMARKED: N/A		
	TYPE:	CHECK	RECEIVED: 10/05/2018		
	CHECK NO:	004531			
		GRE INC			
		331 S RIO GRANDE ST			
		STE 201			
		SALT LAKE CITY UT 84101-1136	US		

REMARKS

This receipt was generated by the automated BLM Collections and Billing System and is a paper representation of a portion of the official electronic record contained therein.

https://ilmocop0ap933.blm.doi.net/cgibin/cbsp/zorder



Coladonato, Tina <tcoladon@blm.gov>

Fwd: [EXTERNAL] RE: Additional Processing Fees Required

2 messages

Mattson, Robert <rmattson@blm.gov> To: Tina Coladonato <tcoladon@blm.gov> Fri, Nov 2, 2018 at 11:54 AM

Customer sent this to me.

Robert Mattson BLM, Arizona State Office Legal Instruments Examiner 9200 Lands, Minerals & Energy

------ Forwarded message ------From: **Accounting** <accounting@goldrushexpeditions.com> Date: Fri, Nov 2, 2018 at 11:52 AM Subject: [EXTERNAL] RE: Additional Processing Fees Required To: Mattson, Robert <rmattson@blm.gov>

Robert,

I have attached the BLM credit card authorization form for the additional requested fees.

Please let me know if you need anything else.

Thanks,

Jessica OShuman

Vice President, GRE, Inc.

385-218-2138

www.goldrushexpeditions.com

Find us on Facebook

Daily updates on Facebook!

Sent: Thursday, November 01, 2018 2:09 PM To: Accounting <accounting@goldrushexpeditions.com> Subject: Additional Processing Fees Required

The Arizona State Office, Bureau of Land Management, received your conveyance document

to transfer interest in your mining claim AMC 440544.

Due to a processing fee increase effective October 1, 2018, we did not receive sufficient fees with your document . The fee increased from \$10.00 per mining claim, per grantee, to \$15.00

per mining claim, per grantee. Please mail in the amount of \$10.00 additional dollars or call our public room at 602-417-9200 to pay with credit card over the phone. Address your payment to the ATTN of Robert Mattson. We cannot process your documents until we receive the additional fees. Please include your Arizona Mining Claim (AMC) serial number(s) and claim name(s) when submitting the additional fees and let us know it is to pay the additional fees for your transfer document. If additional information is required, please contact Robert Mattson at

602-417-9565 or rmattson@blm.gov

Robert Mattson

BLM, Arizona State Office

Legal Instruments Examiner

9200 Lands, Minerals & Energy



Mattson, Robert <rmattson@blm.gov> To: Tina Coladonato <tcoladon@blm.gov> Mon, Nov 5, 2018 at 6:15 AM

Name and Address of Preparer: Jessica Shuman, an Agent for GRE, Inc - 331 S. Rio Grande Street, Suite # 201, SLC, UT 84101. Transaction # 4395685 Receipt # 4279792

Thanks Tina,

Robert Mattson BLM, Arizona State Office Legal Instruments Examiner 9200 Lands, Minerals & Energy

[Quoted text hidden]

4299246

.

United States Department of the InteriorReceiptBureau of Land ManagementReceiptDIV OF LANDS, MINRLS & ENERGY
ONE N CENTRAL AVE
PHOENIX, AZ 85004 -4427No: 42Phone: 602-417-920042Transaction #: 4415435Date of Transaction: 11/05/2018

CUSTOMER:

JESSICA SHUMAN 331 S RIO GRANDE ST STE 201 SALT LAKE CITY,UT 84101-1436 US

LINE #	QTY	DESCRIPTION	REMARKS	UNIT PRICE	TOTAL	»10 h
1	1.00	LOCATABLE MINERALS / MINING CLAIMS-NOT NEW-UNADJUD,ONE AUTH NO. ONLY / MINING CLAIM MONEY RECEIVED CASES: AMC440544/\$10.00	ADDITIONAL TRANSFER FEES	- n/a -	10.00	Parnal Manual AR
			TOTA	L:	\$10.00	11/201.

PAYMENT INFORMATION						
NOTE: It	NOTE: Items will appear on credit card statement as "Bureau of Land Mgmt CO".					
1	AMOUNT:	10.00	POSTMARKED:	N/A		
	TYPE:	CREDIT CARD	RECEIVED:	11/05/2018		
		SHUMAN, JESSICA 331 S RIO GRANDE ST STE 201 SALT LAKE CITY UT 84101-1436 U	S			
		XXXXXXXXXXX4137	AUTH CODE:	017968		
	NAME ON CARD:	JESSICA SHUMAN				
	SIGNATURE:					

REMARKS

This receipt was generated by the automated BLM Collections and Billing System and is a paper representation of a portion of the official electronic record contained therein.

AMC440526

CD

When Recorded Mail to:

GRE, Inc. 2091 E. Murray Holladay Road # 22E Salt Lake City, UT 84117

Salt Lake City, UT 84117	H	19	5
QUIT CLAIM DEED	DENI	SEP	NZR
EXEMPT: A.R.S. Sec. 11-1134 (A) (4)	X. A	12	STA
KNOW ALL MEN BY THESE PRESENTS:	RIZ	σ	VED
	NC	3	11
	A	Lħ	ICE

That I, JESSICA SHUMAN, Vice President of GRE, Inc., the undersigned Grantor, for the consideration of approximately 20 acres of real property located in Mohave County, Arizona, fully described in attachment "A", do hereby release, remise, and forever quitclaim unto FREDERIC M. ROTHERMEL and MARTHA M ROTHERMEL, Husband and Wife, of 10259 N. 103 Avenue. Sun City, Arizona 85351 – 4464, all right, title and interest in that certain Mining Load Claim, situated in Yavapai County, State of Arizona, by virtue of the Mining and Location Laws of the State of Arizona, to wit:

Tuscumbia, AMC #440546 Located in Sec. 21, Township 11N, Range 1W.

DATED this <u>Ath</u> day of <u>September</u>, 2017.

JESSICA SHUMAN

VICE PRESIDENT/ GRE INC,

OCT 10 2377

Prepared by: Debra Adams AZCLDP # 81751

3976233


STATE OF <u>Jtan</u>) COUNTY OF <u>Salt Leike</u>

On the <u>S</u> day of <u>S</u> <u>Harber</u>, 2017., before me, the undersigned Notary Public, personally appeared JESSICA SHUMAN, personally known to me (or proved to me on the basis of satisfactory evidence) to be the person whose name is subscribed to the attached instrument and acknowledged to me that she executed the same in her authorized capacity, and that by her signature on the instrument, GRE, Inc., the entity upon behalf of which she acted, executed the instrument.

WITNESS my hand and official seal.

My Commission Expires:

24M Recember, 2018



NOTARY PUBLIC



ATTACHMENT "A"

Parcel # 1

LOT 188 OF SANDY RIVER RANCHEROS, according to the plat thereof recorded June 21, 1961, at Fee No. 104518 in the office of the recorder of Mohave County, Arizona.

Except all oil, gas, coal and other minerals, as reserved in instrument recorded in Book 81 of Deeds, Page 27. Now or formerly identified as Mohave County Assessor's Parcel No. 102-40-060.

Parcel # 2

THE Northwest Quarter of the Southeast Quarter of the Northwest Quarter of Section 15, Township 21 North, Range 12 West, of the Gila and Salt River Base and Meridian, Mohave County Arizona.

EXCEPT Therefrom, all coal, oil, gas, and mineral deposits as reserved in instrument recorded in Book 73 of Deeds, Page 437. Also known as Mohave County Assessor's parcel identification number 353-08-014.

BLM A STATE OFFICE

* e

.



9/8/2017

GRE, Inc. 2091 E. Murray Holladay Road Suite #22E SLC, UT 84117

Arizona BLM

Re: One Quit Claim Deed(s)



Dear Arizona BLM Cashier,

Please find enclosed One Quit Claim Deed (s) for filing. I understand there is a fee for recording each of these documents. I have enclosed a check for the fees. Please apply the appropriate amount owed for filing fees and send a receipt with the recorded documents.

I have also enclosed a postage paid envelope for the document(s) to be returned.

Thank you for your time and efforts.

Sincerely,

GRE Accounting 385-218-2138 accounting@goldrushexpeditions.com www.goldrushexpeditions.com

2091 E Murray Holladay Rd. Ste. 22E, Salt Lake City. UT. 84117



RECEIVED BLM A7 STATE OFFICE 2011 SEP 12 P 2: 4 PHOENIX, ARIZONA



Arizona BLM Attn: Cashier One N. Central Ave., Ste. 800 Phoenix, AZ 85004



United States Department of the Interior Bureau of Land Management DIV OF LANDS, MINRLS & ENERGY ONE N CENTRAL AVE

PHOENIX, AZ 85004 -4427 Phone: 602-417-9200

No:

3976233

Receipt

Transaction #: 4086273 **Date of Transaction:** 09/13/2017

CUSTOMER:

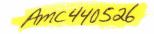
GRE INC 2091 E MURRAY HOLLADAY RD STE 22E SALT LAKE CITY,UT 84117-5017 US

LINE #	QTY	DESCRIPTION	REMARKS	UNIT PRICE	TOTAL
1	1.00	LOCATABLE MINERALS / MINING CLAIMS- NOT NEW-UNADJUD,ONE AUTH NO. ONLY / MINING CLAIM MONEY RECEIVED CASES: AMC440546/\$20.00	TRF/2	- n/a -	20.00
			ΤΟΤ	AL:	\$20.00

PAYMENT INFORMATION						
1	AMOUNT:	20.00	POSTMARKED:	N/A		
	TYPE:	CHECK	RECEIVED:	09/12/2017		
	CHECK NO:): 004248				
		GRE INC 2091 E MURRAY HOLLADAY RD STE 22E SALT LAKE CITY UT 84117-5017 US				

REMARKS

This receipt was generated by the automated BLM Collections and Billing System and is a paper representation of a portion of the official electronic record contained therein.



PHOENIX. ARIZONA

2011 DEC 18 P 2:

RECEIVED



When Recorded Mail To: GRE Inc 331 S. Rio Grande Street Suite #201 SLC, UT 84101

Quit Claim Deed

Quit Claim Deed Exempt Per ARS 11-1134 A6

THE GRANTOR(S): GRE, Inc., of the City of Salt Lake, County of Salt Lake, State of Utah, 84117

For and in consideration \$2,500.00 (Two Thousand Five Hundred Dollars and Zero Cents), do CONVEY and QUIT CLAIM to:

THE GRANTEE(S):

 <u>Westrick Investments LLC</u> of <u>6411 Gratiot Ave</u>, in the city <u>SAINT CLAIR</u>, county of <u>SAINT CLAIR</u>, state of <u>MI</u> <u>48079</u>,

In the form of Sole Ownership, all interest in the following described Mining Claim Property(s) situated in the County of <u>Mohave</u>, in the State of <u>Arizona</u>, to wit:

• Twilight Zone, AMC #440547 Located in sec. 34 & 35, Township 19N, Range 20W

Hereby releasing and waiving all rights under and by virtue of the Mining and Location laws of the State of Arizona.

Dated this 11 day of December, 2017

Signature(s) of Granter(s):

JESSICA SHUMAN GRE, Inc. Representative

Name & Address of Preparer: JESSICA SHUMAN, an Agent for <u>GRE, Inc</u>. – 331 S. Rio-Grande Street, Suite #201, SLC, UT 84101			
SIGNED	ate of Utah.		
My commission expires on: DECEMBER 24, 2018	INTEREN		
	JAN 08 2018 BY: LM		



2011 DEC 18 P 2: 09

PITOENIX, ARIZONA

BLM AZ S IME OF LICK



Arizona BLM Attn: Cashier One N. Central Ave., Ste. 800 Phoenix, AZ 85004

United States Department of the Interior
Bureau of Land ManagementReceiptDIV OF LANDS, MINRLS & ENERGY
ONE N CENTRAL AVE
PHOENIX, AZ 85004 -4427No:4046399Phone: 602-417-9200Phone: 402417-92004046399Transaction #: 4157769
Date of Transaction: 12/20/2017CUSTOMER:

GRE INC 2091 E MURRAY HOLLADAY RD STE 22E SALT LAKE CITY,UT 84117-5017 US


LINE #	QTY	DESCRIPTION	REMARKS	UNIT PRICE	TOTAL
1	1.00	LOCATABLE MINERALS / MINING CLAIMS- NOT NEW-UNADJUD,ONE AUTH NO. ONLY / MINING CLAIM MONEY RECEIVED CASES: AMC440547/\$10.00	TRF/1	- n/a -	10.00
TOTAL:					\$10.00

	PAYMENT INFORMATION							
1	AMOUNT:	10.00	POSTMARKED:	N/A				
	TYPE:	CHECK	RECEIVED:	12/20/2017				
	CHECK NO:	004376						
		GRE INC 2091 E MURRAY HOLLADAY RD STE 22E SALT LAKE CITY UT 84117-5017 US	5					

REMARKS

This receipt was generated by the automated BLM Collections and Billing System and is a paper representation of a portion of the official electronic record contained therein.





When Recorded Mail To: GRE Inc 2091 E Murray Holladay Road Suite 22E SLC, UT 84117

Quit Claim Deed

Quit Claim Deed Exempt Per ARS 11-1134 A6

THE GRANTOR(S): GRE, Inc., of the City of Salt Lake, County of Salt Lake, State of Utah, 84117

For and in consideration \$1500 (One Thousand Five Hundred Dollars and Zero Cents), do CONVEY and QUIT CLAIM to:

THE GRANTEE(S):

• Darren Scott Lyons of 4229 79th ST NW, in the city Tulalip, county of Snohomish, state of WA 98271,

In the form of Sole Ownership, all interest in the following described Mining Claim Property(s) situated in the County of La Paz, in the State of Arizona, to wit:

• <u>General Patton</u>, AMC #<u>440531</u> Located in sec. <u>2 & 3</u>, Township <u>4N</u>, Range 13<u>W</u> Hereby releasing and waiving all rights under and by virtue of the Mining and Location laws of the State of Arizona.

Dated this <u>27</u> day of <u>July</u>, <u>2017</u>

Signature(s) of Grantor(s):

Name & Address of Preparer: COREY SHUP	MAN, an Agent for <u>GRE, Inc</u> . –
2091 E. Murray Holladay Road #2	22E- SLC, Utah 84117
Signature of Claim owner's agent COREY SHUMAN	CRYSTAL SUTTON Notary Public - State of Utah
BY <u>COREY SHUMAN</u> Printed name of Claim owner's agent	Commission Number: 680693 My Commission Expires Dec. 24, 2018
STATE OF UTAH COUNTY OF SALT LAKE	
On the _27day of <u>JULY</u> , 20 <u>17</u> , COREY SHUMAN did person Undersigned notary public in and for the County of Salt Lake, in s	hally appear before me, the
Who acknowledged to me that he/she signed it freely and voluntar	rily for the purposes therein mentioned?
Notary Public of Salt Lake County/ Utah	
My commission expires on: DECEMBER 24TH, 2018 TERE	# 3924339
AUG 1 4 2017	
BY:	Total Control of Contr



When Recorded Mail To: GRE Inc 2091 E Murray Holladay Road Suite 22E SLC, UT 84117



OFFICIAL RECORDS OF MOHAVE COUNTY KRISTI BLAIR, COUNTY RECORDER



07/11/2017 10:40 AM Fee: \$15.00

PAGE: 1 of 1

Amended Quit Claim Deed

Quit Claim Deed Exempt Per ARS 11-1134 A6

THE GRANTOR(S): GRE, Inc., of the City of Salt Lake, County of Salt Lake, State of Utah, 84117

For and in consideration \$1,000.00 (One thousand Dollars and Zero Cents), do CONVEY and QUIT CLAIM to:

THE GRANTEE(S):

I.E.

<u>Richard D Slack</u> of <u>PO Box 3602</u>, in the city <u>Ramona</u>, county of <u>San Diego</u>, state of <u>CA 92065</u>,

In the form of Sole Ownership, all interest in the following described Mining Claim Property(s) situated in the County of <u>Mohave</u>, in the State of <u>Arizona</u>, to wit:

• Oatman Northwestern, AMC #440542 Located in sec. 17, Township 19N, Range 20W

Hereby releasing and waiving all rights under and by virtue of the Mining and Location laws of the State of Arizona.

Dated this 6th day of April, 2017

Signature(s) of Grantor(s):

CRYSTAL SUTTON GRE, Inc. Representative

Name & Address of Preparer: CRYSTAL SUTTON, an Agent for <u>GRE, Inc</u> . – 2091 E. Murray Holladay Road #22E- SLC, Utah 84117					
SIGNED	DEBBY BE Public - S	ARD tate of I	Jtah		
Printed name of Claim owner's agent	sion Num	her 695	108		
STATE OF UTAH	sion Expire	8 May 16	2021		
COUNTY OF SALT LAKE	and the second second		2021		
On the _6thday of <u>April</u> , 2017, CRYSTAL SUTTON did personally appear before	me, the	7017			
Undersigned notary public in and for the County of Salt Lake in said State of Litah	1773				
Who acknowledged to me that he/she signed it freely and voluntarily for the purposes t	herein m	entione	d?		
. Elleur Deale		1			
Notary Public of Salt Lake County, Utah	2 " 440 - 14 M	-1-1	- i		
My commission expires on: August 9th 2020	$(\geq a$		·		
		1.1	1		
398	-	0			
AUG 1 4 2017		2	x		



7/31/2017

GRE, Inc. 2091 E. Murray Holladay Road Suite #22E SLC, UT 84117

ARIZONA BLM

Re: ONE QUIT CLAIM DEED(s)

U

Dear ARIZONA BLM Cashier,

Please find enclosed ONE QUIT CLAIM DEED (s) for filing. I understand there is a fee for recording each of these documents. I have enclosed a check for the fees. Please apply the appropriate amount owed for filing fees and send a receipt with the recorded documents.

I have also enclosed a postage paid envelope for the document(s) to be returned.

Thank you for your time and efforts.

Sincerely,

GRE Accounting 385-218-2138 accounting@goldrushexpeditions.com www.goldrushexpeditions.com

2091 E Murray Holladay Rd. Ste. 22E, Salt Lake City. UT. 84117



7/31/2017

ن: ببا

02

GRE, Inc. 2091 E. Murray Holladay Road Suite #22E SLC, UT 84117

ARIZONA BLM

Re: ONE AMENDED QUIT CLAIM DEED(s)

Dear ARIZONA BLM Cashier,

Please find enclosed ONE AMENDED QUIT CLAIM DEED (s) for filing. I understand there is a fee for recording each of these documents. I have enclosed a check for the fees. Please apply the appropriate amount owed for filing fees and send a receipt with the recorded documents.

I have also enclosed a postage paid envelope for the document(s) to be returned.

Thank you for your time and efforts.

Sincerely,

GRE Accounting 385-218-2138 accounting@goldrushexpeditions.com www.goldrushexpeditions.com

2091 E Murray Holladay Rd. Ste. 22E, Salt Lake City. UT, 84117



Salt_Lake_UT_B41

.

C H- SAY LINZ

3:02

Arizona BLM Attn: Cashier One N. Central Ave., Ste. 800 Phoenix, AZ 85004

United States Department of the Interior Bureau of Land Management DIV OF LANDS, MINRLS & ENERGY ONE N CENTRAL AVE PHOENIX, AZ 85004 -4427

Phone: 602-417-9200

Receipt

No:

3924339

Transaction #: 4033860 **Date of Transaction:** 08/07/2017

CUSTOMER:

GRE INC 2091 E MURRAY HOLLADAY RD STE 22E SALT LAKE CITY,UT 84117-5017 US

LINE #	QTY	DESCRIPTION	REMARKS	UNIT PRICE	TOTAL
1	1.00	LOCATABLE MINERALS / MINING CLAIMS- NOT NEW-UNADJUD,ONE AUTH NO. ONLY / MINING CLAIM MONEY RECEIVED CASES: AMC440531/\$30.00	AMEND/1 TRF/2	- n/a -	30.00
			ΤΟΤΑ	AL:	\$30.00

		PAYMENT INFORMATION		
1	AMOUNT:	10.00	POSTMARKED:	08/01/2017
	TYPE:	CHECK	RECEIVED:	08/04/2017
	CHECK NO:	003745		
	NAME:	GRE INC 2091 E MURRAY HOLLADAY RD STE 22E SALT LAKE CITY UT 84117-5017 US		
2	AMOUNT:	10.00	POSTMARKED:	08/01/2017
	TYPE:	CHECK	RECEIVED:	08/04/2017
	CHECK NO:	004139		
	NAME:	GRE INC 2091 E MURRAY HOLLADAY RD STE 22E SALT LAKE CITY UT 84117-5017 US		
3	AMOUNT:	10.00	POSTMARKED:	08/01/2017
	TYPE:	CHECK	RECEIVED:	08/04/2017
	CHECK NO:			
	NAME:	GRE INC		

Receipt

2091 E MURRAY HOLLADAY RD STE 22E SALT LAKE CITY UT 84117-5017 US

REMARKS

This receipt was generated by the automated BLM Collections and Billing System and is a paper representation of a portion of the official electronic record contained therein.

Amc440526



When Recorded Mail To: GRE Inc 2091 E Murray Holladay Road Suite 22E SLC, UT 84117

Quit Claim Deed

Quit Claim Deed Exempt Per ARS 11-1134 A6

THE GRANTOR(S): GRE, Inc., of the City of Salt Lake, County of Salt Lake, State of Utah, 84117

For and in consideration \$4,000 (FOUR THOUSAND Dollars and Zero Cents), do CONVEY and QUIT CLAIM to:

THE GRANTEE(S):

<u>KYLE D HUMBER</u> of <u>223 N 2ND E</u>, in the city <u>PRESTON</u>, county of <u>FRANKLIN</u>, state of <u>ID 83263</u>,

In the form of Sole Ownership, all interest in the following described Mining Claim Property(s) situated in the County of <u>COCHISE</u>, in the State of <u>Arizona</u>, to wit:

• DRAGOON, AMC #440530 Located in sec. 2 & 3, Township 18S, Range 23E

Hereby releasing and waiving all rights under and by virtue of the Mining and Location laws of the State of Arizona.

Dated this 11 day of JULY, 2017

Signature(s) of Grantor(s):

JESSICA SHUMAN GRE, Inc. Representative

Name & Address of Preparer: JESSICA S	SHUMAN, an Agent for <u>GRE, Inc</u> . –	
2091 E. Murray Holladay Roa	ad #22E- SLC, Utah 84117	81. ¹
SIGNED	e, in said State of Utah,	d 81 Tir unz
My commission expires on. DECEMBER 241H, 2018		5
#3895634	AUG 0 2 2017 BY: UM	fi A



7/13/2017

දා ප

1 З

GRE, Inc. 2091 E. Murray Holladay Road Suite #22E SLC, UT 84117

ARIZONA BLM

Re: ONE QUIT CLAIM DEED(s)

Dear ARIZONA BLM Cashier,

Please find enclosed ONE QUIT CLAIM DEED (s) for filing. I understand there is a fee for recording each of these documents. I have enclosed a check for the fees. Please apply the appropriate amount owed for filing fees and send a receipt with the recorded documents.

I have also enclosed a postage paid envelope for the document(s) to be returned.

Thank you for your time and efforts.

Sincerely,

GRE Accounting 385-218-2138 accounting@goldrushexpeditions.com www.goldrushexpeditions.com

2091 E Murray Holladay Rd. Ste. 22E, Salt Lake City. UT, 84117





Arizona BLM Artzona burr Attn: Cashier One N. Central Ave., Ste. 800 Phoenix, AZ 85004

1011 JUL 18 P 2: 43 PHOENIX, ARIZONA "BEDEINED - FICE

BL



, ' , '

ŕ

United States Department of the Interior Bureau of Land Management DIV OF LANDS, MINRLS & ENERGY ONE N CENTRAL AVE PHOENIX, AZ 85004 -4427 Phone: 602-417-9200

Receipt

No:

3895634

Transaction #: 4004914 Date of Transaction: 07/19/2017

CUSTOMER:

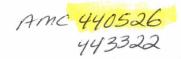
GRE INC 2091 E MURRAY HOLLADAY RD STE 22E SALT LAKE CITY,UT 84117-5017 US

LINE #	QTY	DESCRIPTION	REMARKS	UNIT PRICE	TOTAL
1	1.00	LOCATABLE MINERALS / MINING CLAIMS- NOT NEW-UNADJUD,ONE AUTH NO. ONLY / MINING CLAIM MONEY RECEIVED CASES: AMC440530/\$10.00	TRF/1	- n/a -	10.00
	TOTAL: \$10				

	PAYMENT INFORMATION							
1	AMOUNT:	10.00	POSTMARKED:	07/14/2017				
	TYPE:	CHECK	RECEIVED:	07/18/2017				
	CHECK NO:	004113						
		GRE INC 2091 E MURRAY HOLLADAY RD STE 22E SALT LAKE CITY UT 84117-5017 US						

REMARKS

This receipt was generated by the automated BLM Collections and Billing System and is a paper representation of a portion of the official electronic record contained therein.



2



When Recorded Mail To: GRE Inc 2091 E Murray Holladay Road Suite 22E SLC, UT 84117

Quit Claim Deed

Quit Claim Deed Exempt Per ARS 11-1134 A6

THE GRANTOR(S): GRE, Inc., of the City of Salt Lake, County of Salt Lake, State of Utah, 84117

For and in consideration \$1000 (One Thousand Dollars and Zero Cents), do CONVEY and QUIT CLAIM to:

THE GRANTEE(S):

<u>Robert Benson</u> of <u>4010 S Highland Drive Suit C</u>, in the city <u>SALT LAKE CITY</u>, county of <u>SALT LAKE</u>, state of <u>UT 84124</u>,

In the form of Sole Ownership, all interest in the following described Mining Claim Property(s) situated in the County of <u>Mohave</u>, in the State of <u>Arizona</u>, to wit:

• JIM KANE, AMC #443328 Located in sec. 8, Township 22N, Range 17W


Hereby releasing and waiving all rights under and by virtue of the Mining and Location laws of the State of Arizona.

Dated this 30 day of June, 2017 Signature(s) of Grantor(s): JESSICA SHUMAN GRE, Inc. Representative

Name & Address of Preparer: JESSICA SHUMAN, an Agent for <u>GRE, Inc</u>. – 2091 E. Murray Holladay Road #22E- SLC, Utah 84117

Signature of Clarim owner's agent JESSICA SHUMAN

BY <u>JESSICA SHUMAN</u> Printed name of Claim owner's agent STATE OF UTAH



- 3886/34

COUNTY OF SALT LAKE On the _30___day of <u>JUNE</u>, 20<u>17</u>, JESSICA SHUMAN did personally appear before me, the Undersigned notary public in and for the County of Salt Lake, in said State of Utah, Who acknowledged to me that he/she signed it freely and voluntarily for the purposes therein mentioned?

Notary Public of Salt Lake County, Utah

My commission expires on: DECEMBER 24TH, 2018



When Recorded Mail To: GRE Inc 2091 E Murray Holladay Road Suite 22E SLC, UT 84117

Quit Claim Deed

Quit Claim Deed Exempt Per ARS 11-1134 A6

THE GRANTOR(S): GRE, Inc., of the City of Salt Lake, County of Salt Lake, State of Utah, 84117

For and in consideration \$ <u>15,000.00</u>	Fifteen Thousand Dollars and Zero Cents)	, do CONVEY and QUIT CLAIM to:
--	--	--------------------------------

THE GRANTEE(S):

<u>Andrew Ross Topliff</u> of <u>10380 Boundary Creek Terrace</u>, in the city <u>Maple Grove</u>, county of <u>Hennepin</u>, state of <u>Minnesota 55369</u>,

13

 \odot

ט

 \mathbf{u}

ELE NE

HULLIN MILLOWA

In the form of Sole Ownership, all interest in the following described Mining Claim Property(s) situated in the County of <u>Mohave</u>, in the State of <u>Arizona</u>, to wit:

• IXL, AMC #440535 Located in sec. 33 & 34, Township 23N, Range 17W and sec. 3, Township 22N, Range 17W

Hereby releasing and waiving all rights under and by virtue of the Mining and Location laws of the State of Arizona.

Dated this <u>30</u> day of <u>June</u>, <u>2017</u> Signature(s) of Grantor(s): JESSICA SHUMAN GRE, Inc. Representative

Name & Address of Preparer: JESSICA SHUMAN, an Agent for <u>GRE, Inc</u> . – 2091 E. Murray Holladay Road #22E- SLC, Utah 84117
SIGNED
My commission expires on: DECEMBER 24TH, 2018



7/6/2017

 \circ

ີ ປ ເມ

GRE, Inc. 2091 E. Murray Holladay Road Suite #22E SLC, UT 84117

ARIZONA BLM

Re: TWO QUIT CLAIM DEED(s)

N. Huri

Dear ARIZONA BLM Cashier,

Please find enclosed TWO QUIT CLAIM DEED (s) for filing. I understand there is a fee for recording each of these documents. I have enclosed a check for the fees. Please apply the appropriate amount owed for filing fees and send a receipt with the recorded documents.

I have also enclosed a postage paid envelope for the document(s) to be returned.

Thank you for your time and efforts.

Sincerely,

GRE Accounting 385-218-2138 accounting@goldrushexpeditions.com www.goldrushexpeditions.com

2091 E Murray Holladay Rd. Ste. 22E, Salt Lake City. UT, 84117



Arizona BLM Attn: Cashier One N. Central Ave., Ste. 800 Phoenix, AZ 85004 Thank

S1.191 US POSTAGE FIRST-CLASS 02500031348 FROM B4117

TLN AZ:

111 JUL 10 P 3: 16

PHOEK ARIZONA



.

United States Department of the Interior
Bureau of Land ManagementReceiptDIV OF LANDS, MINRLS & ENERGY
ONE N CENTRAL AVE
PHOENIX, AZ 85004 -4427No:3886134Phone: 602-417-9200Same and the second sec

GRE INC 2091 E MURRAY HOLLADAY RD STE 22E SALT LAKE CITY,UT 84117-5017 US

LINE #	QTY	DESCRIPTION	REMARKS	UNIT PRICE	TOTAL
1	1.00	LOCATABLE MINERALS / MINING CLAIMS- NOT NEW-UNADJUD,ONE AUTH NO. ONLY / MINING CLAIM MONEY RECEIVED CASES: AMC443328/\$20.00	TRF/2	- n/a -	20.00
TOTAL: \$					\$20.00

PAYMENT INFORMATION				
1	AMOUNT:	20.00	POSTMARKED:	N/A
	TYPE:	CHECK	RECEIVED:	07/10/2017
	CHECK NO:	: 004097		
	NAME: GRE INC 2091 E MURRAY HOLLADAY RD STE 22E SALT LAKE CITY UT 84117-5017 US			

REMARKS

This receipt was generated by the automated BLM Collections and Billing System and is a paper representation of a portion of the official electronic record contained therein.

.

Amc 440526

JUN

0

U

يب ∼



When Recorded Mail To: GRE Inc 2091 E Murray Holladay Road Suite 22E SLC, UT 84117

Quit Claim Deed

Quit Claim Deed Exempt Per ARS 11-1134 A6

THE GRANTOR(S): GRE, Inc., of the City of Salt Lake, County of Salt Lake, State of Utah, 84117

For and in consideration \$2000.00 (Two thousand Dollars and Zero Cents), do CONVEY and QUIT CLAIM to:

THE GRANTEE(S):

 Joanne V. Schoonmaker, Travis Juneau, Jesse Schoonmaker Jr, Christa Schoonmaker, Liam Schoonmaker of <u>127 Ellenburg Center Road</u>, in the city <u>Ellenburg Center</u>, county of <u>Clinton</u>, state of <u>New York 12934</u>,

In the form of Sole Ownership, all interest in the following described Mining Claim Property(s) situated in the County of <u>Mohave</u>, in the State of <u>Arizona</u>, to wit:

• Big Spar, AMC #440526 Located in sec. 4, Township 26N, Range 21W

Hereby releasing and waiving all rights under and by virtue of the Mining and Location laws of the State of Arizona.

Dated this 9 day of June, 2017

.Signature(s) of Grantor(s):

CRYSTAL SUTTON GRE, Inc. Representative

Name & Address of Preparer: CRYSTAL SUTTON, an Agent for GRE, Inc. -2091 E. Murray Holladay Road #22E- SLC, Utah 84117 SIGNED Signature of Claim owner's agent CRYSTAL SUTTON DEBBY BEARD Notary Public - State of Utah BY CRYSTAL SUTTON Commission Number: 695198 Printed name of Claim owner's agent My Commission Expires May 16, 2021 STATE OF UTAH COUNTY OF SALT LAKE On the __9_day of June, 2017, CRYSTAL SUTTON did personally appear before me, the Undersigned notary public in and for the County of Salt Lake, in said State of Utah, Who acknowledged to me that he/she signed it freely and voluntarily for the purposes therein mentioned? Notary Public of Salt Lake County, Utah My commission expires on: May 16th, 2021

386663



6/13/2017

GRE, Inc. 2091 E. Murray Holladay Road Suite #22E SLC, UT 84117

ARIZONA BLM

Re: ONE QUIT CLAIM DEED(s)

Dear ARIZONA BLM Cashier,

Please find enclosed ONE QUIT CLAIM DEED (s) for filing. I understand there is a fee for recording each of these documents. I have enclosed a check for the fees. Please apply the appropriate amount owed for filing fees and send a receipt with the recorded documents.

I have also enclosed a postage paid envelope for the document(s) to be returned.

Thank you for your time and efforts.

Sincerely,

GRE Accounting 385-218-2138 accounting@goldrushexpeditions.com www.goldrushexpeditions.com

N. <u>م</u> υ 1~ بب 24

2091 E Murray Holladay Rd. Ste. 22E, Salt Lake City. UT, 84117

Վ։Վենգինսիս աղքին հայություններ



Arizona BLM Attn: Cashier One N. Central Ave., Ste. 800 Phoenix, AZ 85004

AMUZIMA (XIMEON ;

2011 JUN 19 P3: 23

вги у веселясь

Thank you

United States Department of the Interior
Bureau of Land ManagementReceiptDIV OF LANDS, MINRLS & ENERGY
ONE N CENTRAL AVE
PHOENIX, AZ 85004 -4427No:3866637Phone: 602-417-9200Second StatesSecond StatesTransaction #: 3975585
Date of Transaction: 06/20/2017CUSTOMER:Second States

_____00310


GRE INC 2091 E MURRAY HOLLADAY RD STE 22E SALT LAKE CITY,UT 84117-5017 US

LINE #	QTY	DESCRIPTION	REMARKS	UNIT PRICE	TOTAL
1	1.00	LOCATABLE MINERALS / MINING CLAIMS- NOT NEW-UNADJUD,ONE AUTH NO. ONLY / MINING CLAIM MONEY RECEIVED CASES: AMC440526/\$50.00	TRF/5	- n/a -	50.00
·	TOTAL:				

PAYMENT INFORMATION							
1	AMOUNT:	50.00 POSTMARKED: N/A					
	TYPE:	CHECK	RECEIVED:	06/19/2017			
	CHECK NO:	004091					
NAME: GRE INC 2091 E MURRAY HOLLADAY RD STE 22E SALT LAKE CITY UT 84117-5017 US							

REMARKS

This receipt was generated by the automated BLM Collections and Billing System and is a paper representation of a portion of the official electronic record contained therein.



2

с С

0 5 2017



When Recorded Mail To: GRE Inc 2091 E Murray Holladay Road Suite 22E SLC, UT 84117

Quit Claim Deed

Quit Claim Deed Exempt Per ARS 11-1134 A6

THE GRANTOR(S): GRE, Inc., of the City of Salt Lake, County of Salt Lake, State of Utah, 84117

For and in consideration \$2,075.00 (Two Thousand Seventy-Five Hundred Dollars and Zero Cents), do CONVEY and QUIT CLAIM to:

THE GRANTEE(S):

Byron Gibbons of P.O. Box 207, in the city Alturas, county of Alturas, state of California 96101,

In the form of Sole Ownership, all interest in the following described Mining Claim Property(s) situated in the County of LaPaz, in the State of Arizona, to wit:

• Cupa de Oro, AMC #440529 Located in sec. 27, Township 5N, Range 14W

Hereby releasing and waiving all rights under and by virtue of the Mining and Location laws of the State of Arizona.

Dated this _4th __ day of May, 2017

Signature(s) of Grantor(s):

CRYSTAL SUTTON GRE, Inc. Representative

Name & Address of Preparer: CRYSTAL SUTTON, an Agent for GRE, Inc. -2091 E. Murray Holladay Road #22E- SLC, Utah 84117 SIGNED TADI PAYGE MILLER Signature of Claim owner's agent CRYSTAL SUTTON Motary Public - State of Utah CRYSTAL SUTTON BY Commission Number: 690534 Printed name of Claim owner's agent My Commission Expires Aug. 9, 2020 STATE OF UTAH COUNTY OF SALT LAKE On the 4th day of May, 2017, CRYSTAL SUTTON did personally appear before me, the Undersigned notary public in and for the County of Salt Lake, in said State of Utah, Who acknowledged to me that he/she signed it freely and voluntarily for the purposes therein mentioned? Notary Public of Salt Lake County, Utah My commission expires on: AUGUST 9TH, 2020



5/16/2017

2011 NAY 22 P

JSHARIZO

GRE, Inc. 2091 E. Murray Holladay Road Suite #22E SLC, UT 84117

ARIZONA BLM

Re: ONE QUIT CLAIM DEED(s)

Dear ARIZONA BLM Cashier,

Please find enclosed ONE QUIT CLAIM DEED (s) for filing. I understand there is a fee for recording each of these documents. I have enclosed a check for the fees. Please apply the appropriate amount owed for filing fees and send a receipt with the recorded documents.

I have also enclosed a postage paid envelope for the document(s) to be returned.

Thank you for your time and efforts.

Sincerely,

GRE Accounting 385-218-2138 accounting@goldrushexpeditions.com www.goldrushexpeditions.com

2091 E Murray Holladay Rd. Ste. 22E, Salt Lake City. UT, 84117



Arizona BLM Attn: Cashier One N. Central Ave., Ste. 800 Phoenix, AZ 85004

Thank you

THE FEIDE 2011 MAY 22 P 2:57 PROCEDURA ANNALONA e

3

United States Department of the Interior Bureau of Land Management DIV OF LANDS, MINRLS & ENERGY ONE N CENTRAL AVE PHOENIX, AZ 85004 -4427 Phone: 602-417-9200

No:

3842623

Receipt

1 110110. 002-417-9200					
Transaction #: 3951116					
Date of Transaction: 05/22/2017					
CUSTOMER:					
GRE INC 2091 E MURRAY HOLLADAY RD STE 22E SALT LAKE CITY,UT 84117-5017 US					

LINE #	QTY	DESCRIPTION	REMARKS	UNIT PRICE	TOTAL	
1	1.00	LOCATABLE MINERALS / MINING CLAIMS- NOT NEW-UNADJUD,ONE AUTH NO. ONLY / MINING CLAIM MONEY RECEIVED CASES: AMC440529/\$10.00	TRF/1	- n/a -	10.00	
	TOTAL: \$1					

PAYMENT INFORMATION							
1	AMOUNT:	10.00	POSTMARKED:	N/A			
	TYPE:	CHECK	RECEIVED:	05/22/2017			
	CHECK NO: 004060						
	NAME:	GRE INC					
		2091 E MURRAY HOLLADAY RD					
	STE 22E						
		SALT LAKE CITY UT 84117-5017 US	•				

REMARKS

This receipt was generated by the automated BLM Collections and Billing System and is a paper representation of a portion of the official electronic record contained therein.

AMC440526

10



When Recorded Mail To: **GRE** Inc 2091 E Murray Holladay Road Suite 22E SLC. UT 84117

Quit Claim Deed

Quit Claim Deed Exempt Per ARS 11-1134 A6

THE GRANTOR(S): GRE, Inc., of the City of Salt Lake, County of Salt Lake, State of Utah, 84117

For and in consideration \$1,000.00 (One thousand Dollars and Zero Cents), do CONVEY and QUIT CLAIM to:

THE GRANTEE(S):

Richard D Slack of PO Box 3062, in the city Ramona, county of San Diego, state of CA 92065,

In the form of Sole Ownership, all interest in the following described Mining Claim Property(s) situated in the County of Mohave, in the State of Arizona, to wit:

Oatman Northwestern, AMC #440542 Located in sec. 17, Township 19N, Range 20W

Hereby releasing and waiving all rights under and by virtue of the Mining and Location laws of the State of Arizona.

Dated this 6th day of April, 2017

Signature(s) of Grantor(s):

CRYSTAL SUTTON GRE, Inc. Representative

Name & Address of Preparer: CRYSTAL SUTTON, an Agent for GRE, Inc. -2091 E. Murray Holladay Road #22E- SLC, Utah 84117

SIGNED

Signature of Claim owner's agent CRYSTAL SUTTON

BY CRYSTAL SUTTON

Printed name of Claim owner's agent STATE OF UTAH

COUNTY OF SALT LAKE

JADI PAYGE MILLER Notary Public - State of Utah Commission Number: 090534 My Commission Expires Aug. 9, 2020

APR 26 2017

On the 6th day of <u>April</u>, 2017, CRYSTAL SUTTON did personally appear before me, the Undersigned notary public in and for the County of Salt Lake, in said State of Utah, Who acknowledged to me that he/she signed it freely and voluntarily for the purposes therein mentioned?

Notary Public of Salt Lake County, Utah

My commission expires on: August 9th 2020

Receipt

4.

United States Department of the Interior Bureau of Land Management DIV OF LANDS, MINRLS & ENERGY ONE N CENTRAL AVE PHOENIX, AZ 85004 -4427

Phone: 602-417-9200

Transaction #: 3920030 **Date of Transaction:** 04/18/2017

CUSTOMER:

GRE INC 2091 E MURRAY HOLLADAY RD STE 22E SALT LAKE CITY,UT 84117-5017 US

LINE #	QTY	DESCRIPTION	REMARKS	UNIT PRICE	TOTAL
1	3.00	LOCATABLE MINERALS / MINING CLAIMS- NEW,UNADJUD, ONE OR MORE AUTH NOS / NEW MINING CLAIM PROCESSING FEE CASES: AMC443510/\$20.00, AMC443511/\$20.00, AMC443512/\$20.00		- n/a -	60.00
2	3.00	LOCATABLE MINERALS / MINING CLAIMS- NEW,UNADJUD, ONE OR MORE AUTH NOS / NEW MINING CLAIMS LOCATION FEE CASES: AMC443510/\$37.00, AMC443511/\$37.00, AMC443512/\$37.00		- n/a -	111.00
3	3.00	LOCATABLE MINERALS / MINING CLAIMS- NEW,UNADJUD, ONE OR MORE AUTH NOS / NEW MINING CLAIMS MAINTENANCE FEE CASES: AMC443510/\$155.00, AMC443511/\$155.00, AMC443512/\$155.00		- n/a -	465.00
4	1.00	LOCATABLE MINERALS / MINING CLAIMS- NOT NEW-UNADJUD,ONE AUTH NO. ONLY / MINING CLAIM MONEY RECEIVED CASES: AMC440542/\$10.00	TRF/1	- n/a -	10.00
	3		TOTA	AL:	\$646.00

	PAYMENT INFORMATION						
1	AMOUNT:	646.00	POSTMARKED:	04/14/2017			
	TYPE:	CHECK	RECEIVED:	04/17/2017			
	CHECK NO:	004028					
		GRE INC 2091 E MURRAY HOLLADAY RD					

Receipt

No:

3812192

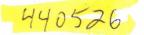
https://ilmocop0ap933.blm.doi.net/cgibin/cbsp/zorder

STE 22E SALT LAKE CITY UT 84117-5017 US

REMARKS

This receipt was generated by the automated BLM Collections and Billing System and is a paper representation of a portion of the official electronic record contained therein.

- :





When Recorded Mail To: GRE Inc 2091 E Murray Holladay Road Suite 22E SLC, UT 84117



OFFICIAL RECORDS OF MOHAVE COUNTY KRISTI BLAIR, COUNTY RECORDER

04/18/2017 09:44 AM Fee: \$15.00

 \prec

PAGE: 1 of 1

Quit Claim Deed

Quit Claim Deed Exempt Per ARS 11-1134 A6

THE GRANTOR(S): GRE, Inc., of the City of Salt Lake, County of Salt Lake, State of Utah, 84117

For and in consideration \$1,000.00 (One thousand Dollars and Zero Cents), do CONVEY and QUIT CLAIM to:

THE GRANTEE(S):

Richard D Slack of PO Box 3062, in the city Ramona, county of San Diego, state of CA 92065,

 $\rightarrow 3602 \leftarrow$

In the form of Sole Ownership, all interest in the following described Mining Claim Property(s) situated in the County of Mohave, in the State of <u>Arizona</u>, to wit:

 \leftarrow

Oatman Northwestern, AMC #440542 Located in sec. 17, Township 19N, Range 20W

Hereby releasing and waiving all rights under and by virtue of the Mining and Location laws of the State of Arizona.

Dated this _6th_ day of April, 2017

Signature(s) of Grantor(s):

CRYSTAL SUTTON GRE, Inc. Representative

Name & Address of Preparer: CRYSTAL SUTTON, an Agent for <u>GRE, Inc</u> . – 2091 F. Murray Holladay Road #22E- SLC, Utah 84117					
SIGNED Signature of Claim owner's agent CRYSTAL SUTTON BY CRYSTAL SUTTON Printed name of Claim owner's agent STATE OF UTAH COUNTY OF SALT LAKE On the _6thday of <u>April</u> , 20 <u>17</u> , CRYSTAL SUTTON di Undersigned notary public in and for the County of Salt La Who aeknowledged to me that he/she signed it freely and v					
Notary Public of Salt Lake County. Utah					
My commission expires on: August 9th 2020					
MAIL TO RD SLACK P.O., BOX 3602 RAMONA.CA. 92065	THANKS R.D.				

R.D. SLACK P.O. BOX 3602 RAMONIA. CA 92045

SAN DIEGO CA 920



27 JUN 2017 PM 2 L

PhOENIX BLM I NORTH CENTRAL ALE PHOENIX AZ 85004

8504-442700

BLM AZ STATE OFFICE 2011 JUN 30 P 3: 04 PHOEMIX, ARIZONA



When Recorded Mail To: GRE Inc 2091 E Murray Holladay Road Suite 22E SLC, UT 84117

Quit Claim Deed

Quit Claim Deed Exempt Per ARS 11-1134 A6

THE GRANTOR(S): GRE, Inc., of the City of Salt Lake, County of Salt Lake, State of Utah, 84117

For and in consideration \$1,750.00 (One thousand seven hundred fifty Dollars and Zero Cents), do CONVEY and QUIT CLAIM to:

AM440526

0

17

4

THE GRANTEE(S):

Kevin Marcel Doss of <u>4199 FM 2727</u>, in the city <u>Kaufman</u>, county of <u>Kaufman</u>, state of <u>Texas 75142</u>,

In the form of Sole Ownership, all interest in the following described Mining Claim Property(s) situated in the County of <u>La Paz</u>, in the State of <u>Arizona</u>, to wit:

<u>Cobrita Verde Extension</u>, AMC #<u>440528</u> Located in sec. <u>1 & 2</u>, Township <u>6N</u>, Range 14W

Hereby releasing and waiving all rights under and by virtue of the Mining and Location laws of the State of Arizona.

Dated this 23rd day of March, 2017

Signature(s) of Grantor(s):

CRYSTAL SUTTON GRE, Inc. Representative

Name & Address of Preparer: CRYSTAL SUTTON, an Agent for GRE, Inc. -2091 E. Murray Holladay Road #22E- SLC, Utah 84117 SIGNED MADI PAYGE MILLER Signature of Claim owner's agent CRASTAL SUTFON Notary Public - State of Utah BY CRYSTAL SUTTON Commission Number: 690534 Printed name of Claim owner's agent My Commission Expires Aug. 9, 2020 STATE OF UTAH COUNTY OF SALT LAKE On the 23rd day of March, 2017, CRYSTAL SUTTON did personally appear before me, the Undersigned notary public in and for the County of Salt Lake, in said State of Utah, Who acknowledged to me that he/she signed it freely and voluntarily for the purposes therein mentioned? Notary Public of Salt Lake County, Utah My commission expires on: August 9th 2020 ENTERED INTO COMPUTER r 4/18/17

380 5355



4/4/2017

d ol udy LIN

ų

GRE, Inc. 2091 E. Murray Holladay Road Suite #22E SLC, UT 84117

ARIZONA BLM

Re: ONE QUIT CLAIM DEED(s)

Dear ARIZONA BLM Cashier,

Please find enclosed ONE QUIT CLAIM DEED (s) for filing. I understand there is a fee for recording each of these documents. I have enclosed a check for the fees. Please apply the appropriate amount owed for filing fees and send a receipt with the recorded documents.

I have also enclosed a postage paid envelope for the document(s) to be returned.

Thank you for your time and efforts.

Sincerely,

GRE Accounting 385-218-2138 accounting@goldrushexpeditions.com www.goldrushexpeditions.com

2091 E Murray Holladay Rd. Ste. 22E, Salt Lake City. UT, 84117





EIVED SATE SET LOE 5.20 K. ARIZONA ۵. 0 6-1

Arizona BLM Attn: Cashier One N. Central Ave., Ste. 800 Phoenix, AZ 85004

440526

United States Department of the Interior Bureau of Land Management DIV OF LANDS, MINRLS & ENERGY ONE N CENTRAL AVE

PHOENIX, AZ 85004 -4427 Phone: 602-417-9200 No:

3814681

Receipt

Transaction #: 3922551 Date of Transaction: 04/20/2017

CUSTOMER:

GRE INC 2091 E MURRAY HOLLADAY RD STE 22E SALT LAKE CITY,UT 84117-5017 US

LINE #	QTY	DESCRIPTION	REMARKS	UNIT PRICE	TOTAL	
1	1.00	LOCATABLE MINERALS / MINING CLAIMS- NOT NEW-UNADJUD,ONE AUTH NO. ONLY / MINING CLAIM MONEY RECEIVED CASES: AMC440528/\$10.00	TRF/1	- n/a -	10.00	
	TOTAL: \$10.00					

PAYMENT INFORMATION							
1	AMOUNT:	10.00	POSTMARKED:	N/A			
	TYPE:	CHECK	RECEIVED:	04/20/2017			
	CHECK NO: 004014						
	NAME:	GRE INC		5			
	2091 E MURRAY HOLLADAY RD						
	STE 22E						
		SALT LAKE CITY UT 84117-5017 US					

REMARKS

NEW RECEIPT WAS CREATED FOR #3805355 BECAUSE A DEBIT VOUCHER WAS ISSUED

This receipt was generated by the automated BLM Collections and Billing System and is a paper representation of a portion of the official electronic record contained therein.

4/20/2017

United States Department of the Interior Bureau of Land Management DIV OF LANDS, MINRLS & ENERGY ONE N CENTRAL AVE PHOENIX, AZ 85004 -4427 Phone: 602-417-9200

No:

3805355

Receipt

Transaction #: 3913028 **Date of Transaction:** 04/11/2017

CUSTOMER:

GRE INC 2091 E MURRAY HOLLADAY RD STE 22E SALT LAKE CITY,UT 84117-5017 US

LINE #	QTY	DESCRIPTION	REMARKS	UNIT PRICE	TOTAL
1	1.00	LOCATABLE MINERALS / MINING CLAIMS- NOT NEW-UNADJUD,ONE AUTH NO. ONLY / MINING CLAIM MONEY RECEIVED CASES: AMC440528/\$10.00	TRF/1	- n/a -	10.00
TOTAL: \$					\$10.00

		PAYMENT INFORMATION		
1	AMOUNT:		POSTMARKED:	N/A
	TYPE:	CHECK (REFUND OR DEBIT VOUCHER)	RECEIVED:	04/10/2017
	CHECK NO:	004014		
		GRE INC 2091 E MURRAY HOLLADAY RD STE 22E SALT LAKE CITY UT 84117-5017 US		
2	AMOUNT:	10.00	POSTMARKED:	04/05/2017
	TYPE:	CHECK	RECEIVED:	04/10/2017
	CHECK NO:	004014		
		GRE INC 2091 E MURRAY HOLLADAY RD STE 22E SALT LAKE CITY UT 84117-5017 US		

REMARKS



3/16/2017

MAR 20 I

0

mc 440244

440526

GRE, Inc. 2091 E. Murray Holladay Road Suite #22E SLC, UT 84117

ARIZONA BLM

Re: TWO QUIT CLAIM DEED(s)

Dear ARIZONA BLM Cashier,

Please find enclosed TWO QUIT CLAIM DEED (s) for filing. I understand there is a fee for recording each of these documents. I have enclosed a check for the fees. Please apply the appropriate amount owed for filing fees and send a receipt with the recorded documents.

I have also enclosed a postage paid envelope for the document(s) to be returned.

Thank you for your time and efforts.

Sincerely,

GRE Accounting 385-218-2138 accounting@goldrushexpeditions.com www.goldrushexpeditions.com

2091 E Murray Holladay Rd. Ste. 22E, Salt Lake City. UT, 84117

AMC 440526 440244



When Recorded Mail To: GRE Inc 2091 E Murray Holladay Road Suite 22E SLC, UT 84117

Quit Claim Deed

Quit Claim Deed Exempt Per ARS 11-1134 A6

THE GRANTOR(S): GRE, Inc., of the City of Salt Lake, County of Salt Lake, State of Utah, 84117

For and in consideration \$1,775.00 (One thousand seven hundred seventy five Dollars and Zero Cents), do CONVEY and QUIT CLAIM to:

THE GRANTEE(S):

Nolan Cheshire of PO Box 1855, in the city Terrell, county of Kaufman, state of Texas 75160,

In the form of Sole Ownership, all interest in the following described Mining Claim Property(s) situated in the County of <u>Mohave</u>, in the State of <u>Arizona</u>, to wit:

• Oatman Belle, AMC #440244 Located in sec. 7, Township 19N, Range 20W

Hereby releasing and waiving all rights under and by virtue of the Mining and Location laws of the State of Arizona.

Dated this <u>2nd</u> day of <u>March</u>, <u>2017</u>

Signature(s) of Grantor(s):

CRYSTAL SUTTON GRE, Inc. Representative

ENTERED INTO CONPUTER 10 3/28/1

Name & Address of Preparer: CRYSTAL SUTTON, an Agent for GRE, Inc. -2091 E. Murray Holladay Road #22E- SLC, Utah 84117 SIGNED Signature of Claim owner's agent CRYSTAL SUTTON MADI PAYGE MILLER Notary Public - State of Utah CRYSTAL SUTTON BY Commission Number: 690534 Printed name of Claim owner's agent My Commission Expires Aug. 9, 2020 STATE OF UTAH COUNTY OF SALT LAKE On the <u>2nd</u> day of <u>March</u>, 2017, CRYSTAL SUTTON did personally appear before me, the Undersigned notary public in and for the County of Salt Lake, in said State of Utah, Who acknowledged to me that he/she signed it freely and voluntarily for the purposes therein mentioned? Notary Public of Salt Lake County, Utah My commission expires on: August 9th 2020

DLM A STATE STETC

DEPARTMENT OF THE INTERIOP JREAU OF LAND MANAGEMEN MINING CLAIMS

Run Date/Time. 06/05/2017 01:00 PN

,

(LIVE) Serial Register Page

Page 1 of 1

01 05-10-1872;017STAT0091;30USC26,28,34 Case Type 384101: LODE CLAIM Claim Name: OATMAN BELLE

Total Acres 20.660

Serial Number AMC440244 Lead File Number AMC440244

Case Disposition: ACTIVE

Commodity :

r.

.

Required Maintenance Fee: \$155.00

CHESHIRE NO	LAN	PO BOX 1855	TERRELL, TX 75160-0033	CLAIMANT
ier Twp Rng	Sec	Quadrant	District/Field Office	County
14 0190N 02	00W 007	SW KINGMA	N FO	MOHAVE
Act Date	Code	Action	Action Remarks	Receipt Number
)9/30/2016	403	LOCATION DATE		
11/18/2016	395	RECORDATION NOTICE RECD	1	3702511
11/18/2016	484	LOCATION YEAR / MAINTENANCE	2017;\$155	3702511
03/21/2017	396	TRF OF INTEREST FILED	GRE INC	3790701
	501	ACCT ADV IN LEAD FILE	AMC440244;	

ENIX, ARIZONA

0

U

يب 0



When Recorded Mail To: GRE Inc 2091 E Murray Holladay Road Suite 22E SLC, UT 84117

Quit Claim Deed

Quit Claim Deed Exempt Per ARS 11-1134 A6

THE GRANTOR(S): GRE, Inc., of the City of Salt Lake, County of Salt Lake, State of Utah, 84117

For and in consideration \$2,200.00 (Two thousand two hundred Dollars and Zero Cents), do CONVEY and QUIT CLAIM to:

THE GRANTEE(S):

David Carl Lee of 7966 N Bank Street, in the city Kingman, county of Mohave, state of Arizona 86409,

In the form of Sole Ownership, all interest in the following described Mining Claim Property(s) situated in the County of <u>Mohave</u>, in the State of <u>Arizona</u>, to wit:

• Old Hickory, AMC #440543 Located in sec. 33, Township 21N, Range 20W

Hereby releasing and waiving all rights under and by virtue of the Mining and Location laws of the State of Arizona.

Dated this <u>2nd</u> day of <u>March</u>, <u>2017</u>

Signature(s) of Grantor(s):

CRYSTAL SUTTON GRE, Inc. Representative

Name & Address of Preparer: CRYSTAL SUTTON, an Agent for <u>GRE, Inc</u> . – 2091 E. Murray Holladay Road #22E- SLC, Utah 84117					
SIGNED Signature of Claim owner's agent CRYSTAL SUTTON BYCRYSTAL SUTTON Printed name of Claim owner's agent STATE OF UTAH COUNTY OF SALT LAKE On the _2nd_day of March, 2017, CRYSTAL SUTTON did person Undersigned notary public in and for the County of Salt Lake, in Who acknowledged to me that he/she signed it freely and voluntation Notary Public of Salt Lake County, Utah My commission expires on: August 9th 2020 March 2020	said State of Utah,				
ENTERED INTO COMPUTER 110 8/2	8717				

DEPARTMENT OF THE INTERIOP _UREAU OF LAND MANAGEMEN MINING CLAIMS

Run Date/Time: 06/05/2017 01:00 PN

.

(LIVE) Serial Register Page

Page 7 of 1

01 05-10-1872;017STAT0091;30USC26,28,34 Case Type 384101: LODE CLAIM Claim Name: OLD HICKORY

Total Acres 20.660

AMC440543 Lead File Number AMC440526

Serial Number

Case Disposition: ACTIVE

Commodity :

.

Required Maintenance Fee: \$155.00

LEE DAVID C.	ARL	7966 N BANK S	ST KINGMAN, AZ	86409-1477 CLAIMANT
Mer Twp Rng	f Sec	Quadrant	District/Field Office	County
14 0210N 02	00W 033	SW	KINGMAN FO	MOHAVE
Act Date	Code	Action	Action Remarks	Receipt Number
10/24/2016	403	LOCATION DATE		
12/14/2016	395	RECORDATION NOTICE R	ECD 1	3723680
12/14/2016	484	LOCATION YEAR / MAIN	TENANCE 2017;\$155	3723680
03/20/2017	396	TRF OF INTEREST FILE	D GRE INC	3790701
12/14/2016	501	ACCT ADV IN LEAD FIL	E AMC440526-AMC440549;	

Line Nr Remarks

NO WARRANTY IS MADE BY BLM FOR USE OF THE DATA FOR PURPOSES NOT INTENDED BY BLM

United States Department of the Interior Bureau of Land Management DIV OF LANDS, MINRLS & ENERGY ONE N CENTRAL AVE

PHOENIX, AZ 85004 -4427 Phone: 602-417-9200 Receipt

No:

3790701

Transaction #: 3898012 Date of Transaction: 03/21/2017

CUSTOMER:

GRE INC 2091 E MURRAY HOLLADAY RD STE 22E SALT LAKE CITY,UT 84117-5017 US

LINE #	QTY	DESCRIPTION	REMARKS	UNIT PRICE	TOTAL
1	1.00	LOCATABLE MINERALS / MINING CLAIMS- NOT NEW-UNADJUD,ONE AUTH NO. ONLY / MINING CLAIM MONEY RECEIVED CASES: AMC440543/\$20.00	QCD - 2	- n/a -	20.00
			ΤΟΤΑ	AL:	\$20.00

	PAYMENT INFORMATION							
1	AMOUNT:	20.00 POSTMARKED: N/A						
	TYPE:	CHECK	RECEIVED:	03/20/2017				
	CHECK NO:	003983						
	NAME:	GRE INC						
	11 1	2091 E MURRAY HOLLADAY RD						
	11 1	STE 22E SALT LAKE CITY UT 84117-5017 US						

REMARKS

This receipt was generated by the automated BLM Collections and Billing System and is a paper representation of a portion of the official electronic record contained therein.



AMC 440526



3/3/2017

2

GRE, Inc. 2091 E. Murray Holladay Road Suite #22E SLC, UT 84117

Arizona BLM

Re: one Quit Claim Deed(s)
Dear Arizona BLM Cashier,
Please find enclosed One Quit Claim Deed (s) for filing. I understand there is a fee for recording each of
these desumants. I have an each of these desumants. these documents. I have enclosed a check for the fees. Please apply the appropriate amount owed for filing fees and send a receipt with the recorded documents.

I have also enclosed a postage paid envelope for the document(s) to be returned.

Thank you for your time and efforts.

Sincerely,

GRE Accounting 385-218-2138 accounting@goldrushexpeditions.com www.goldrushexpeditions.com

2091 E Murray Holladay Rd. Ste. 22E, Salt Lake City. UT, 84117

HMC440526

MAR

1

0-0

N

1.1

HOENIX, ARIZO



When Recorded Mail To: GRE Inc 2091 E Murray Holladay Road Suite 22E SLC, UT 84117

Quit Claim Deed

Quit Claim Deed Exempt Per ARS 11-1134 A6

THE GRANTOR(S): GRE, Inc., of the City of Salt Lake, County of Salt Lake, State of Utah, 84117

For and in consideration \$1,775.00 (One thousand seven hundred seventy five Dollars and Zero Cents), do CONVEY and QUIT CLAIM to:

THE GRANTEE(S):

• Ryan McCandless of 15141 Rt 8, in the city Union City, county of Erie, state of PA 16438,

In the form of Sole Ownership, all interest in the following described Mining Claim Property(s) situated in the County of <u>Yavapai</u>, in the State of <u>Arizona</u>, to wit:

• Brooklyn, AMC #440527 Located in sec. 31, Township 9HN, Range 4E

Hereby releasing and waiving all rights under and by virtue of the Mining and Location laws of the State of Arizona.

Dated this 16th day of February, 2017

Signature(s) of Grantor(s):

CRYSTAL SUTTON GRE, Inc. Representative


Name & Address of Preparer: CRYSTAL SUTTON, an Agent for <u>GRE, Inc</u> . – 2091 F. Murray Hølladay Road #22E- SLC, Utah 84117					
SIGNED Signature of Claim owner's agent CRYSTAL SUTTON	MADI PAYGE MILLER Notary Public - State of Utah				
BY <u>CRYSTAL SUTTON</u> Printed name of Claim owner's agent	Commission Number: 690534				
STATE OF UTAH	My Commission Expires Aug. 9, 2020				
COUNTY OF SALT LAKE					
On the16thday of February, 2017, CRYSTAL SUTTON did p					
Undersigned notary public in and for the County of Salt Lake, in sa					
Who acknowledged to me that he/she signed it freely and voluntaril	y for the purposes therein mentioned?				
Notary Public of Salt Lake County, Utah					
My commission expires on: August 9th 2020					

ENTERED INTO COMPUTER





Arizona BLM Attn: Cashier One N. Central Ave., Ste. 800 Phoenix, AZ 85004



United States Department of the Interior Bureau of Land Management DIV OF LANDS, MINRLS & ENERGY	Receipt		
ONE N CENTRAL AVE PHOENIX, AZ 85004 -4427 Phone: 602-417-9200	No:	3783248	
Transaction #: 3890177 Date of Transaction: 03/10/2017			
CUSTOMER:			_

-...-

GRE INC 2091 E MURRAY HOLLADAY RD STE 22E SALT LAKE CITY,UT 84117-5017 US


LINE #	QTY	DESCRIPTION	REMARKS	UNIT PRICE	TOTAL
1	1.00	LOCATABLE MINERALS / MINING CLAIMS- NOT NEW-UNADJUD,ONE AUTH NO. ONLY / MINING CLAIM MONEY RECEIVED CASES: AMC440527/\$10.00	QCD - 1	- n/a -	10.00
			ΤΟΤΑ	AL:	\$10.00

PAYMENT INFORMATION							
1	AMOUNT:	10.00 POSTMARKED: N/A					
	TYPE:	CHECK	RECEIVED:	03/09/2017			
- 	CHECK NO:	003970					
		GRE INC 2091 E MURRAY HOLLADAY RD STE SALT LAKE CITY UT 84117-5174 US					

REMARKS

This receipt was generated by the automated BLM Collections and Billing System and is a paper representation of a portion of the official electronic record contained therein.





Π

When Recorded Mail To: GRE Inc 2091 E Murray Holladay Road Suite 22E SLC, UT 84117

Quit Claim Deed

Quit Claim Deed Exempt Per ARS 11-1134 A6

THE GRANTOR(S): GRE, Inc., of the City of Salt Lake, County of Salt Lake, State of Utah, 84117

For and in consideration \$1,750.00 (One thousand seven hundred fifty Dollars and Zero Cents), do CONVEY and QUIT CLAIM to:

THE GRANTEE(S):

• Jason Combe of 934 Fifth Street N Box 1868, in the city Beausejour, state of MB, Canada, ROEOCO

In the form of Sole Ownership, all interest in the following described Mining Claim Property(s) situated in the County of La Paz, in the State of Arizona, to wit:

• Hilltop, AMC #440533 Located in sec. 18, Township 3N, Range 13W

Hereby releasing and waiving all rights under and by virtue of the Mining and Location laws of the State of Arizona.

Dated this 2nd day of February, 2017

Signature(s) of Grantor(s):

CRYSTAL SUTTON GRE, Inc. Representative

Name & Address of Preparer: CRYSTAL SUTTON, an Agent for <u>GRE, Inc</u> . – 2091 E. Murray Holladay Road #22E- SLC, Utah 84117					
SIGNED					
COUNTY OF SALT LAKE On the2 nd day of <u>February</u> , 20 <u>17</u> , CRYSTAL SUTTON did personally appear before me, the Undersigned notary public in and for the County of Salt Lake, in said State of Utah, Who acknowledged to me that he/she signed it freely and voluntarily for the purposes therein mentioned? Morary Public of Salt Lake County, Utah					
My commission expires on: August 9th, 2020					

ENTERED INTO COMPUTER 10 3/10/17



When Recorded Mail To: GRE Inc 2091 E Murray Holladay Road Suite 22E SLC, UT 84117

2011 FEB 21 PHDEMIX, ARIZONA

Quit Claim Deed

Quit Claim Deed Exempt Per ARS 11-1134 A6

THE GRANTOR(S): GRE, Inc., of the City of Salt Lake, County of Salt Lake, State of Utah, 84117

For and in consideration \$7,100.00 (Seven thousand one hundred Dollars and Zero Cents), do CONVEY and QUIT CLAIM to:

THE GRANTEE(S):

• Charles Hoctor of PO Box 1475, in the city Placentia, county of Orange, state of California 92871,

In the form of Sole Ownership, all interest in the following described Mining Claim Property(s) situated in the County of <u>Mohave</u>, in the State of <u>Arizona</u>, to wit:

• Liberty, AMC #440537 Located in sec. 33, Township 27N, Range 21W

Hereby releasing and waiving all rights under and by virtue of the Mining and Location laws of the State of Arizona.

Dated this <u>9th</u> day of <u>February</u>, <u>2017</u>

Signature(s) of Grantor(s):

CRYSTAL SUTTON GRE, Inc. Representative

Name & Address of Preparer: CRYSTAL SUTTON, an Agent for <u>GRE, Inc</u>. – 2091 E. Murray Holladay Road #22E- SLC, Utah 84117 SIGNED Signature of Claim owner's agent CRYSTAL SUTTON BY <u>CRYSTAL SUTTON</u> Printed name of Claim owner's agent STATE OF UTAH COUNTY OF SALT LAKE On the 9th day of <u>February</u>, 2017, CRYSTAL SUTTON did personally appear before me, the

Undersigned notary public in and for the County of Salt Lake, in said State of Utah,

Who acknowledged to me that he/she signed it freely and voluntarily for the purposes therein mentioned?

Notary Public of Salt-Lake County, Utah

My commission expires on: August 9th, 2020

ENTERED INTO COMPUTER VOX 3/10/17

United States Department of the Interior Bureau of Land Management DIV OF LANDS, MINRLS & ENERGY ONE N CENTRAL AVE PHOENIX, AZ 85004 -4427

Phone: 602-417-9200

Receipt

No:

3768184

Transaction #: 3874386 **Date of Transaction:** 02/22/2017

. . . .

CUSTOMER:

GRE INC 2091 E MURRAY HOLLADAY RD STE SALT LAKE CITY,UT 84117-5174 US

LINE #	QTY	DESCRIPTION	REMARKS	UNIT PRICE	TOTAL
1	1.00	LOCATABLE MINERALS / MINING CLAIMS- NOT NEW-UNADJUD,ONE AUTH NO. ONLY / MINING CLAIM MONEY RECEIVED CASES: AMC440533/\$20.00	QCD - 2	- n/a -	20.00
			ΤΟΤΑ	AL:	\$20.00

	PAYMENT INFORMATION							
1	AMOUNT:	20.00	POSTMARKED:	N/A				
	TYPE:	CHECK	RECEIVED:	02/21/2017				
	CHECK NO:	003964						
		GRE, INC 2091 E MURRAY HOLLADAY RD ST SALT LAKE CITY UT 84117-5174 US						

REMARKS

This receipt was generated by the automated BLM Collections and Billing System and is a paper representation of a portion of the official electronic record contained therein.



2/16/2017

FEB

υ

2 4 4

ĴĒ

GRE, Inc. 2091 E. Murray Holladay Road Suite #22E SLC, UT 84117

ARIZONA BLM

Re: TWO QUIT CLAIM DEED(s)

Dear ARIZONA BLM Cashier,

Please find enclosed TWO QUIT CLAIM DEED (s) for filing. I understand there is a fee for recording each of these documents. I have enclosed a check for the fees. Please apply the appropriate amount owed for filing fees and send a receipt with the recorded documents.

I have also enclosed a postage paid envelope for the document(s) to be returned.

Thank you for your time and efforts.

Sincerely,

GRE Accounting 385-218-2138 accounting@goldrushexpeditions.com www.goldrushexpeditions.com

2091 E Murray Holladay Rd. Ste. 22E, Salt Lake City. UT, 84117

NOTICE!!

These documents have been scanned!

Do not place un-scanned documents beneath this notice!

Do not remove this notice from this file!

GPO Jacket No. 560-102 Print Order 61540 Rise Business Services, LLC Job=AZ15 5/1/2019

Box Number= AZ15012

Claim Begin-End: AMC440526-AMC440549

4 Annual Filings



AZ15012-4 AMC440519-AMC441162

Run Date/Time: 9/24/2020

MC Maintenance Fees Paid Through the BLM Pay Portal (by Date Paid)

Page 1 Of 2

CBS Receipt: 4772536


Printed For Lead File # AMC440526

Agency Tracking ID: 1596230932 Assessment Year: 2021 Paid On: 7/31/2020 Message: :

Number of BLM Serial Nr: 3 Total Amount Paid:\$495.00

Claim Name	BLM Serial No	Lead File No	Amount Paid	
YELLOW BREAST	AMC440549	AMC440526	\$165.00	
FOUR PEAKS	AMC442191	AMC442189	\$165.00	
FOUR PEAKS EXT	AMC442192	AMC442189	\$165.00	

United States Department of the Interior Bureau of Land Management BUSINESS & SUPPORT SVCS DIV ONE N CENTRAL AVE SUITE 800 PHOENIX, AZ 85004 -4427 Phone: 602-417-9200



Transaction #: 4899377 Date of Transaction: 07/31/2020

CUSTOMER:

JESSICA SHUMAN 331 S. RIO GRANDE STREET SALT LAKE CITY,UT 84101 US

LINE #	QTY	DESCRIPTION	REMARKS	UNIT PRICE	TOTAL
1	1.00	LOCATABLE MINERALS / MINING CLAIMS- NOT NEW-UNADJUD,ONE AUTH NO. ONLY / MINING CLAIM MONEY RECEIVED CASES: AMC440549/\$495.00		- n/a -	495.00
			ТОТ	AL:	\$495.00

	2757 · · · 》是。	PAYMENT INFORMATION		
NOTE: I	tems will appear on	credit card statement as "BLM O Min	ing Claim".	
1	AMOUNT:	495.00	POSTMARKED:	N/A
	TYPE:	CREDIT CARD	RECEIVED:	07/31/2020
	a series of the state of the series of the	JESSICA SHUMAN 331 S. RIO GRANDE STREET SALT LAKE CITY UT 84101 US		
		XXXXXXXXXXXX8782	AUTH CODE:	00039G
	NAME ON CARD:	JESSICA SHUMAN		
	SIGNATURE:	INTERNET		

REMARKS

This receipt was generated by the automated BLM Collections and Billing System and is a paper representation of a portion of the official electronic record contained therein.

https://ilmocop0ap933.blm.doi.net/cgibin/cbsp/zorder_search?screen_mode=RECEIPT 8/3/2020

Run Date/Time: 7/11/2019

CBS Receipt: 4282824

Agency Tracking ID: 1539538387

Assessment Year: 2020 Paid On: 10/14/2018 Printed For Lead File # AMC440526

Number of BLM Serial Nr: 1 Total Amount Paid: \$155.00

Claim Name	BLM Serial No	Lead File No	Amount Paid
HILLTOP	AMC440533	AMC440526	\$155.00

NO WARRANTY IS MADE BY BLM FOR USE OF THE DATA FOR PURPOSES NOT INTENDED BY BLM

Receipt

No:

4282824

Transaction #: 4398793 **Date of Transaction:** 10/14/2018

CUSTOMER:

JASON COMBE 934 FIFTH ST N BEAUSEJOUR,MB R0E 0C0 CA

LINE #	QTY	DESCRIPTION	REMARKS	UNIT PRICE	TOTAL
1	1.00	LOCATABLE MINERALS / MINING CLAIMS- NOT NEW-UNADJUD,ONE AUTH NO. ONLY / MINING CLAIM MONEY RECEIVED CASES: AMC440533/\$155.00		- n/a -	155.00
			ΤΟΤΑ	AL:	\$155.00

	PAYMENT INFORMATION								
NOTE: I	NOTE: Items will appear on credit card statement as "BLM O Mining Claim".								
1	AMOUNT:	155.00	POSTMARKED:	N/A					
	TYPE:	CREDIT CARD	RECEIVED:	10/14/2018					
		JASON COMBE 934 FIFTH ST N BEAUSEJOUR MB R0E 0C0 CA							
	CARD NO:	XXXXXXXXXXXX6093	AUTH CODE:	08364S					
	NAME ON CARD:	JASON COMBE							
	SIGNATURE:	INTERNET							

REMARKS

This receipt was generated by the automated BLM Collections and Billing System and is a paper representation of a portion of the official electronic record contained therein.

7/11/2019

United States Department of the Interior Bureau of Land Management DIV OF LANDS, MINRLS & ENERGY		Receipt		
ONE N CENTRAL AVE PHOENIX, AZ 85004 -4427 Phone: 602-417-9200	No:	4521614		
Transaction #: 4642265 Date of Transaction: 08/01/2019				
CUSTOMER	:	ALCONTRACTOR STOR		
JASON COMBE 934 FIFTH ST N BOX 1868 BEAUSEJOUR,MB R0E 0C0 CA				

LINE #	QTY	DESCRIPTION	REMARKS	UNIT PRICE	TOTAL
1	1.00	LOCATABLE MINERALS / MINING CLAIMS-NOT NEW-UNADJUD,ONE AUTH NO. ONLY / MINING CLAIM MONEY RECEIVED CASES: AMC440533/\$40.00	ADDITIONAL FEES	- n/a -	40.00
			ΤΟΤ	AL:	\$40.00

		PAYMENT INFORMATIO	N
NOTE: It	tems will appear on	credit card statement as "Bureau o	f Land Mgmt CO".
1	AMOUNT:	40.00	POSTMARKED: N/A
	TYPE:	CREDIT CARD	RECEIVED: 08/01/2019
	THE REPORT OF THE PARTY OF THE	COMBE, JASON 934 FIFTH ST N BOX 1868 BEAUSEJOUR MB R0E 0C0 CA	
		XXXXXXXXXXX6093	AUTH CODE: 08164S
	NAME ON CARD:	JASON COMBE	
	SIGNATURE:	OVER THE PHONE	

REMARKS

CALL IN

This receipt was generated by the automated BLM Collections and Billing System and is a paper representation of a portion of the official electronic record contained therein.

https://ilmocop0ap933.blm.doi.net/cgibin/cbsp/zorder

Run Date/Time: 10/1/2019

CBS Receipt: 4519825

Printed For Lead File # AMC440526


Agency Tracking ID: 1564532476

Assessment Year: 2020

Paid On: 7/31/2019

Number of BLM Serial Nr: 1 Total Amount Paid: \$165.00

Claim Name	BLM Serial No	Lead File No	Amount Paid
OLD HICKORY	AMC440543	AMC440526	\$165.00



Transaction #: 4640459 Date of Transaction: 07/30/2019

CUSTOMER:

DAVID LEE 7800 N SUNWARD DR. KINGMAN,AZ 86409 US

LINE #	QTY	DESCRIPTION	REMARKS	UNIT PRICE	TOTAL
1	1.00	LOCATABLE MINERALS / MINING CLAIMS- NOT NEW-UNADJUD,ONE AUTH NO. ONLY / MINING CLAIM MONEY RECEIVED CASES: AMC440543/\$165.00		- n/a -	165.00
			ΤΟΤΑ	AL:	\$165.00

		PAYMENT INFORMATI	ON
NOTE: It	ems will appear on	credit card statement as "BLM O	Mining Claim".
1	AMOUNT:	165.00	POSTMARKED: N/A
	TYPE:	CREDIT CARD	RECEIVED: 07/30/2019
		DAVID LEE 7800 N SUNWARD DR. KINGMAN AZ 86409 US	
[CARD NO:	XXXXXXXXXXXX9055	AUTH CODE: 082420
	NAME ON CARD:	DAVID LEE	
	SIGNATURE:	INTERNET	

REMARKS	

CBS Receipt: 4524711

Printed For Lead File # AMC440526

Agency Tracking ID: 1565063064

Assessment Year: 2020

Paid On: 8/6/2019

Number of BLM Serial Nr: 1 Total Amount Paid: \$165.00

Claim Name	BLM Serial No	Lead File No	Amount Paid
LIBERTY	AMC440537	AMC440526	\$165.00

Phone: 602-417-9200

Receipt					
No:	4524711				

Transaction #: 4645423 Date of Transaction: 08/05/2019

CUSTOMER:

CHARLES HOCTOR 805 S PARK VINE ST ORANGE,CA 92868 US

LINE #	QTY	DESCRIPTION	REMARKS	UNIT PRICE	TOTAL
1	1.00	LOCATABLE MINERALS / MINING CLAIMS- NOT NEW-UNADJUD,ONE AUTH NO. ONLY / MINING CLAIM MONEY RECEIVED CASES: AMC440537/\$165.00		- n/a -	165.00
			ΤΟΤΑ	AL:	\$165.00

		PAYMENT INFORMATI	ON	
NOTE: It	tems will appear on	credit card statement as "BLM O	Mining Claim".	
1	AMOUNT:	165.00	POSTMARKED:	N/A
	TYPE:	CREDIT CARD	RECEIVED:	08/05/2019
		CHARLES HOCTOR 805 S PARK VINE ST ORANGE CA 92868 US		
	2. New york of a second s	XXXXXXXXXXX7719	AUTH CODE:	08014C
and Territoria	NAME ON CARD:	CHARLES HOCTOR		
	SIGNATURE:	INTERNET		

REMARKS

Run Date/Time: 10/4/2019

(by Date r

an Duto/ mile. 10/4/2010

CBS Receipt: 4545327

Printed For Lead File # AMC440526


Agency Tracking ID: 1566939730

Assessment Year: 2020

Paid On: 8/27/2019

Number of BLM Serial Nr: 1 Total Amount Paid: \$165.00

BLM Serial No	Lead File No	Amount Paid
AMC440542	AMC440526	\$165.00



Transaction #: 4667517 Date of Transaction: 08/28/2019

CITOTON ILD	
CUSTOMER:	
CODI OMILIC.	

MEIPING WU 251 GINKO TER SUNNYVALE,CA 94086 US

LINE #	QTY	DESCRIPTION	REMARKS	UNIT PRICE	TOTAL
1	1.00	LOCATABLE MINERALS / MINING CLAIMS- NOT NEW-UNADJUD,ONE AUTH NO. ONLY / MINING CLAIM MONEY RECEIVED CASES: AMC399037/\$1650.00		- n/a -	1650.00
			TOTA	AL: \$	1,650.00

		PAYMENT INFORMATI	ION	
NOTE: It	ems will appear on	credit card statement as "BLM O	Mining Claim".	
1	AMOUNT:	1650.00	POSTMARKED:	N/A
	TYPE:	CREDIT CARD	RECEIVED:	08/28/2019
	Company of the Alexandree States and the States of the Sta	MEIPING WU 251 GINKO TER SUNNYVALE CA 94086 US		
		XXXXXXXXXXXX0481	AUTH CODE:	036300
	NAME ON CARD:	MEIPING WU		
	SIGNATURE:	INTERNET		

	REMARKS	
- -		

This receipt was generated by the automated BLM Collections and Billing System and is a paper representation of a portion of the official electronic record contained therein.

https://ilmocop0ap933.blm.doi.net/cgibin/cbsp/zorder search?screen mode=RECEIPT

Run Date/Time: 10/4/2019

CBS Receipt: 4545327

Printed For Lead File # AMC440526

Agency Tracking ID: 1566939730


Assessment Year: 2020

Paid On: 8/27/2019

Number of BLM Serial Nr: 1 Total Amount Paid: \$165.00

Claim Name	BLM Serial No	Lead File No	Amount Paid
OATMAN NORTHWESTERN	AMC440542	AMC440526	\$165.00

NO WARRANTY IS MADE BY BLM FOR USE OF THE DATA FOR PURPOSES NOT INTENDED BY BLM



Transaction #: 4666324 Date of Transaction: 08/27/2019

CUSTOMER:

LLOYD R MAY NOT APPLICABLE DENVER,CO 80225 US

LINE #	QTY	DESCRIPTION	REMARKS	UNIT PRICE	TOTAL
1	1.00	LOCATABLE MINERALS / MINING CLAIMS- NOT NEW-UNADJUD,ONE AUTH NO. ONLY / MINING CLAIM MONEY RECEIVED CASES: AMC440542/\$165.00		- n/a -	165.00
			TOTA	AL:	\$165.00

		PAYMENT INFORMAT	ION	
1	AMOUNT:	165.00	POSTMARKED:	N/A
	TYPE:	EFT	RECEIVED:	08/27/2019
		LLOYD R MAY NOT APPLICABLE DENVER CO 80225 US		

REMARKS	

This receipt was generated by the automated BLM Collections and Billing System and is a paper representation of a portion of the official electronic record contained therein.

8/30/2019

DEPARTMENT OF THE INTERIOR BUREAU OF LAND MANAGEMENT **MINING CLAIMS** MC Maintenance Fees Paid Through the BLM Pay Portal

Run Date/Time: 7/11/2019

(by Date Paid)

Page 2 Of 2

CBS Receipt: 4490457

Printed For Lead File # AMC440526

Agency Tracking ID: 1561355518

Assessment Year: 2020

Paid On: 6/24/2019

Number of BLM Serial Nr: 1 Total Amount Paid: \$155.00

Claim Name	BLM Serial No	Lead File No	Amount Paid
COBRITA VERDE EXT	AMC440528	AMC440526	\$155.00

Receipt

No:

4490457

Transaction #: 4610643 **Date of Transaction:** 06/24/2019

CUSTOMER:

KEVIN DOSS 4199 FM 2727 KAUFMAN,TX 75142 US

LINE #	QTY	DESCRIPTION	REMARKS	UNIT PRICE	TOTAL
1	1.00	LOCATABLE MINERALS / MINING CLAIMS- NOT NEW-UNADJUD,ONE AUTH NO. ONLY / MINING CLAIM MONEY RECEIVED CASES: AMC440528/\$155.00		- n/a -	155.00
	TOTAL: \$155.0				

-		PAYMENT INFORMATION		
NOTE: I	tems will appear on o	credit card statement as "BLM O Mining	Claim".	
1	AMOUNT:	155.00	POSTMARKED:	N/A
	TYPE:	CREDIT CARD	RECEIVED:	06/24/2019
		KEVIN DOSS 4199 FM 2727 KAUFMAN TX 75142 US		
	CARD NO:	XXXXXXXXXXX7873	AUTH CODE:	2FAKUP
	NAME ON CARD:	KEVIN DOSS		н К
	SIGNATURE:	INTERNET		

REMARKS

This receipt was generated by the automated BLM Collections and Billing System and is a paper representation of a portion of the official electronic record contained therein.

7/11/2019

HAIFMAN, WILL AZ STATE OFFICE DI 120 AZ STATE OFFICE DI 120 AUS AUG 15 P 3 DI 120 PHOENIX. ARIZONAL AWC 440528 85004-442700 PHOENIX, ARIZONA 85004 - 4427 ONE NORTH CENTRAL AVENUE, SUITE 800 ARIZONA STATE OFFICE BLM NORTH TEXAS TX PADC 12 AUG 2019 PM 5 1 DALLAS TX 750

United States Department of the Interior Bureau of Land Management DIV OF LANDS, MINRLS & ENERGY	Receipt		
ONE N CENTRAL AVE PHOENIX, AZ 85004 -4427 Phone: 602-417-9200	No:	4535566	
Transaction #: 4656472 Date of Transaction: 08/19/2019			
CUSTOMER:			
MARY DOSS 4199 FM 2727 KAUFMAN,TX 75142-5747 US	×		

LINE #	QTY	DESCRIPTION	REMARKS	UNIT PRICE	TOTAL
1	1.00	LOCATABLE MINERALS / MINING CLAIMS-NOT NEW-UNADJUD,ONE AUTH NO. ONLY / MINING CLAIM MONEY RECEIVED CASES: AMC440528/\$10.00	ADDITIONAL FEES	- n/a -	10.00
			TOTA	AL:	\$10.00

		PAYMENT INFORMATION	
1	AMOUNT:	10.00	POSTMARKED: N/A
	TYPE:	CHECK	RECEIVED: 08/15/2019
	CHECK NO:	3755	
	A ANT AN AN E	DOSS, MARY 4199 FM 2727 KAUFMAN TX 75142-5747 US	

REMARKS

UNITED STATES DEPARTMENT OF THE INTERIOR BUREAU OF LAND MANAGEMENT

CREDIT CARD PAYMENT For Mining Claim Maintenance Fee

THIS IS A CHANGE OF AD	DRESS				
TELEPHONE SUBMISSION - ACCURA	ACY OF THE BELOW INFORI	MATION IS THE RESPONSIBILITY (OF THE	CLAIMANT/OV	VNER
ADDRESS 24314	EBPRASI	N			
CITY LIBerty La PHONE # 509 - 4	the 0 75 9561	STATE U/A	ZIP	9901	9
	e address				
Other	r (Include Name and Ma	iling Address):			
			-		
AMC440544	CLAIM/SITE	NAME	-		
Addl # of Claim/Si x 165.00 Each	te	DATE STAMP		2019 JUL 3 1 F	RECEN
\$ 1000 Total Charge				P 3: 03	VED TE OFFI
RECEIPT # 4520480	3			03	ICE
	***** FOR OFFICIAI	USE ONLY *****		10 10	
PANTEREA		VERIFIED			
AUG (6 LTO A					

6

U

BY:

United States Department of the Interior Bureau of Land Management DIV OF LANDS, MINRLS & ENERGY ONE N CENTRAL AVE PHOENIX, AZ 85004 -4427 Phone: 602-417-9200

No:	4520482

Transaction #: 4641120 Date of Transaction: 07/31/2019

CUSTOMER:

JOHN HEFFLEY 24314 E SPRAGUE AVE LIBERTY LAKE,WA 99019-9653 US

LINE #	QTY	DESCRIPTION	REMARKS	UNIT PRICE	TOTAL
1		LOCATABLE MINERALS / MINING CLAIMS-NOT NEW-UNADJUD,ONE AUTH NO. ONLY / MINING CLAIM MONEY RECEIVED CASES: AMC440544/\$10.00	2020 MAINT/ADDL/1	- n/a -	10.00
			ТОТ	AL:	\$10.00

PAYMENT INFORMATION

1	AMOUNT:	10.00	POSTMARKED: N/A
	TYPE:	CREDIT CARD	RECEIVED: 07/31/2019
		HEFFLEY, JOHN 24314 E SPRAGUE AVE LIBERTY LAKE WA 99019-9653 US	
	CARD NO:	XXXXXXXXXXX5647	AUTH CODE: 232054
	NAME ON CARD:	JOHN E HEFFLEY	
	SIGNATURE:	OVER THE PHONE	

REMARKS

DEPARTMENT OF THE INTERIOR BUREAU OF LAND MANAGEMENT MINING CLAIMS MC Maintenance Fees Paid Through the BLM Pay Portal

(by Date Paid)

Run Date/Time: 7/11/2019

CBS Receipt: 4481045

Printed For Lead File # AMC440526

Agency Tracking ID: 1560259111

Assessment Year: 2020

Paid On: 6/11/2019

Number of BLM Serial Nr: 1 Total Amount Paid: \$155.00

Claim Name	BLM Serial No	Lead File No	Amount Paid
IXL	AMC440535	AMC440526	\$155.00

\$155 Refunded 9/9/19 pd \$165 7/23/19 # 4514402

NO WARRANTY IS MADE BY BLM FOR USE OF THE DATA FOR PURPOSES NOT INTENDED BY BLM

Page 2 Of 2

Receipt

No:

4481045

Transaction #: 4601061 **Date of Transaction:** 06/11/2019

CUSTOMER:

ANDREW R TOPLIFF 10380 BOUNDARY CREEK TERRACE MAPLE GROVE,MN 55369 US

LINE #	QTY	DESCRIPTION	REMARKS	UNIT PRICE	TOTAL
1	1.00	LOCATABLE MINERALS / MINING CLAIMS- NOT NEW-UNADJUD,ONE AUTH NO. ONLY / MINING CLAIM MONEY RECEIVED CASES: AMC440535/\$155.00		- n/a -	155.00
			TOTA	AL:	\$155.00

		PAYMENT INFORMATION	Ъ.	
NOTE: I	tems will appear on o	credit card statement as "BLM O Mining	Claim".	
1 AMOUN		155.00	POSTMARKED:	N/A
	TYPE:	CREDIT CARD	RECEIVED:	06/11/2019
NAME: ANDREW R TOPLIFF 10380 BOUNDARY CREEK TERRACE MAPLE GROVE MN 55369 US			Е	40
	CARD NO:	XXXXXXXXXXX7667	AUTH CODE:	77622D
	NAME ON CARD:	ANDREW R TOPLIFF		
	SIGNATURE:	INTERNET		

REMARKS

This receipt was generated by the automated BLM Collections and Billing System and is a paper representation of a portion of the official electronic record contained therein.

7/11/2019

DEPARTMENT OF THE INTERIOR BUREAU OF LAND MANAGEMENT MINING CLAIMS MC Maintenance Fees Paid Through the BLM Pay Portal

(by Date Paid)

Run Date/Time: 7/11/2019

CBS Receipt: 4424900

Printed For Lead File # AMC440526

Agency Tracking ID: 1555285784 Assessment Year: 2020

Paid On: 4/15/2019

Number of BLM Serial Nr: 1 Total Amount Paid: \$155.00

Claim Name	BLM Serial No	Lead File No	Amount Paid
STLOUIS	AMC440544	AMC440526	\$155.00

Receipt

No:

4424900

Transaction #: 4544018 Date of Transaction: 04/14/2019

CUSTOMER:

JOHN E HEFFLEY 24314 E SPRAGUE AVE LIBERTY LAKE,WA 99019 US

LINE #	QTY	DESCRIPTION	REMARKS	UNIT PRICE	TOTAL
1	1.00	LOCATABLE MINERALS / MINING CLAÍMS- NOT NEW-UNADJUD,ONE AUTH NO. ONLY / MINING CLAIM MONEY RECEIVED CASES: AMC440544/\$155.00		- n/a -	155.00
			TOTA	AL:	\$155.00

		PAYMENT INFORMATION		
NOTE: It	tems will appear on o	credit card statement as "BLM O Mining	g Claim".	
1	AMOUNT:	155.00	POSTMARKED:	N/A
	TYPE:	CREDIT CARD	RECEIVED:	04/14/2019
1		JOHN E HEFFLEY 24314 E SPRAGUE AVE LIBERTY LAKE WA 99019 US		
	CARD NO:	XXXXXXXXXXXX7428	AUTH CODE:	014401
	NAME ON CARD:	JOHN E HEFFLEY		
	SIGNATURE:	INTERNET		

REMARKS

This receipt was generated by the automated BLM Collections and Billing System and is a paper representation of a portion of the official electronic record contained therein.

7/11/2019

DEPARTMENT OF THE INTERIOR BUREAU OF LAND MANAGEMENT MINING CLAIMS MC Maintenance Fees Paid Through the BLM Pay Portal (by Date Paid)

CBS Receipt: 4248102

Agency Tracking ID: 1535477873 Assessment Year: 2019

Paid On: 8/28/2018

Printed For Lead File # AMC440526

Number of BLM Serial Nr: 29 Total Amount Paid: \$4,495.00

Claim Name	BLM Serial No	Lead File No	Amount Paid
BLACK GOLD	AMC438326	AMC438326	\$155.00
FLAG	AMC439949	AMC439949	\$155.00
C.O.D.	AMC440223	AMC440223	\$155.00
ARIZONA RAND	AMC440245	AMC440245	\$155.00
JIMMIE	AMC440536	AMC440526	\$155.00
LUCKY BOY	AMC440538	AMC440526	\$155.00
NEW STANDARD	AMC440540	AMC440526	\$155.00
NEW STANDARD EXT	AMC440541	AMC440526	\$155.00
ST LOUIS	AMC440544	AMC440526	\$155.00
TELLURIDE CHIEF	AMC440545	AMC440526	\$155.00
VERDE COMBINATION	AMC440548	AMC440526	\$155.00
YELLOW BREAST	AMC440549	AMC440526	\$155.00
GOLDEN BELT	AMC440552	AMC440552	\$155.00
GOLDEN TURKEY	AMC440553	AMC440552	\$155.00
APEX	AMC441153	AMC441153	\$155.00
GREEN STREAK	AMC441154	AMC441153	\$155.00
TALLEY	AMC441155	AMC441153	\$155.00
CARMELITA	AMC442190	AMC442189	\$155.00
FOUR PEAKS	AMC442191	AMC442189	\$155.00
FOUR PEAKS EXT	AMC442192	AMC442189	\$155.00
GREAT BEAR	AMC442193	AMC442189	\$155.00
JASPER	AMC442194	AMC442189	\$155.00
ALASKAN	AMC443323	AMC443322	\$155.00
PLAMOSA	AMC443330	AMC443322	\$155.00

NO WARRANTY IS MADE BY BLM FOR USE OF THE DATA FOR PURPOSES NOT INTENDED BY BLM

DEPARTMENT OF THE INTERIOR **BUREAU OF LAND MANAGEMENT** MINING CLAIMS MC Maintenance Fees Paid Through the BLM Pay Portal

Run Date/Time: 9/11/2018

(by Date Paid)

Page 367 Of 723

CARMELITA 1	AMC444671	AMC444671	\$155.00
CARMELITA 2	AMC444672	AMC444671	\$155.00
GOLDEN TURKEY 1	AMC447861	AMC447861	\$155.00
GOLDEN TURKEY 2	AMC447862	AMC447861	\$155.00
NEW STANDARD 1	AMC451012	AMC451012	\$155.00

United States Department of the Interior Bureau of Land Management BUSINESS & SUPPORT SVCS DIV	Receipt		
ONE N CENTRAL AVE SUITE 800 PHOENIX, AZ 85004 -4427 Phone: 602-417-9200	No:	4248102	
Transaction #: 4363576 Date of Transaction: 08/28/2018			
CUSTOMER:			
JESSICA SHUMAN 1995 RIVER RUN DRIVE HUNTSVILLE,CT 84317 US			

LINE #	QTY	DESCRIPTION	REMARKS	UNIT PRICE	TOTAL
1	1.00	LOCATABLE MINERALS / MINING CLAIMS- NOT NEW-UNADJUD,ONE AUTH NO. ONLY / MINING CLAIM MONEY RECEIVED CASES: AMC439949/\$4495.00		- n/a -	4495.00
			ΤΟΤ	AL: \$4	4,495.00

	PAYMENT INFORMATION								
NOTE: I	NOTE: Items will appear on credit card statement as "BLM O Mining Claim".								
1	AMOUNT:	4495.00	POSTMARKED:	N/A					
	TYPE:	CREDIT CARD	RECEIVED:	08/28/2018					
		JESSICA SHUMAN 1995 RIVER RUN DRIVE HUNTSVILLE CT 84317 US							
	CARD NO:	XXXXXXXXXXX3699	AUTH CODE:	029750					
	NAME ON CARD:	JESSICA SHUMAN							
	SIGNATURE:		····						

REMARKS

DEPARTMENT OF THE INTERIOR BUREAU OF LAND MANAGEMENT MINING CLAIMS MC Maintenance Fees Paid Through the BLM Pay Portal (by Date Paid)

Page 2 Of 2

CBS Receipt: 4234455

Printed For Lead File # AMC440526

Agency Tracking ID: 1534176719

Assessment Year: 2019

Paid On: 8/13/2018

Number of BLM Serial Nr: 1 Total Amount Paid: \$155.00

Claim Name	BLM Serial No	Lead File No	Amount Paid
TWILIGHT ZONE	AMC440547	AMC440526	\$155.00

United States Department of the Interior Bureau of Land Management	Receipt		
BUSINESS & SUPPORT SVCS DIV ONE N CENTRAL AVE SUITE 800 PHOENIX, AZ 85004 -4427 Phone: 602-417-9200	No:	4234455	
Transaction #: 4349807			
Date of Transaction: 08/13/2018			
CUSTOMER:			
JESSICA SHUMAN			
331 S. RIO GRANDE STREET			
SLC.UT 84101 US			

LINE #	QTY	DESCRIPTION	REMARKS	UNIT PRICE	TOTAL
1	1.00	LOCATABLE MINERALS / MINING CLAIMS- NOT NEW-UNADJUD,ONE AUTH NO. ONLY / MINING CLAIM MONEY RECEIVED CASES: AMC440547/\$155.00		- n/a -	155.00
			TOT	AL:	\$155.00

	PAYMENT INFORMATION							
NOTE: I	NOTE: Items will appear on credit card statement as "BLM O Mining Claim".							
1	AMOUNT:	155.00	POSTMARKED:	N/A				
	TYPE:	CREDIT CARD	RECEIVED:	08/13/2018				
		JESSICA SHUMAN 331 S. RIO GRANDE STREET SLC UT 84101 US						
	CARD NO:	XXXXXXXXXXXX4137	AUTH CODE:	015172				
	NAME ON CARD:	JESSICA SHUMAN						
	SIGNATURE:							

Γ	REMARKS	

This receipt was generated by the automated BLM Collections and Billing System and is a paper representation of a portion of the official electronic record contained therein.

https://ilmocop0ap933.blm.doi.net/cgibin/cbsp/zorder_search?screen_mode=RECEIPT 8/16/2018

Run Date/Time: 9/25/2018

Page 2 Of 2

CBS Receipt: 4232629

Printed For Lead File # AMC440526

Agency Tracking ID: 1533922157

Assessment Year: 2019

Paid On: 8/10/2018

Number of BLM Serial Nr: 1 Total Amount Paid: \$155.00

Claim Name	BLM Serial No	Lead File No	Amount Paid	
CUPA DE ORO	AMC440529	AMC440526	\$155.00	

NO WARRANTY IS MADE BY BLM FOR USE OF THE DATA FOR PURPOSES NOT INTENDED BY BLM

1

8

United States Department of the Interior Bureau of Land Management BUSINESS & SUPPORT SVCS DIV	Receipt	
ONE N CENTRAL AVE SUITE 800 PHOENIX, AZ 85004 -4427 Phone: 602-417-9200	No:	4232629
Transaction #: 4347940 Date of Transaction: 08/10/2018		
CUSTOMER:		
JESSICA SHUMAN 331 S. RIO GRANDE STREET SALT LAKE CITY,UT 84101 US		

LINE #	QTY	DESCRIPTION	REMARKS	UNIT PRICE	TOTAL
1	1.00	LOCATABLE MINERALS / MINING CLAIMS- NOT NEW-UNADJUD,ONE AUTH NO. ONLY / MINING CLAIM MONEY RECEIVED CASES: AMC440529/\$155.00		- n/a -	155.00
		······································	ΤΟΤΑ	AL:	\$155.00

	PAYMENT INFORMATION							
NOTE: I	NOTE: Items will appear on credit card statement as "BLM O Mining Claim".							
1	AMOUNT:	55.00 POSTMARKED: N/A						
	TYPE:	CREDIT CARD	RECEIVED:	08/10/2018				
		JESSICA SHUMAN 331 S. RIO GRANDE STREET SALT LAKE CITY UT 84101 US						
	CARD NO:	XXXXXXXXXXX4137	AUTH CODE:	026658				
	NAME ON CARD:	JESSICA SHUMAN						
	SIGNATURE:	C						

REMARKS	

This receipt was generated by the automated BLM Collections and Billing System and is a paper representation of a portion of the official electronic record contained therein.

https://ilmocop0ap933.blm.doi.net/cgibin/cbsp/zorder_search?screen_mode=RECEIPT 8/16/2018

Run Date/Time: 9/25/2018

.

(by Date Paid)

CBS Receipt: 4230726

Printed For Lead File # AMC440526

Agency Tracking ID: 1533713454

Assessment Year: 2019

Paid On: 8/8/2018

Number of BLM Serial Nr: 1 Total Amount Paid: \$155.00

1

Claim Name	BLM Serial No	Lead File No	Amount Paid
COBRITA VERDE EXT	AMC440528	AMC440526	\$155.00

NO WARRANTY IS MADE BY BLM FOR USE OF THE DATA FOR PURPOSES NOT INTENDED BY BLM

۰.

United States Department of the Interior				
Bureau of Land Management				
BUSINESS & SUPPORT SVCS DIV				
ONE N CENTRAL AVE SUITE 800				
PHOENIX, AZ 85004 -4427				
Phone: 602-417-9200				

Receipt

No:

4230726

Transaction #: 4346008 Date of Transaction: 08/08/2018

CUSTOMER:

KEVIN DOSS

4199 FM 2727 KAUFMAN,TX 75142 US

LINE #	QTY	DESCRIPTION	REMARKS	UNIT PRICE	TOTAL
1	1.00	LOCATABLE MINERALS / MINING CLAIMS- NOT NEW-UNADJUD,ONE AUTH NO. ONLY / MINING CLAIM MONEY RECEIVED CASES: AMC440528/\$155.00		- n/a -	155.00
			ΤΟΤ	AL:	\$155.00

	PAYMENT INFORMATION						
NOTE: I	NOTE: Items will appear on credit card statement as "BLM O Mining Claim".						
1	AMOUNT:	155.00 POSTMARKED: N/A					
	TYPE: CREDIT CARD RECEIVED: 08/08/201						
		NAME: KEVIN DOSS 4199 FM 2727 KAUFMAN TX 75142 US					
	CARD NO:	XXXXXXXXXXX7873	AUTH CODE:	848241			
	NAME ON CARD:	KEVIN DOSS					
	SIGNATURE:						

REMARKS

Form 3830-2 (January 2017)	UTATED STATES DEPARTMENT OF THE INTERIOR BUREAU OF LAND MANAGEMENT MAINTENANCE FEE WAIVER CERTIFICAT	188 TION	OMB	440267 6 440420 441152 NO. 1004-0114
	SEE INSTRUCTIONS ON PAGE 2		Expires:	January 31, 2020 441241

This small miner waiver is filed for the assessment year beginning on September 1, 2018 and ending on September 1, 2019

2 The undersigned and all related parties owned ten or fewer mining claims . mill, or tunnel sites located and maintained on Federal lands in the United States of America on September 1, 2018

3 The undersigned have performed the assessment work required by law for each mining claim listed prior to filing this waiver and understand that by filing this form. the undersigned must file an affidavit of assessment work with the Bureau of Land Management (BLM) by the December 30th following the filing of this waiver.

The undersigned understand that if the assessment work obligation has not yet come due under 30 U.S.C. 28 (for those claims in their first assessment year only). 4 a notice of intent to hold reciting this condition must be recorded by the December 30th following the filing of this waiver.

The undersigned understand that mill and tunnel sites may also be listed on this waiver and be waived from payment of the maintenance fee, and that a notice of 5 intent to hold for these sites is required to be filed with the BLM by the December 30th following the filing of this waiver.

The undersigned understand and acknowledge that pursuant to 43 U.S.C. 1212 and 18 U.S.C. 1001, the filing or recording of a false, fictitious, or fraudulent 6 document with the BLM may result in a fine of up to \$250,000, a prison term not to exceed five years, or both.

7. The mining claims, mill or tunnel sites for which this waiver from payment of the maintenance fees is requested are:

	CLAIM OR SITE NAME	/	BLM RECORDATION SERIAL NUMBER
1.	SUR	\checkmark	AMC 440267
2.	North Colosal		AMC 440420
3.	Compensation No. 2		AMC 441152
4.	Boston		AMC 44124)
5.	Gleveland		AMC 441242
6.	Compensation No. 3		AMC 441243
7.	Compensation No.4 Tuscumbia		AMC 441244
8.	TUSCUMBIA		AMC 440546
9.			
10.			

The owner(s) (claimants) of the above mining claims and sites are:

Frederic M. Rothermel	Frele. M. Mu	l	
(Owner's Name - Please Print)	(Owner's	Signature)	
10259 N. 103 AVENUP	SUN CITY	AZ	85351
(Owner's Mailing Address)	(City)	(State)	(Zip Code)
Martha M. Rothermel (Owner's Name - Please Print)	(Owner's	Signature)	~
10259 N 103 Aven4	SUN CITY	AZ	85351
(Owner's Mailing Address)	(City)	(State)	(Zip Code)
(Owner's Name - Please Print)	(Owner's	PHOE JUL H	
(Owner's Mailing Address)	(City)	(State)	(Zip Code)
(Owner's Name - Please Print)	(Owner's	Signature) 01	
(Owner's Mailing Address)	(City)	(State)	(Zip Code)
(Continued on page 2)	072018		NW.



(Owner's Name - Please Print)	(Owner's Signature)			
(Owner's Mailing Address)		(City)	(State)	(Zip Code)
(Owner's Name - Please Print)		(Ow	mer's Signature)	
(Owner's Mailing Address)		(City)	(State)	(Zip Code)
(Owner's Name - Please Print)		(Owner's Signature)		
· · · · · · · · · · · · · · · · · · ·		s		
(Owner's Mailing Address)		(City)	(State)	(Zip Code)
(Owner's Name - Please Print)		(Owner's Signature)		
(Owner's Mailing Address)		(City)	(State)	(Zip Code)

18 U.S.C. 1001 and 43 U.S.C. 1212 make it a crime for any person knowingly and willfully to make to any department or agency of the United States any false, fictitious or fraudulent statements or representations as to any matter within its jurisdiction.

INSTRUCTIONS

- 1. This certification is made under the provisions of 43 U.S.C. § 1744 and 30 U.S.C. §28-28k and the regulations thereunder (43 CFR Part 3830).
- 2. The claimant(s) must fill in the dates in paragraph 1 for the beginning and ending of the assessment year for which this waiver is sought.
- 3. The claimant(s) must fill in the date in paragraph 2 for the beginning of the assessment year for which this waiver is sought.
- 4. All claim and site names and BLM serial numbers must be listed for the mining claims, mill sites, and tunnel sites for which the waiver is sought.
- 5. All owners of the mining claims, mill sites, and tunnel sites and their addresses must be given.
- 6. This waiver form must be signed by all the claimants or their designated agent, in original form. If an agent is designated, a notarized designation of agent, signed by all of the claimants with proper address given, must be submitted with this waiver.
- 7. This form must be filed no later than September 1st for the upcoming assessment year in the BLM State Office where the mining claims or sites are recorded, or the waiver cannot be granted by the BLM. (Example: To obtain a waiver for the assessment year 2012, which begins on September 1, 2011, you must qualify for and file for a waiver no later than September 1, 2011, in the proper BLM State Office.)
- 8. For all mining claims which require assessment work, you must record an affidavit of labor on or before the December 30th immediately following the filing of this waiver. For all other mining claims or sites waived, you must record a notice of intent to hold on or before the December 30th immediately following the filing of this waiver.
- 9. Mill and tunnel sites may also be listed on this waiver and be waived from payment of the maintenance fee. A notice of intent to hold for these sites is required to be filed by the December 30th following the filing of this waiver.

PHOENIX, ARIZONA 2018 JUL 1 1 A 10: 55 ANOZINA, ARIZONA

FOR OFFICIAL USE ONLY

(Continued on page 3)

DEPARTMENT OF THE INTERIOR BUREAU OF LAND MANAGEMENT MINING CLAIMS MC Maintenance Fees Paid Through the BLM Pay Portal (by Date Paid)

CBS Receipt: 4229927

Agency Tracking ID: 1533615683 Assessment Year: 2019 Paid On: 8/7/2018 Printed For Lead File # AMC440526

Number of BLM Serial Nr: 1 Total Amount Paid: \$155.00

Claim Name	BLM Serial No	Lead File No	Amount Paid
OLD HICKORY	AMC440543	AMC440526	\$155.00

NO WARRANTY IS MADE BY BLM FOR USE OF THE DATA FOR PURPOSES NOT INTENDED BY BLM

United States Department of the Interior Bureau of Land Management		Receipt	
BUSINESS & SUPPORT SVCS DIV ONE N CENTRAL AVE SUITE 800 PHOENIX, AZ 85004 -4427 Phone: 602-417-9200	No:	4229927	
Transaction #: 4345203			
Date of Transaction: 08/07/2018			
CUSTOMER:			
DAVID C LEE		<u></u>	
7966 N. BANK ST.			
KINGMAN, AZ 86409 US			

LINE #	QTY	DESCRIPTION	REMARKS	UNIT PRICE	TOTAL
1	1.00	LOCATABLE MINERALS / MINING CLAIMS- NOT NEW-UNADJUD,ONE AUTH NO. ONLY / MINING CLAIM MONEY RECEIVED CASES: AMC440543/\$155.00		- n/a -	155.00
			ΤΟΤ	AL:	\$155.00

	PAYMENT INFORMATION						
NOTE: It	NOTE: Items will appear on credit card statement as "BLM O Mining Claim".						
1	AMOUNT:	155.00	POSTMARKED:	N/A			
	TYPE:	CREDIT CARD	RECEIVED:	08/07/2018			
		DAVID C LEE 7966 N. BANK ST. KINGMAN AZ 86409 US					
	CARD NO:	XXXXXXXXXXXX855	AUTH CODE:	02460B			
	NAME ON CARD:	DAVID C LEE					
	SIGNATURE:						

REMARKS

DEPARTMENT OF THE INTERIOR BUREAU OF LAND MANAGEMENT MINING CLAIMS MC Maintenance Fees Paid Through the BLM Pay Portal

CBS Receipt: 4227349Printed For Lead File # AMC440526Agency Tracking ID: 1533355579Number of BLM Serial Nr: 1Assessment Year: 2019Number of BLM Serial Nr: 1Paid On: 08/03/2018Total Amount Paid: \$155.00Claim NameBLM Serial NoLead File NoLIBERTYAMC440537AMC440526\$155.00

NO WARRANTY IS MADE BY BLM FOR USE OF THE DATA FOR PURPOSES NOT INTENDED BY BLM

United States Department of the Interior Bureau of Land Management BUSINESS & SUPPORT SVCS DIV	Receipt		
ONE N CENTRAL AVE SUITE 800 PHOENIX, AZ 85004 -4427 Phone: 602-417-9200	No:	4227349	
Transaction #: 4342607 Date of Transaction: 08/04/2018			
CUSTOMER:			
CHARLES HOCTOR PO BOX 1475 PLACENTIA,CA 92871 US			

LINE #	QTY	DESCRIPTION	REMARKS	UNIT PRICE	TOTAL
1	1.00	LOCATABLE MINERALS / MINING CLAIMS- NOT NEW-UNADJUD,ONE AUTH NO. ONLY / MINING CLAIM MONEY RECEIVED CASES: AMC440537/\$155.00		- n/a -	155.00
			ТОТ	AL:	\$155.00

	PAYMENT INFORMATION						
NOTE: It	NOTE: Items will appear on credit card statement as "BLM O Mining Claim".						
1	AMOUNT:	155.00	POSTMARKED:	N/A			
	TYPE:	CREDIT CARD	RECEIVED:	08/04/2018			
		CHARLES HOCTOR PO BOX 1475 PLACENTIA CA 92871 US					
	CARD NO:	XXXXXXXXXXXX8137	AUTH CODE:	230740			
	NAME ON CARD:	CHARLES HOCTOR					
	SIGNATURE:						

REMARKS	

Run Date: 08/07/18

DEPARTMENT OF THE INTERIOR **BUREAU OF LAND MANAGEMENT** MINING CLAIMS MC Maintenance Fees Paid Through the BLM Pay Portal

CBS Receipt: 4225591

Printed For Lead File # AMC440526

Agency Tracking ID: 1533120999 Number of BLM Serial Nr: 1 Assessment Year: 2019 Paid On: 08/01/2018 Total Amount Paid: \$155.00 **Claim Name BLM Serial No** Lead File No **Amount Paid GENERAL PATTON** AMC440531 AMC440526 \$155.00

NO WARRANTY IS MADE BY BLM FOR USE OF THE DATA FOR PURPOSES NOT INTENDED BY BLM

United States Department of the Interior Bureau of Land Management BUSINESS & SUPPORT SVCS DIV	Receipt		
ONE N CENTRAL AVE SUITE 800 PHOENIX, AZ 85004 -4427 Phone: 602-417-9200	No:	4225591	
Transaction #: 4340836 Date of Transaction: 08/01/2018			
CUSTOMER:			
DARREN LYONS 4229 79TH ST NW TULALIP,WA 98271 US			

LINE #	QTY	DESCRIPTION	REMARKS	UNIT PRICE	TOTAL
1	1.00	LOCATABLE MINERALS / MINING CLAIMS- NOT NEW-UNADJUD,ONE AUTH NO. ONLY / MINING CLAIM MONEY RECEIVED CASES: AMC440531/\$155.00		- n/a -	155.00
			TOT	AL:	\$155.00

	PAYMENT INFORMATION							
NOTE: I	NOTE: Items will appear on credit card statement as "BLM O Mining Claim".							
1	AMOUNT:	155.00	POSTMARKED:	N/A				
	TYPE:	CREDIT CARD	RECEIVED:	08/01/2018				
		ME: DARREN LYONS 4229 79TH ST NW TULALIP WA 98271 US						
	CARD NO:	XXXXXXXXXXX3978	AUTH CODE:	022081				
	NAME ON CARD:	DARREN LYONS						
	SIGNATURE:							

REMARKS

DEPARTMENT OF THE INTERIOR BUREAU OF LAND MANAGEMENT MINING CLAIMS MC Maintenance Fees Paid Through the BLM Pay Portal

CBS Receipt: 4224177 Agency Tracking ID: 1533071702		Printed For Lead File	e # AMC440526
Assessment Year: 2019		Number of BLM Ser	ial Nr: 1
Paid On: 07/31/2018		Total Amount Paid:	\$155.00
Claim Name	BLM Serial No	Lead File No	Amount Paid
BROOKLYN	AMC440527	AMC440526	\$155.00

NO WARRANTY IS MADE BY BLM FOR USE OF THE DATA FOR PURPOSES NOT INTENDED BY BLM

.

United States Department of the Interior Bureau of Land Management	Receipt		
BUSINESS & SUPPORT SVCS DIV ONE N CENTRAL AVE SUITE 800 PHOENIX, AZ 85004 -4427 Phone: 602-417-9200	No:	4224177	
Transaction #: 4339408			
Date of Transaction: 07/31/2018			
CUSTOMER:	<u></u>		
RYAN MCCANDLESS		· · · · · · · · · · · · · · · · · · ·	
15141 RT 8			
UNIONCITY.PA 16438 US			

LINE #	QTY	DESCRIPTION	REMARKS	UNIT PRICE	TOTAL
1	1.00	LOCATABLE MINERALS / MINING CLAIMS- NOT NEW-UNADJUD,ONE AUTH NO. ONLY / MINING CLAIM MONEY RECEIVED CASES: AMC440527/\$155.00		- n/a -	155.00
			ΤΟΤΑ	AL:	\$155.00

	PAYMENT INFORMATION							
NOTE: I	NOTE: Items will appear on credit card statement as "BLM O Mining Claim".							
1	AMOUNT:	155.00	POSTMARKED:	N/A				
	TYPE:	CREDIT CARD	RECEIVED:	07/31/2018				
		NAME: RYAN MCCANDLESS 15141 RT 8 UNIONCITY PA 16438 US						
	CARD NO:	XXXXXXXXXXXX2368	AUTH CODE:	03174Z				
	NAME ON CARD:	RYAN MCCANDLESS						
	SIGNATURE:							

REMARKS

This receipt was generated by the automated BLM Collections and Billing System and is a paper representation of a portion of the official electronic record contained therein.

https://ilmocop0ap933.blm.doi.net/cgibin/cbsp/zorder_search?screen_mode=RECEIPT

Run Date: 07/23/18

DEPARTMENT OF THE INTERIOR BUREAU OF LAND MANAGEMENT MINING CLAIMS MC Maintenance Fees Paid Through the BLM Pay Portal

CBS Receipt: 4080240

Printed For Lead File # AMC440526

HILLTOP	AMC440533	AMC440526	\$155.00
Claim Name	BLM Serial No	Lead File No	Amount Paid
Paid On: 02/03/2018	Total Amount Paid: \$155.00		\$155.00
Assessment Year: 2019		Number of BLM Ser	ial Nr: 1
Agency Tracking ID: 1517670792			

?

United States Department of the InteriorReceiptBureau of Land ManagementReceiptBUSINESS & SUPPORT SVCS DIV
ONE N CENTRAL AVE SUITE 800
PHOENIX, AZ 85004 -4427No: 4080240Phone: 602-417-9200Transaction #: 4192171

Date of Transaction: 02/03/2018

CUSTOMER:

JASON COMBE 934 FIFTH ST N BEAUSEJOUR,MB R0E0C0 CA

LINE #	QTY	DESCRIPTION	REMARKS	UNIT PRICE	TOTAL
1	1.00	LOCATABLE MINERALS / MINING CLAIMS- NOT NEW-UNADJUD,ONE AUTH NO. ONLY / MINING CLAIM MONEY RECEIVED CASES: AMC440533/\$155.00		- n/a -	155.00
			TOTA	AL:	\$155.00

	PAYMENT INFORMATION								
NOTE: It	NOTE: Items will appear on credit card statement as "BLM O Mining Claim".								
1	AMOUNT:	T: 155.00 POSTMARKED: N/A							
	TYPE:	CREDIT CARD	RECEIVED:	02/03/2018					
	NAME: JASON COMBE 934 FIFTH ST N BEAUSEJOUR MB R0E0C0 CA								
	CARD NO:	XXXXXXXXXXX6093	AUTH CODE:	05765S					
	NAME ON CARD:	JASON COMBE							
	SIGNATURE:								

REMARKS

Run Time: 04:31 PM

DEPARTMENT OF THE INTERIOR BUREAU OF LAND MANAGEMENT MINING CLAIMS MC Maintenance Fees Paid Through the BLM Pay Portal

CBS Receipt: 4195512

Printed For Lead File # AMC440526

Agency Tracking ID: 1529676564	1		
Assessment Year: 2019		Number of BLM Ser	ial Nr: 1
Paid On: 06/22/2018		Total Amount Paid:	\$155.00
Claim Name	BLM Serial No	Lead File No	Amount Paid
IXL	AMC440535	AMC440526	\$155.00

NO WARRANTY IS MADE BY BLM FOR USE OF THE DATA FOR PURPOSES NOT INTENDED BY BLM

United States Department of the Interior Bureau of Land Management		Receipt	
BUSINESS & SUPPORT SVCS DIV ONE N CENTRAL AVE SUITE 800 PHOENIX, AZ 85004 -4427 Phone: 602-417-9200	No:	4195512	
Transaction #: 4310298			
Date of Transaction: 06/22/2018			
CUSTOMER:			
ANDREW R. TOPLIFF			
10380 BOUNDARY CREEK TERRACE			

MAPLE GROVE,MN 55369 US

LINE #	QTY	DESCRIPTION	REMARKS	UNIT PRICE	TOTAL
1	1.00	LOCATABLE MINERALS / MINING CLAIMS- NOT NEW-UNADJUD,ONE AUTH NO. ONLY / MINING CLAIM MONEY RECEIVED CASES: AMC440535/\$155.00		- n/a -	155.00
	ΤΟΤΑΙ				

	PAYMENT INFORMATION								
NOTE: I	NOTE: Items will appear on credit card statement as "BLM O Mining Claim".								
1	AMOUNT: 155.00 POSTMARKED: N/A								
	TYPE:	CREDIT CARD	RECEIVED:	06/22/2018					
		NAME: ANDREW R. TOPLIFF 10380 BOUNDARY CREEK TERRACE MAPLE GROVE MN 55369 US							
	CARD NO:	XXXXXXXXXXX6582	AUTH CODE:	058151					
	NAME ON CARD: ANDREW R. TOPLIFF								
	SIGNATURE:								

REMARKS	

DEPARTMENT OF THE INTERIOR BUREAU OF LAND MANAGEMENT MINING CLAIMS MC Maintenance Fees Paid Through the BLM Pay Portal

CBS Receipt: 4204899Printed For Lead File # AMC440526Agency Tracking ID: 1530747470Number of BLM Serial Nr: 1Assessment Year: 2019Number of BLM Serial Nr: 1Paid On: 07/04/2018Total Amount Paid: \$155.00Claim NameBLM Serial NoLead File NoAMC440542AMC440526\$155.00

NO WARRANTY IS MADE BY BLM FOR USE OF THE DATA FOR PURPOSES NOT INTENDED BY BLM

United States Department of the Interior Bureau of Land Management	Receipt		
BUSINESS & SUPPORT SVCS DIV ONE N CENTRAL AVE SUITE 800 PHOENIX, AZ 85004 -4427 Phone: 602-417-9200	No:	4204899	
Transaction #: 4319834			
Date of Transaction: 07/04/2018			
CUSTOMER:			
RICHARD D SLACK			
PO BOX 3602			
RAMONA.CA 92065 US			

LINE #	QTY	DESCRIPTION	REMARKS	UNIT PRICE	TOTAL
1	1.00	LOCATABLE MINERALS / MINING CLAIMS- NOT NEW-UNADJUD,ONE AUTH NO. ONLY / MINING CLAIM MONEY RECEIVED CASES: AMC440542/\$155.00		- n/a -	155.00
			ΤΟΤ	AL:	\$155.00

	PAYMENT INFORMATION								
NOTE: I	NOTE: Items will appear on credit card statement as "BLM O Mining Claim".								
1	AMOUNT: 155.00 POSTMARKED: N/A								
	TYPE:	CREDIT CARD	RECEIVED:	07/04/2018					
	NAME: RICHARD D SLACK PO BOX 3602 RAMONA CA 92065 US								
	CARD NO:	XXXXXXXXXXX6122	AUTH CODE:	124822					
	NAME ON CARD:	RICHARD D SLACK							
	SIGNATURE:								

REMARKS	

When Recorded Return Docum (0):

Frederic M. Rothermel
10759 N. 103 Avenue
SUNCITY, AFIZONA 85351-4464
Check here is this is a change of address.
Telephone: 623-242-8559
E-mail address: rotmashi@gmail.com

AFFIDAVIT OF PERFORMANCE OF ANNUAL WORK		-77	~	
		H		3
1. State of Arizona, County of <u>Javapan</u> ss:	BLM	DEN	JUL	RE
2.1 (Name) Frederic H. Rothermel	Date Stamp	X. A	16	STA
3. Reside at (Address) 10254 N, 103 Avenue		RIZ	σ	VED
		HO H	يب	<u></u>
City Sun CVTZ County Maricoph			12	R


State AZ Zip \$5351 being duly sworn, depose and say that I am a citizen of the United States, more than eighteen years of age, and that all of the facts set forth in this affidavit, subject to the provisions and penalties of 18 U.S.C. 1001 pertaining to the filing of false, fictitious, or fraudulent statements with the United States, are true and correct according to the best of my knowledge, information and belief.

4. Owner's name and address (If not shown in Items 1-3 above).

5. That I am personally acquainted with the mining claim(s). The work and improvements were made by and at the expense of the owner(s) of said claim(s). Said contiguous group of claims, listed on this document, are situated in the TIGET and Pine Grove (optional) Mining District; Tavapa County, Arizona.

Line No.	AMC NUMBER	CLAIM/SITE NAME	COUNTY RECORDER DATA (If available)	TWP .	RNG	SEC
1	440267	Sue				
2	440420	North Colossal				
3	441152	Compensation No. 2				
4	441241	Boston				
5	441242	Cleveland				
6	441243	Compensation No. 3			2	

Form: MCF108 Revised July 2014 Page 1 of 2 JUL 1 8 2018



7	441244	Compensation No. 4		
		Tuscumbra		
9				
10				

6. That between the dates starting at 12 o'clock noon on September 1, $20 \underline{17}$ and ending at 12 o'clock noon on September 1, $20 \underline{18}$ at least $\underline{\$00,00}$ dollars worth of work and improvements were done and performed upon said claim(s) or upon one or more of a contiguous group of claims for the benefit of all, wholly or partly outside of a contiguous group of claims for the benefit of all, not including the location work.

7. That the following persons were employed to perform the work and improvements described herein: ____


Frederic M. Rothermel and Martha M. Rothermel

8. That the work and improvements performed were: working on Trenches cleaning

our adors, rating bulk samples, cleaning our curs and shapis Fordwork 9. Dated: July 11, 201 Signature: SIT SUBSCRIBED AND SWORN TO before me, a Notary Public, this day of CHANDLER BRINKMAN handler Brinkman Notary Public - State of Arizona Bv: MARICOPA COUNTY My Commission Expires January 29, 2022 Notary Public My Commission Expires /-29-2527 x \$10 = \$ No. of Claims: Check No.: 2325 Init. **Bureau of Land Management** Arizona State Office Receipt No.: 72/372 www.blm.gov/az For BLM Use Only

Form: MCF108 Revised July 2014 Page 2 of 2

This form is available from the Arizona Geological Survey and may be reproduced.



٠

JUL 11 2018 USPS

Attn: +

United States Department of the Interior Bureau of Land Management DIV OF LANDS, MINRLS & ENERGY ONE N CENTRAL AVE PHOENIX, AZ 85004 -4427 Phone: 602-417-9200

Receipt

No:

4213728

Transaction #: 4328826 Date of Transaction: 07/17/2018

CUSTOMER:

FRED M ROTHERMEL 10259 N 103RD AVE SUN CITY,AZ 85351-4464 US

LINE #	QTY	DESCRIPTION	REMARKS	UNIT PRICE	TOTAL
1	1.00	· · · · · · · · · · · · · · · · · · ·	2018 POL ONLY (8)	- n/a -	80.00
			ΤΟΤΑ	AL:	\$80.00

	PAYMENT INFORMATION				
1	AMOUNT:	80.00	POSTMARKED:	N/A	
	TYPE:	CHECK	RECEIVED:	07/16/2018	
	CHECK NO:	2305			
		ROTHERMEL, FRED M 10259 N 103RD AVE SUN CITY AZ 85351-4464 US			

REMARKS

DEPARTMENT OF THE INTERIOR BUREAU OF LAND MANAGEMENT MINING CLAIMS MC Maintenance Fees Paid Through the BLM Pay Portal

CBS Receipt: 3948153

Printed For Lead File # AMC440526

Agency Tracking ID: 150333330	05		
Assessment Year: 2018 Number of BLM Serial Nr		ial Nr: 1	
Paid On: 08/21/2017	Total Amount Paid: \$155.00		\$155.00
Claim Name	BLM Serial No	Lead File No	Amount Paid
CUPA DE ORO	AMC440529	AMC440526	\$155.00

NO WARRANTY IS MADE BY BLM FOR USE OF THE DATA FOR PURPOSES NOT INTENDED BY BLM

Run Date: 08/28/17

United States Department of the Interior Bureau of Land Management BUSINESS & SUPPORT SVCS DIV

ONE N CENTRAL AVE SUITE 800 PHOENIX, AZ 85004 -4427 Phone: 602-417-9200 Receipt

No:

3948153

Transaction #: 4057873 **Date of Transaction:** 08/21/2017

CUSTOMER:

CRYSTAL SUTTON 2091 E MURRAY HOLLADAY RD SLC,UT 84117 US

LINE #	QTY	DESCRIPTION	REMARKS	UNIT PRICE	TOTAL
1	1.00	LOCATABLE MINERALS / MINING CLAIMS- NOT NEW-UNADJUD,ONE AUTH NO. ONLY / MINING CLAIM MONEY RECEIVED CASES: AMC440529/\$155.00		- n/a -	155.00
			ΤΟΤ	AL:	\$155.00

	PAYMENT INFORMATION					
NOTE: It	NOTE: Items will appear on credit card statement as "BLM O Mining Claim".					
1	AMOUNT:	155.00	POSTMARKED:	N/A		
	TYPE:	CREDIT CARD	RECEIVED:	08/21/2017		
		CRYSTAL SUTTON 2091 E MURRAY HOLLADAY RD SLC UT 84117 US				
	CARD NO:	XXXXXXXXXXXX4138	AUTH CODE:	012650		
	NAME ON CARD:	CRYSTAL SUTTON				
	EXPIRES:	12/2019				
	SIGNATURE:					

REMARKS	

DEPARTMENT OF THE INTERIOR BUREAU OF LAND MANAGEMENT MINING CLAIMS MC Maintenance Fees Paid Through the BLM Pay Portal

CBS Receipt: 3945720

Printed For Lead File # AMC440526

OLD HICKORY	AMC440543	AMC440526	\$155.00
Claim Name	BLM Serial No	Lead File No	Amount Paid
Paid On: 08/19/2017	Total Amount Paid: \$155.00		\$155.00
Assessment Year: 2018 Number of BLM Serial Nr: 1			ial Nr: 1
Agency Tracking ID: 1503177423	3		

NO WARRANTY IS MADE BY BLM FOR USE OF THE DATA FOR PURPOSES NOT INTENDED BY BLM

United States Department of the Interior Bureau of Land Management BUSINESS & SUPPORT SVCS DIV ONE N CENTRAL AVE SUITE 800 PHOENIX, AZ 85004 -4427 Phone: 602-417-9200

Receipt

No:

3945720

Transaction #: 4055414 Date of Transaction: 08/19/2017

CUSTOMER:

DAVID C LEE 7966 N BANK ST KINGMAN,AZ 86409 US

LINE #	QTY	DESCRIPTION	REMARKS	UNIT PRICE	TOTAL
1	1.00	LOCATABLE MINERALS / MINING CLAIMS- NOT NEW-UNADJUD,ONE AUTH NO. ONLY / MINING CLAIM MONEY RECEIVED CASES: AMC440543/\$155.00		- n/a -	155.00
			ΤΟΤ	AL:	\$155.00

	PAYMENT INFORMATION				
NOTE: It	NOTE: Items will appear on credit card statement as "BLM O Mining Claim".				
1	AMOUNT:	155.00	POSTMARKED: N/A		
	TYPE:	CREDIT CARD	RECEIVED: 08/19/2017		
	NAME:	DAVID C LEE 7966 N BANK ST KINGMAN AZ 86409 US			
		XXXXXXXXXXX4340	AUTH CODE: 071817		
	NAME ON CARD:	DAVID C LEE			
	EXPIRES:	07/2020			
	SIGNATURE:				

REMARKS

Run Date: 08/21/17

C. 81

DEPARTMENT OF THE INTERIOR BUREAU OF LAND MANAGEMENT MINING CLAIMS MC Maintenance Fees Paid Through the BLM Pay Portal

CBS Receipt: 3936760

Printed For Lead File # AMC440526

Agency Tracking ID: 1502738378

Assessment Year: 2018 Paid On: 08/14/2017

Total Amount Paid: \$930.00

Number of BLM Serial Nr: 6

Claim Name	BLM Serial No	Lead File No	Amount Paid
HOSEY	AMC440534	AMC440526	\$155.00
JIMMIE	AMC440536	AMC440526	\$155.00
APEX	AMC441153	AMC441153	\$155.00
GREEN STREAK	AMC441154	AMC441153	\$155.00
JASPER	AMC442194	AMC442189	\$155.00
PLAMOSA	AMC443330	AMC443322	\$155.00

1

United States Department of the Interior Bureau of Land Management BUSINESS & SUPPORT SVCS DIV ONE N CENTRAL AVE SUITE 800 PHOENIX, AZ 85004 -4427 Phone: 602-417-9200

Receipt

No:

3936760

Transaction #: 4046384 Date of Transaction: 08/14/2017

CUSTOMER:

CRYSTAL SUTTON 2091 E MURRAY HOLLADAY RD SLC,UT 84117 US

LINE #	QTY	DESCRIPTION	REMARKS	UNIT PRICE	TOTAL
1	1.00	LOCATABLE MINERALS / MINING CLAIMS- NOT NEW-UNADJUD,ONE AUTH NO. ONLY / MINING CLAIM MONEY RECEIVED CASES: AMC440536/\$930.00		- n/a -	930.00
			TOTA	AL:	\$930.00

	PAYMENT INFORMATION					
NOTE: It	IOTE: Items will appear on credit card statement as "BLM O Mining Claim".					
1	AMOUNT:	930.00	POSTMARKED: N/A			
	TYPE:	CREDIT CARD	RECEIVED: 08/14/2017			
	NAME:	CRYSTAL SUTTON 2091 E MURRAY HOLLADAY RD SLC UT 84117 US				
	CARD NO:	XXXXXXXXXXXX4138	AUTH CODE: 022634			
	NAME ON CARD:	CRYSTAL SUTTON				
	EXPIRES:	12/2019				
	SIGNATURE:					

REMARKS

DEPARTMENT OF THE INTERIOR BUREAU OF LAND MANAGEMENT MINING CLAIMS MC Maintenance Fees Paid Through the BLM Pay Portal

CBS Receipt: 3934308

Run Date: 08/15/17

Printed For Lead File # AMC440526

Agency Tracking ID: 1502666963Assessment Year: 2018Number of BLM Serial Nr: 1Paid On: 08/13/2017Total Amount Paid: \$155.00Claim NameBLM Serial NoLead File NoAmount PaidGENERAL PATTONAMC440531AMC440526\$155.00

NO WARRANTY IS MADE BY BLM FOR USE OF THE DATA FOR PURPOSES NOT INTENDED BY BLM

3934308

~

United States Department of the Interior Bureau of Land Management				
BUSINESS & SUPPORT SVCS DIV				
ONE N CENTRAL AVE SUITE 800				
PHOENIX, AZ 85004 -4427	No:	39		
Phone: 602-417-9200				
nsaction #: 4043907				

Transaction #: 4043907 Date of Transaction: 08/13/2017

CUSTOMER:

DARREN LYONS 4229 79TH ST NW TULALIP,WA 98271 US

LINE #	QTY	DESCRIPTION	REMARKS	UNIT PRICE	TOTAL
1	1.00	LOCATABLE MINERALS / MINING CLAIMS- NOT NEW-UNADJUD,ONE AUTH NO. ONLY / MINING CLAIM MONEY RECEIVED CASES: AMC440531/\$155.00		- n/a -	155.00
			TOTA	AL:	\$155.00

	PAYMENT INFORMATION					
NOTE: It	NOTE: Items will appear on credit card statement as "BLM O Mining Claim".					
1	AMOUNT:	155.00	POSTMARKED:	N/A		
	TYPE:	CREDIT CARD	RECEIVED:	08/13/2017		
		DARREN LYONS 4229 79TH ST NW TULALIP WA 98271 US				
	CARD NO:	XXXXXXXXXXXX3978	AUTH CODE:	756887		
	NAME ON CARD:	DARREN LYONS				
	EXPIRES:	11/2018				
	SIGNATURE:					

REMARKS

Run Time: 01:28 PM

Run Date: 08/14/17

DEPARTMENT OF THE INTERIOR BUREAU OF LAND MANAGEMENT MINING CLAIMS MC Maintenance Fees Paid Through the BLM Pay Portal

CBS Receipt: 3934012

Printed For Lead File # AMC440526

Agency Tracking ID: 1502491867

Assessment Year: 2018 Paid On: 08/11/2017 Number of BLM Serial Nr: 1 Total Amount Paid: \$155.00

Claim Name	BLM Serial No	Lead File No	Amount Paid
LIBERTY	AMC440537	AMC440526	\$155.00

United States Department of the Interior Bureau of Land Management		Receipt
BUSINESS & SUPPORT SVCS DIV ONE N CENTRAL AVE SUITE 800		
PHOENIX, AZ 85004 -4427	No:	3934012
Phone: 602-417-9200		
Transaction #: 4043608		· · · - ··
Date of Transaction: 08/11/2017		

	CUSTOMER:	
CHARLES HOCTOR 805 S PARK VINE ST ORANGE,CA 92868 US		

LINE #	QTY	DESCRIPTION	REMARKS	UNIT PRICE	TOTAL
1	1.00	LOCATABLE MINERALS / MINING CLAIMS- NOT NEW-UNADJUD,ONE AUTH NO. ONLY / MINING CLAIM MONEY RECEIVED CASES: AMC440537/\$155.00		- n/a -	155.00
			ΤΟΤΑ	AL:	\$155.00

	PAYMENT INFORMATION					
NOTE: It	NOTE: Items will appear on credit card statement as "BLM O Mining Claim".					
1	AMOUNT:	155.00	POSTMARKED:	N/A		
	TYPE:	CREDIT CARD	RECEIVED:	08/11/2017		
		CHARLES HOCTOR 805 S PARK VINE ST ORANGE CA 92868 US				
		XXXXXXXXXXX7719	AUTH CODE:	03790C		
	NAME ON CARD:	CHARLES HOCTOR				
	EXPIRES:	11/2018				
	SIGNATURE:					

REMARKS

Run Date: 08/09/17

DEPARTMENT OF THE INTERIOR BUREAU OF LAND MANAGEMENT MINING CLAIMS MC Maintenance Fees Paid Through the BLM Pay Portal

CBS Receipt: 3918945

Printed For Lead File # AMC440526

Agency Tracking ID: 1501688127Assessment Year: 2018Number of BLM Serial Nr: 1Paid On: 08/02/2017Total Amount Paid: \$155.00Claim NameBLM Serial NoLead File NoAmount PaidDRAGOONAMC440530AMC440526\$155.00

NO WARRANTY IS MADE BY BLM FOR USE OF THE DATA FOR PURPOSES NOT INTENDED BY BLM

r 🕨 a

United States Department of the Interior				
Bureau of Land Management				
BUSINESS & SUPPORT SVCS DIV				
ONE N CENTRAL AVE SUITE 800				
PHOENIX, AZ 85004 -4427				
Phone: 602-417-9200				

Receipt

No:

3918945

Transaction #: 4028427 Date of Transaction: 08/02/2017

CUSTOMER:

CRYSTAL SUTTON 2091 E MURRAY HOLLADAY RD SLC,UT 84117 US

LINE #	QTY	DESCRIPTION	REMARKS	UNIT PRICE	TOTAL
1	1.00	LOCATABLE MINERALS / MINING CLAIMS- NOT NEW-UNADJUD,ONE AUTH NO. ONLY / MINING CLAIM MONEY RECEIVED CASES: AMC440530/\$155.00		- n/a -	155.00
			ΤΟΤΑ	AL:	\$155.00

	PAYMENT INFORMATION				
NOTE: I	NOTE: Items will appear on credit card statement as "BLM O Mining Claim".				
1	AMOUNT:	155.00	POSTMARKED: N/A		
	TYPE:	CREDIT CARD	RECEIVED: 08/02/2017		
	NAME:	CRYSTAL SUTTON 2091 E MURRAY HOLLADAY RD SLC UT 84117 US			
	CARD NO:	XXXXXXXXXXX4138	AUTH CODE: 015402		
	NAME ON CARD:	CRYSTAL SUTTON			
	EXPIRES:	12/2019			
	SIGNATURE:				

REMARKS

ŧ.

DEPARTMENT OF THE INTERIOR BUREAU OF LAND MANAGEMENT MINING CLAIMS MC Maintenance Fees Paid Through the BLM Pay Portal

CBS Receipt: 3917326

Printed For Lead File # AMC440526

Agency Tracking ID: 1501613952

Assessment Year: 2018

Number of BLM Serial Nr: 24

Paid On: 08/01/2017

Total Amoun	t Paid:	\$3,720.00

Claim Name	BLM Serial No	Lead File No	Amount Paid
BLACK GOLD	AMC438326	AMC438326	\$155.00
ARIZONA RAND	AMC440245	AMC440245	\$155.00
GIBSON EXTENSION	AMC440532	AMC440526	\$155.00
NEW STANDARD	AMC440540	AMC440526	\$155.00
NEW STANDARD EXT	AMC440541	AMC440526	\$155.00
STLOUIS	AMC440544	AMC440526	\$155.00
TELLURIDE CHIEF	AMC440545	AMC440526	\$155.00
TUSCUMBIA	AMC440546	AMC440526	\$155.00
TWILIGHT ZONE	AMC440547	AMC440526	\$155.00
VERDE COMBINATION	AMC440548	AMC440526	\$155.00
YELLOW BREAST	AMC440549	AMC440526	\$155.00
GOLDEN TURKEY	AMC440553	AMC440552	\$155.00
TALLEY	AMC441155	AMC441153	\$155.00
CARMELITA	AMC442190	AMC442189	\$155.00
FOUR PEAKS	AMC442191	AMC442189	\$155.00
FOUR PEAKS EXT	AMC442192	AMC442189	\$155.00
GREAT BEAR	AMC442193	AMC442189	\$155.00
AGATE AND PALM	AMC443322	AMC443322	\$155.00
ALASKAN	AMC443323	AMC443322	\$155.00
GOLD RANGE	AMC443327	AMC443322	\$155.00
RADIO	AMC443511	AMC443510	\$155.00
UNITED STATES	AMC443512	AMC443510	\$155.00
CARMELITA 1	AMC444671	AMC444671	\$155.00
CARMELITA 2	AMC444672	AMC444671	\$155.00

1

United States Department of the Interior				
Bureau of Land Management				
BUSINESS & SUPPORT SVCS DIV				
ONE N CENTRAL AVE SUITE 800				
PHOENIX, AZ 85004 -4427				
Phone: 602-417-9200				

Receipt

No:

3917326

Transaction #: 4026792 Date of Transaction: 08/01/2017

CUSTOMER:

CRYSTAL SUTTON 2091 E MURRAY HOLLADAY RD SLC,UT 84117 US

LINE #	QTY	DESCRIPTION	REMARKS	UNIT PRICE	TOTAL
1	1.00	LOCATABLE MINERALS / MINING CLAIMS- NOT NEW-UNADJUD,ONE AUTH NO. ONLY / MINING CLAIM MONEY RECEIVED CASES: AMC442190/\$3720.00		- n/a -	3720.00
	TOTAL: \$3,7				3,720.00

	PAYMENT INFORMATION						
NOTE: It	NOTE: Items will appear on credit card statement as "BLM O Mining Claim".						
1	AMOUNT: 3720.00 POSTMARKED: N/A						
	TYPE:	CREDIT CARD	RECEIVED:	08/01/2017			
		CRYSTAL SUTTON 2091 E MURRAY HOLLADAY RD SLC UT 84117 US					
		XXXXXXXXXXX4138	AUTH CODE:	026942			
	NAME ON CARD:	CRYSTAL SUTTON					
	EXPIRES: 12/2019						
	SIGNATURE:						

REMARKS

Run Date: 08/09/17

DEPARTMENT OF THE INTERIOR BUREAU OF LAND MANAGEMENT MINING CLAIMS MC Maintenance Fees Paid Through the BLM Pay Portal

CBS Receipt: 3917322

Printed For Lead File # AMC440526

Agency Tracking ID: 1501612645

Number of BLM Serial Nr: 1

Assessment Year: 2018

Total Amount Paid: \$155.00

Paid On: 08/01/2	2017
------------------	------

Claim Name	BLM Serial No	Lead File No	Amount Paid
IXL	AMC440535	AMC440526	\$155.00

1

United States Department of the Interior Bureau of Land Management BUSINESS & SUPPORT SVCS DIV ONE N CENTRAL AVE SUITE 800 PHOENIX, AZ 85004 -4427 Phone: 602-417-9200

Receipt

No:

3917322

Transaction #: 4026788 Date of Transaction: 08/01/2017

CUSTOMER:

ANDREW R TOPLIFF 10380 BOUNDARY CREEK TERRACE MAPLE GROVE,MN 55369 US

LINE #	QTY	DESCRIPTION	REMARKS	UNIT PRICE	TOTAL
1	1.00	LOCATABLE MINERALS / MINING CLAIMS- NOT NEW-UNADJUD,ONE AUTH NO. ONLY / MINING CLAIM MONEY RECEIVED CASES: AMC440535/\$155.00		- n/a -	155.00
	TOTAL: \$155.0				\$155.00

	PAYMENT INFORMATION					
NOTE: It	NOTE: Items will appear on credit card statement as "BLM O Mining Claim".					
1	AMOUNT:	155.00 POSTMARKED: N/A				
	TYPE:	CREDIT CARD	RECEIVED: 08/01/2017			
	NAME:	ANDREW R TOPLIFF 10380 BOUNDARY CREEK TERRACE MAPLE GROVE MN 55369 US				
	CARD NO:	XXXXXXXXXXX5882	AUTH CODE: 580134			
	NAME ON CARD:	ANDREW R TOPLIFF				
	EXPIRES:	10/2020				
	SIGNATURE:					

REMARKS

Run Date: 07/31/17

1

DEPARTMENT OF THE INTERIOR BUREAU OF LAND MANAGEMENT MINING CLAIMS MC Maintenance Fees Paid Through the BLM Pay Portal

CBS Receipt: 3912190 Agency Tracking ID: 150138199	8	Printed For Lea	d File # AMC440526	
Assessment Year: 2018		Number of BLM Serial Nr: 1		
Paid On: 07/29/2017		Total Amount Paid: \$155.00		
Claim Name	BLM Serial No	Lead File No	Amount Paid	
COBRITA VERDE EXT	AMC440528	AMC440526	\$155.00	

NO WARRANTY IS MADE BY BLM FOR USE OF THE DATA FOR PURPOSES NOT INTENDED BY BLM

United States Department of the Interior Bureau of Land Management		Receipt
BUSINESS & SUPPORT SVCS DIV ONE N CENTRAL AVE SUITE 800		
PHOENIX, AZ 85004 -4427	No:	3912190
Phone: 602-417-9200		
Transaction #: 4021624		
Date of Transaction: 07/29/2017		

CUSTOMER:		
KEVIN DOSS 4199 FM 2727 KAUFMAN,TX 75142 US		

LINE #	QTY	DESCRIPTION	REMARKS	UNIT PRICE	TOTAL
1	1.00	LOCATABLE MINERALS / MINING CLAIMS- NOT NEW-UNADJUD,ONE AUTH NO. ONLY / MINING CLAIM MONEY RECEIVED CASES: AMC440528/\$155.00		- n/a -	155.00
	TOTAL: \$1				\$155.00

PAYMENT INFORMATION							
NOTE: It	NOTE: Items will appear on credit card statement as "BLM O Mining Claim".						
1	AMOUNT:	155.00 POSTMARKED: N/A					
	TYPE:	CREDIT CARD	RECEIVED:	07/29/2017			
		E: KEVIN DOSS 4199 FM 2727 KAUFMAN TX 75142 US					
		XXXXXXXXXXX2656	AUTH CODE:	919339			
	NAME ON CARD:	KEVIN DOSS					
	EXPIRES:	04/2019					
	SIGNATURE:						

REMARKS

Run Date: 07/31/17

5

DEPARTMENT OF THE INTERIOR BUREAU OF LAND MANAGEMENT MINING CLAIMS MC Maintenance Fees Paid Through the BLM Pay Portal

CBS Receipt: 3900133 Agency Tracking ID: 1500742404		Printed For Lead Fil	e # AMC440526	
Assessment Year: 2018		Number of BLM Serial Nr: 1		
Paid On: 07/22/2017		Total Amount Paid: \$155.00		
Claim Name	BLM Serial No	Lead File No	Amount Paid	
BROOKLYN	AMC440527	AMC440526	\$155.00	

NO WARRANTY IS MADE BY BLM FOR USE OF THE DATA FOR PURPOSES NOT INTENDED BY BLM

٤

United States Department of the Interior Bureau of Land Management BUSINESS & SUPPORT SVCS DIV ONE N CENTRAL AVE SUITE 800 PHOENIX, AZ 85004 -4427 Phone: 602-417-9200

Receipt

No:

3900133

Transaction #: 4009464 Date of Transaction: 07/22/2017

CUSTOMER:

RYAN MCCANDLESS 15141 RT 8 UNION CITY,PA 16438 US

LINE #	QTY	DESCRIPTION	REMARKS	UNIT PRICE	TOTAL
1	1.00	LOCATABLE MINERALS / MINING CLAIMS- NOT NEW-UNADJUD,ONE AUTH NO. ONLY / MINING CLAIM MONEY RECEIVED CASES: AMC440527/\$155.00		- n/a -	155.00
			ΤΟΤ	AL:	\$155.00

	PAYMENT INFORMATION							
NOTE: It	NOTE: Items will appear on credit card statement as "BLM O Mining Claim".							
1	AMOUNT:	155.00 POSTMARKED: N/A						
	TYPE:	CREDIT CARD	RECEIVED:	07/22/2017				
		NAME: RYAN MCCANDLESS 15141 RT 8 UNION CITY PA 16438 US						
	CARD NO:	XXXXXXXXXXXX1229 AUTH CODE: 01606Z						
	NAME ON CARD:	RYAN MCCANDLESS						
	EXPIRES:	RES: 01/2020						
	SIGNATURE:							

REMARKS

DEPARTMENT OF THE INTERIOR **BUREAU OF LAND MANAGEMENT** MINING CLAIMS MC Maintenance Fees Paid Through the BLM Pay Portal

CBS Receipt: 3884443

Printed For Lead File # AMC440526

Agency Tracking ID: 1499711440

Assessment Year: 2018

Number of BLM Serial Nr: 6

Paid On: 07/10/2017

Paid On: 07/10/2017		Total Amount Paid: \$930.00		
Claim Name	BLM Serial No	Lead File No	Amount Paid	
FLAG	AMC439949	AMC439949	\$155.00	
C.O.D.	AMC440223	AMC440223	\$155.00	
LUCKY BOY	AMC440538	AMC440526	\$155.00	
GOLDEN BELT	AMC440552	AMC440552	\$155.00	
ARRASTRA	AMC443324	AMC443322	\$155.00	
ARRASTRA	AMC443325	AMC443322	\$155.00	

Run Date: 07/20/17

United States Department of the Interior Bureau of Land Management BUSINESS & SUPPORT SVCS DIV ONE N CENTRAL AVE SUITE 800 PHOENIX, AZ 85004 -4427 Phone: 602-417-9200

Receipt

No:

3884443

Transaction #: 3993624 Date of Transaction: 07/10/2017

CUSTOMER:

CRYSTAL SUTTON 2091 E MURRAY HOLLADAY RD SLC,UT 84117 US

LINE #	QTY	DESCRIPTION	REMARKS	UNIT PRICE	TOTAL
1	1.00	LOCATABLE MINERALS / MINING CLAIMS- NOT NEW-UNADJUD,ONE AUTH NO. ONLY / MINING CLAIM MONEY RECEIVED CASES: AMC443324/\$930.00		- n/a -	930.00
			ΤΟΤΑ	AL:	\$930.00

	PAYMENT INFORMATION						
NOTE: I	NOTE: Items will appear on credit card statement as "BLM O Mining Claim".						
1	AMOUNT:	930.00 POSTMARKED: N/A					
	TYPE:	CREDIT CARD	RECEIVED: 07/10/2017				
	NAME:	CRYSTAL SUTTON 2091 E MURRAY HOLLADAY RD SLC UT 84117 US					
		XXXXXXXXXXX4138	AUTH CODE: 029274				
	NAME ON CARD:	IE ON CARD: CRYSTAL SUTTON					
	EXPIRES:	RES: 12/2019					
	SIGNATURE:						

REMARKS

Run Time: 10:48 AM

Run Date: 07/20/17

DEPARTMENT OF THE INTERIOR BUREAU OF LAND MANAGEMENT MINING CLAIMS

MC Maintenance Fees Paid Through the BLM Pay Portal

CBS Receipt: 3860512

Printed For Lead File # AMC440526

Agency Tracking ID: 1497312282

Number of BLM Serial Nr: 1 Total Amount Paid: \$155.00

Paid	On:	06/12/2017
------	-----	------------

Assessment Year: 2018

Claim Name	BLM Serial No	Lead File No	Amount Paid
OATMAN NORTHWESTERN	AMC440542	AMC440526	\$155.00

United States Department of the InteriorBureau of Land ManagementReBUSINESS & SUPPORT SVCS DIVONE N CENTRAL AVE SUITE 800PHOENIX, AZ 85004 -4427No:Phone: 602-417-9200Transaction #: 3969359

Receipt

3860512

Date of Transaction: 06/12/2017

CUSTOMER:

RICHARD D SLACK PO BOX 3602 RAMONA,CA 92065 US

LINE #	QTY	DESCRIPTION	REMARKS	UNIT PRICE	TOTAL
1	1.00	LOCATABLE MINERALS / MINING CLAIMS- NOT NEW-UNADJUD,ONE AUTH NO. ONLY / MINING CLAIM MONEY RECEIVED CASES: AMC440542/\$155.00		- n/a -	155.00
			ΤΟΤΑ	AL:	\$155.00

PAYMENT INFORMATION							
NOTE: It	NOTE: Items will appear on credit card statement as "BLM O Mining Claim".						
1	AMOUNT:	155.00	POSTMARKED: N/A				
	TYPE:	CREDIT CARD	RECEIVED: 06/12/2017				
	NAME:	RICHARD D SLACK PO BOX 3602 RAMONA CA 92065 US					
	CARD NO:	XXXXXXXXXXXX3478	AUTH CODE: 151415				
NAME ON CARD: RICHARD D SLACK EXPIRES: 12/2019		RICHARD D SLACK					
	SIGNATURE:						

REMARKS

This receipt was generated by the automated BLM Collections and Billing System and is a paper representation of a portion of the official electronic record contained therein.

Run Time: 10:58 AM

Run Date: 05/02/17

1

DEPARTMENT OF THE INTERIOR BUREAU OF LAND MANAGEMENT MINING CLAIMS

MC Maintenance Fees Paid Through the BLM Pay Portal

CBS Receipt: 3755461

Printed For Lead File # AMC440526

Agency Tracking ID: 1485979058

Assessment Year: 2018

Number of BLM Serial Nr: 1

Total Amount Paid: \$155.00

Claim Name	BLM Serial No	Lead File No	Amount Paid
HILLTOP	AMC440533	AMC440526	\$155.00

United States Department of the Interior
Bureau of Land ManagementReceiptBUSINESS & SUPPORT SVCS DIV
ONE N CENTRAL AVE SUITE 800
PHOENIX, AZ 85004 -4427No: 3755461Phone: 602-417-9200Transaction #: 3861333Date of Transaction: 02/01/2017United States Department of the Interior
Receipt

CUSTOMER:

CRYSTAL SUTTON 2091 E MURRAY HOLLADAY RD SLC,UT 84117 US

LINE #	QTY	DESCRIPTION	REMARKS	UNIT PRICE	TOTAL
1	1.00	LOCATABLE MINERALS / MINING CLAIMS- NOT NEW-UNADJUD,ONE AUTH NO. ONLY / MINING CLAIM MONEY RECEIVED CASES: AMC440533/\$155.00		- n/a -	155.00
			TOTA	AL:	\$155.00

PAYMENT INFORMATION								
NOTE: It	NOTE: Items will appear on credit card statement as "BLM O Mining Claim".							
1	AMOUNT:	155.00	POSTMARKED:	N/A				
	TYPE:	CREDIT CARD	RECEIVED:	02/01/2017				
		CRYSTAL SUTTON 2091 E MURRAY HOLLADAY RD SLC UT 84117 US						
		XXXXXXXXXXX4138	AUTH CODE:	021575				
	NAME ON CARD:	CRYSTAL SUTTON						
	EXPIRES:	12/2019						
	SIGNATURE:							

REMARKS

This receipt was generated by the automated BLM Collections and Billing System and is a paper representation of a portion of the official electronic record contained therein.

NOTICE!!

These documents have been scanned!

Do not place un-scanned documents beneath this notice!

Do not remove this notice from this file!

GPO Jacket No. 560-102 Print Order 61540 Rise Business Services, LLC Job=AZ15 5/1/2019

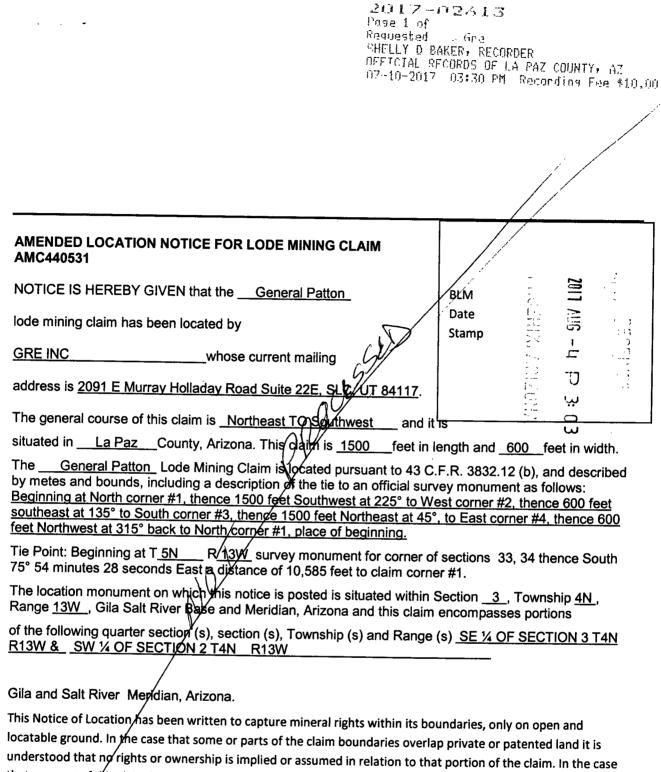
Box Number= AZ15012

Claim Begin-End: AMC440526-AMC440549

5 Miscellaneous



AZ15012-4 AMC440519-AMC441162



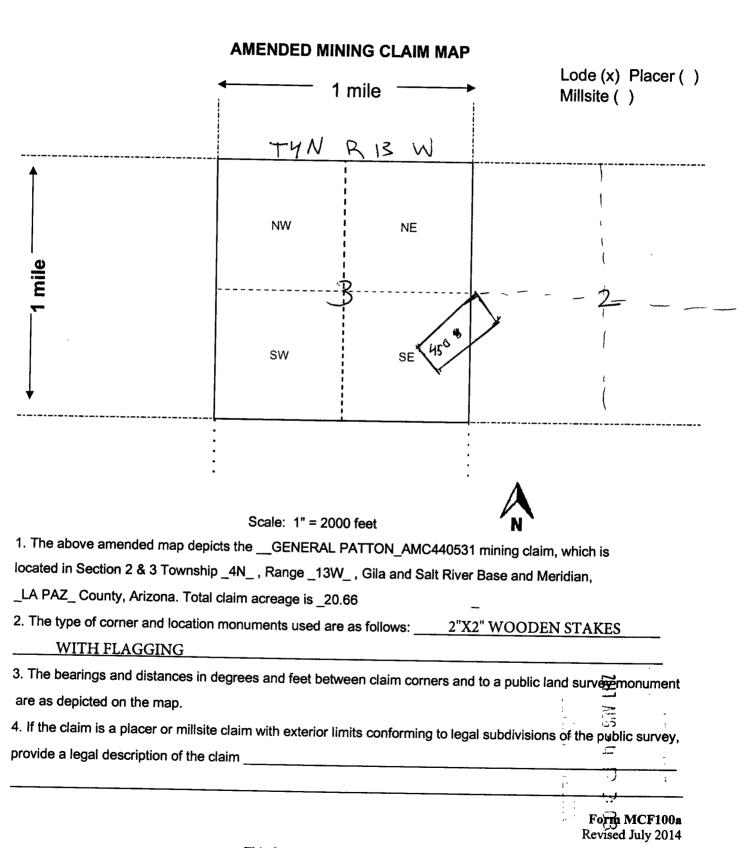
understood that no rights or ownership is implied or assumed in relation to that portion of the claim. In the cas that any part of this claim boundary may overlap another, pre-existing claim, it is understood that no rights or ownership is implied or assumed in relation to that portion of the claim. Any overlap or overstaking that has occurred is splely due to standard sizing of claims and there is no claim or ownership implied or assumed.

DATED AND POSTED on the ground this 23 day of OCTOBER, 2016.

LOCATOR (s) Grystal Sutton (agent for GRE Inc)

Form MCF100

AMENOMENDMENT NUT PROCESSED. CLADA MOVES ON GROUND. 398 ENTERED IMPLOUS. For



This form is available from the Arizona Geology Survey and may be reproduced.





IDENIX. ARIZOUA

105 - 4 ₽ 3:02

GRE, Inc. 2091 E. Mùrray Holladay Road Suite #22E SLC, UT 84117

ARIZONA BLM

Re: ONE AMENDED Notice of Location(s)

Dear ARIZONA BLM Cashier,

Please find enclosed ONE AMENDED Notice of location (s) for filing. I understand there is a fee for recording each of these documents. I have enclosed a check for the fees. Please apply the appropriate amount owed for filing fees and send a receipt with the recorded documents.

I have also enclosed a postage paid envelope for the document(s) to be returned.

Thank you for your time and efforts.

Sincerely,

GRE Accounting 385-218-2138 accounting@goldrushexpeditions.com www.goldrushexpeditions.com

2091 E Murray Holladay Rd. Ste. 22E, Salt Lake City. UT. 84117

Receipt

3924339

United States Department of the Interior Bureau of Land Management DIV OF LANDS, MINRLS & ENERGY ONE N CENTRAL AVE PHOENIX, AZ 85004 -4427 No: Phone: 602-417-9200

Date of Transaction: 08/07/2017

CUSTOMER:

GRE INC 2091 E MURRAY HOLLADAY RD STE 22E SALT LAKE CITY,UT 84117-5017 US

LINE #	QTY	DESCRIPTION	REMARKS	UNIT PRICE	TOTAL
1	1.00	LOCATABLE MINERALS / MINING CLAIMS- NOT NEW-UNADJUD,ONE AUTH NO. ONLY / MINING CLAIM MONEY RECEIVED CASES: AMC440531/\$30.00	AMEND/1 TRF/2	- n/a -	30.00
			ΤΟΤΑ	AL:	\$30.00

	PAYMENT INFORMATION							
1	AMOUNT:	10.00	POSTMARKED: 08/01/2017					
	TYPE:	CHECK	RECEIVED: 08/04/2017					
	CHECK NO:	003745						
	NAME:	GRE INC 2091 E MURRAY HOLLADAY RD STE 22E SALT LAKE CITY UT 84117-5017 US						
2	AMOUNT:	10.00	POSTMARKED: 08/01/2017					
	TYPE:	CHECK	RECEIVED: 08/04/2017					
	CHECK NO:							
		GRE INC 2091 E MURRAY HOLLADAY RD STE 22E SALT LAKE CITY UT 84117-5017 US						
3	AMOUNT:	10.00	POSTMARKED: 08/01/2017					
	TYPE:	CHECK	RECEIVED: 08/04/2017					
	CHECK NO:							
	NAME:	GRE INC						

4

2091 E MURRAY HOLLADAY RD STE 22E SALT LAKE CITY UT 84117-5017 US

REMARKS

This receipt was generated by the automated BLM Collections and Billing System and is a paper representation of a portion of the official electronic record contained therein.



3:02

2011 AUS -4 P



Arizona BLM Attn: Cashier One N. Central Ave., Ste. 800 Phoenix, AZ 85004



GRE, Inc. 331 S. Rio Grande Street Suite #201 SLC, UT 84101

Arizona BLM

Re: Change of Address

Dear Arizona BLM,

Please make a not that GRE Inc. Office has moved. Please change our address to the following

ΕΧΡΕΟΙΤΙΟΝ

GRE, Inc. 331 S. Rio Grande Street Suite #201 SLC, UT 84101

We have the following claims


FESTERLING, AMC437130 HILLTOP, AMC437134 MORNING STAR, AMC437935 BLACK GOLD, AMC438326 FLAG, AMC439949 C.O.D., AMC440223 ARIZONA RAND, AMC440245 RAWHIDE, AMC440367 **RAWHIDE EXTENSION, AMC440368 GIBSON EXTENSION, AMC440532** HOSEY, AMC440534 JIMMIE, AMC440536 LUCKY BOY, AMC440538 MICA GIANT, AMC440539 NEW STANDARD, AMC440540 NEW STANDARD EXT, AMC440541

437130

440526

見て 2011 NOV 20 P 2: NE STATE OFFICE

443510



Arizona BLM Attn: Cashier



88<u>5</u>

GOLD RUSH

GRE Inc. 331 S. RIO GRANDE ST SUITE #201 SLC, UT 84101

PHOENIX, ARIZONA σ

OFF

ς; ω

Phoenix, AZ 85004

One N. Central Ave., Ste. 800

2011 NOV 20

213

ST LOUIS, AMC440544 **TELLURIDE CHIEF, AMC440545** TWILIGHT ZONE, AMC440547 VERDE COMBINATION, AMC440548 YELLOW BREAST, AMC440549 **GOLDEN BELT, AMC440552 GOLDEN TURKEY, AMC440553 BULL CANYON, AMC441034** APEX, AMC441153 **GREEN STREAK, AMC441154** TALLEY, AMC441155 **BLACK MOUNTAIN, AMC442189** CARMELITA, AMC442190 FOUR PEAKS, AMC442191 FOUR PEAKS EXT, AMC442192 **GREAT BEAR, AMC442193** JASPER, AMC442194 AGATE AND PALM, AMC443322 ALASKAN, AMC443323 ARRASTRA, AMC443324 ARRASTRA, AMC443325 COPPER QUEEN, AMC443326 PLAMOSA, AMC443330 **TEXAS QUEEN, AMC443331** AMBASSADOR, AMC443510 RADIO, AMC443511 UNITED STATES, AMC443512 CARMELITA 1, AMC444671 CARMELITA 2, AMC444672

Thank you for your time and efforts.

Sincerely,

GRE Accounting 385-218-2138 accounting@goldrushexpeditions.com www.goldrushexpeditions.com MASSATE OFFICE

PHOENIX. ARIZONA

2091 E Murray Holladay Rd. Ste. 22E, Salt Lake City. UT, 84117

EXPEDITIONS

CONVER	SATION RECORD	тіме 0930	DATE 06/26/2017		
TYPE	VISIT CONFERENCE TELEPHONE	INCOMING _X_OUTGOING		LOCATION OF VISIT/CONFERENCE	
NAME OF PERSO CONTACT WITH RICHARD SLAC			ORGANIZATI BUREAU,ETC.)	ON (OFFICE, DEPT ,	TELEPHONE NO. 619-992-4487
SUBJECT:			l		

Address entered incorrectly into LR2000 AMC440542

SUMMARY:

Contacted Mr Slack and he verified that the PO Box number was transposed and the city was incorrect. Checked the quit claim deed and the correct city was not entered in LR2000 when transfer was processed. I updated LR2000 with the updated PO Box number and entered the correct city.

ACTION REQUIRED:

NAME OF PERSON DOCUMENTING CONVERSATION	SIGNATURE	DATE
ROBERT MATTSON	Roland mattion	6/26/M
ACTION TAKEN:	·	

SIGNATURE	TITLE	DATE



12/9/2016

AUSK

GRE, Inc. 2091 E. Murray Holladay Road Suite #22E SLC, UT 84117

ARIZONA BLM

Re: TWENTY FOUR Notice of Location(s)

Dear ARIZONA BLM Cashier,

Please find enclosed TWENTY FOUR Notice of location (s) for filing. I understand there is a fee for recording each of these documents. I have enclosed a check for the fees. Please apply the appropriate amount owed for filing fees and send a receipt with the recorded documents.


I have also enclosed a postage paid envelope for the document(s) to be returned.

Thank you for your time and efforts.

Sincerely,

5

GRE Accounting 385-218-2138 accounting@goldrushexpeditions.com www.goldrushexpeditions.com



сn

26

NOTICE!!

These documents have been scanned!

Do not place un-scanned documents beneath this notice!

Do not remove this notice from this file!

GPO Jacket No. 560-102 Print Order 61540 Rise Business Services, LLC Job=AZ15 5/1/2019

Box Number= AZ15012

Claim Begin-End: AMC440526-AMC440549

6 Location Notices-Amendments and Supporting Documents



AZ15012-4 AMC440519-AMC441162

MINING CLAIM S	TATUS REPORT
Data Entered: 12/27/16 Rupm	MTP Checked By: 12/27 (16 Rpm GEO Checked By: 12/27 (16 Rpm
LEAD SERIAL NUMBER: AMC 440526	thru AMC 440549
NUMBER OF CLAIMS & TYPE:	CHARGES:
24 LODE	Processing Fee @ $$20 = 480.00
PLACER	Location Fee @ \$37 = _\$
ASSOCIATION PLACER	Maintenance Fee @ \$155 = _\$ <u>3720</u> . 00
MILL SITE	Add'l Maint Fee for Assoc Placer = \$
TUNNEL SITE	SUBTOTAL \$ 5088.00
TOTAL ACREAGE:	Other Fees _\$
(Placer Only)	Other Fees \$
NUMBER OF LOCATORS:	TOTAL \$ 5088.00
DOCUMENTS RECEIVED VIA : Over-the-Counter [] Ma	il [] TIMELY FILED: Yes [No []
$\begin{array}{c c} T & \mathcal{L} \mathcal{A} \\ T & \mathcal{S} \mathcal{A} \\ T & \mathcal{S} \mathcal{A} \\ T & \mathcal{S} \mathcal{A} \\ \end{array} \\ \begin{array}{c} R \\ R \\ \mathcal{L} \mathcal{A} \\ W \\ \end{array} \\ \begin{array}{c} S E \\ S E \\ \end{array} \\ \end{array}$	C <u>18</u> C <u>3</u> C <u>27</u> C <u>2</u> C <u>2</u> C <u>12</u> SUBJ TO PL 359: Yes [] No []
SPLIT ESTATE: N/A [] SX [] PX [] OTHER [SRHA [] Was proper Notice filed if located	Statumy
RECONVEYED MINERALS ON BLM LAND REQUIRE OPENING Open to Entry On N/A [
COMMENTS/STATUS: VOID [] PARTIALLY VOID [] OTHER [X] TQUR4F SEC	PVT MINERALS [] WITHDRAWN LANDS [] 31 TANK 17W Sec. #91
TUNDIN SOC 21 IT ISAL & ZES	Sec. 7 [18.8 p. 23 [Sec. 3]
TIGN RISW Sec. ID/T. IGN RODW S	PC 17 24, 25/ TZIN R 20W Sec. 33/
TZONKISWSEC, 24/ TZZN RITWSEC.	8/ T23N RITW Sec. 33/ TZON RZIWSELY
TZTALKZIW SEC33/TIS RIFE SCC	20/TOSRIUN Sec. 15/TZISRISESCO
[] Claimant acknowledges that portions of the following claim(s) site(s) may be void or voidable.
Printed Name of Claimant	Signature of Claimant
**************************************	JDICATION***************
DATE 1/13/2017	\bigcirc
	7

LOCATION NOTICE FOR LODE MINING CLAIM				
NOTICE IS HEREBY GIVEN that the <u>Big Spar</u>		РН	2011	EL M
lode mining claim has been located by	BLM Date	OEM	DEC	
GRE INCwhose current mailing	Stamp	IX. /	Ē	
address is 2091 E Murray Holladay Road Suite 22E, SLC, UT 84117.		ARIZ	υ	
The general course of this claim is <u>East TO West</u> and it is		VNO	l: 2	OFFIC
situated in <u>Mohave</u> County, Arizona. This claim is <u>1500</u> feet in le	ength and 600	feet in	width.	

The <u>Big Spar</u> Lode Mining Claim is located pursuant to 43 C.F.R. 3832.12 (b), and described by metes and bounds, including a description of the tie to an official survey monument as follows: <u>Beginning at Northeast corner #1, thence 600 feet South at 180° to Southeast corner #2, thence 1500 feet West at 270° to Southwest corner #3, thence 600 feet North at 0°, to Northwest corner #4, thence 1500 feet East at 90° back to Northeast corner #1, place of beginning.</u>

Tie Point: Beginning at T<u>26N</u> R<u>21W</u> survey monument for corner of sections 3, 4, 9, 10 thence North 15° 27 minutes 2 seconds West a distance of 2,741 feet to claim corner #1.

The location monument on which this notice is posted is situated within Section <u>4</u>, Township <u>26N</u>, Range <u>21W</u>, Gila Salt River Base and Meridian, Arizona and this claim encompasses portions

of the following quarter section (s), section (s), Township (s) and Range (s) <u>SE ¼ OF SECTION 4 T26N</u> R21W

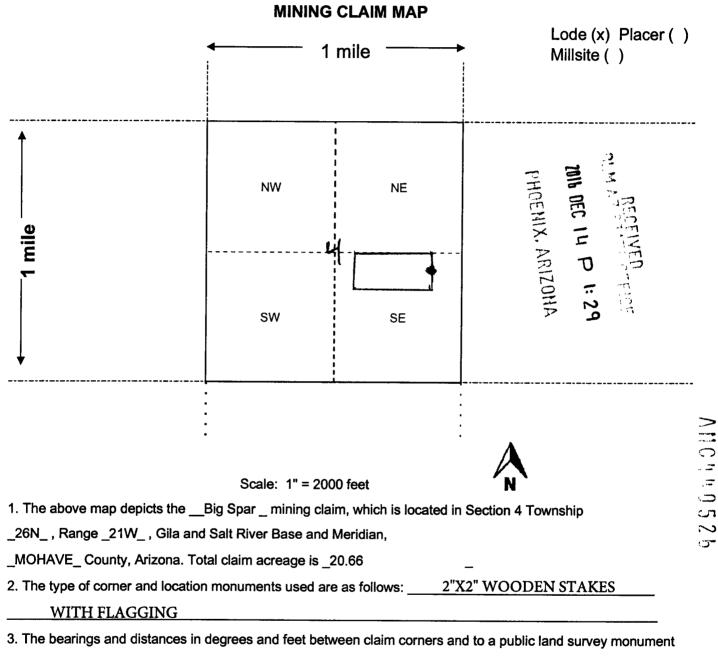
Gila and Salt River Meridian, Arizona.

This Notice of Location has been written to capture mineral rights within its boundaries, only on open and locatable ground. In the case that some or parts of the claim boundaries overlap private or patented land it is understood that no rights or ownership is implied or assumed in relation to that portion of the claim. In the case that any part of this claim boundary may overlap another, pre-existing claim, it is understood that no rights or ownership is implied to that portion of the claim. In the case that some or parts of the claim boundary may overlap another, pre-existing claim, it is understood that no rights or ownership is implied or assumed in relation to that portion of the claim. Any overlap or overstaking that has occurred is solely due to standard sizing of claims and there is no claim or ownership implied or assumed.

DATED AND POSTED on the ground this 23rd day of October, 2016.

LOCATOR (s)

Crystal Sutton (agent for GRE Inc)



are as depicted on the map.

4. If the claim is a placer or millsite claim with exterior limits conforming to legal subdivisions of the public survey, provide a legal description of the claim _____

LOCATION NOTICE FOR LODE MINING CLAIM NOTICE IS HEREBY GIVEN that the <u>Brooklyn</u> lode mining claim has been located by	BLM Date	PHOEWIX.	2016 DEC 1	REC	
<u>GRE INC</u> whose current mailing address is <u>2091 E Murray Holladay Road Suite 22E, SLC, UT 84117</u> . The general course of this claim is <u>WNW TO ESE</u> and it is	Stamp	ARIZOHA	1 D I: 31	IVED	
situated in <u>Yavapai</u> County, Arizona. This claim is <u>1500</u> feet in la	ength and	600	feet in wi	dth.	

The <u>Brooklyn</u> Lode Mining Claim is located pursuant to 43 C.F.R. 3832.12 (b), and described by metes and bounds, including a description of the tie to an official survey monument as follows: <u>Beginning at North corner #1, thence 1500 feet ESE at 110° to East corner #2, thence 600 feet SSW at 200° to South corner #3, thence 1500 feet WNW at 290°, to West corner #4, thence 600 feet NNE at 20° back to North corner #1, place of beginning.</u>

Tie Point: Beginning at T<u>9HN</u> R<u>4E</u> survey monument for SW corner of sections 31 thence North 57° 18 minutes 2 seconds East a distance of 2,913 feet to claim corner #1.

The location monument on which this notice is posted is situated within Section <u>31</u>, Township <u>9HN</u>, Range <u>4E</u>, Gila Salt River Base and Meridian, Arizona and this claim encompasses portions

of the following quarter section (s), section (s), Township (s) and Range (s) <u>SE ¼ & SW ¼ OF SECTION</u> 31 T9HN R4E


Gila and Salt River Meridian, Arizona.

This Notice of Location has been written to capture mineral rights within its boundaries, only on open and locatable ground. In the case that some or parts of the claim boundaries overlap private or patented land it is understood that no rights or ownership is implied or assumed in relation to that portion of the claim. In the case that any part of this claim boundary may overlap another, pre-existing claim, it is understood that no rights or ownership is implied to that portion of the claim. In the case ownership is implied or assumed in relation to that portion of the claim boundary may overlap another, pre-existing claim, it is understood that no rights or ownership is implied or assumed in relation to that portion of the claim. Any overlap or overstaking that has occurred is solely due to standard sizing of claims and there is no claim or ownership implied or assumed.

DATED AND POSTED on the groups this 24 day of OCTOBER, 2016.

LOCATOR (s)

Crystal Sutton (agent for GRE Inc)



		5	20	[2]	
LOCATION NOTICE FOR LODE MINING CLAIM	BLM ARIZONA Date Stamp	OENIX.	OENIX.	IF DEC 1 r	H S RECEI
lode mining claim has been located by		NRIZO	σ	ļγ <u>ē</u> p	
GRE INC whose current mailing	Stamp	ONA	1: 28	نا تا ت	
address is 2091 E Murray Holladay Road Suite 22E, SLC, UT 84117.			~		
The general course of this claim is <u>EAST TO WEST</u> and it is					

situated in <u>La Paz</u>County, Arizona. This claim is <u>1500</u> feet in length and <u>600</u> feet in width.

The <u>Cobrita Verde Extension</u> Lode Mining Claim is located pursuant to 43 C.F.R. 3832.12 (b), and described by metes and bounds, including a description of the tie to an official survey monument as follows: <u>Beginning at Northeast corner #1, thence 600 feet south at 180° to Southeast corner #2, thence 1500 feet west at 270° to Southwest corner #3, thence 600 feet north at 0°, to Northwest corner #4, thence 1500 feet east at 90° back to Northeast corner #1, place of beginning.</u>

Tie Point: Beginning at T<u>6N</u> R<u>14W</u> survey monument for corner of sections 1, 2, thence South 7° 34 minutes 18 seconds East a distance of 2,796 feet to claim corner #1.

The location monument on which this notice is posted is situated within Section <u>2</u>, Township <u>6N</u>, Range <u>14W</u>, Gila Salt River Base and Meridian, Arizona and this claim encompasses portions

of the following quarter section (s), section (s), Township (s) and Range (s) <u>SE ¼ OF SECTION 2 & SW</u> <u>¼ OF SECTION 1 T6N</u> R14W

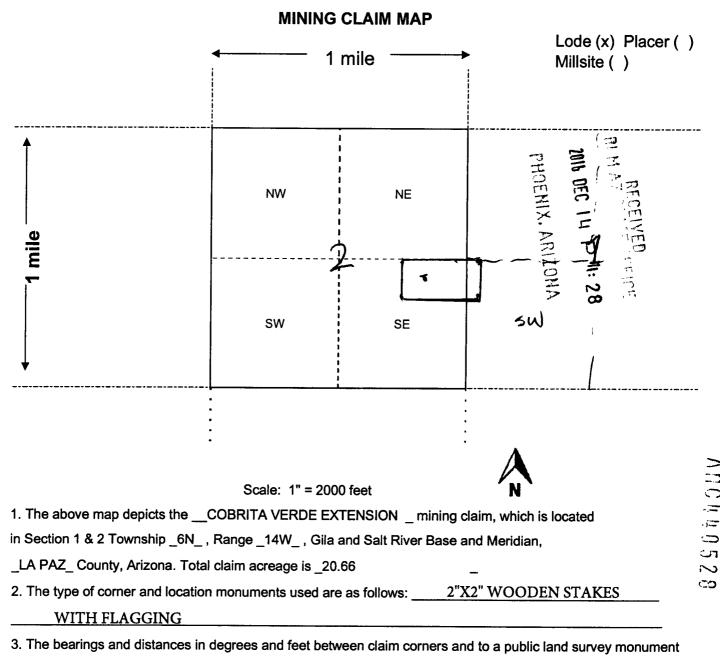
Gila and Salt River Meridian, Arizona.

This Notice of Location has been written to capture mineral rights within its boundaries, only on open and locatable ground. In the case that some or parts of the claim boundaries overlap private or patented land it is understood that no rights or ownership is implied or assumed in relation to that portion of the claim. In the case that any part of this claim boundary may overlap another, pre-existing claim, it is understood that no rights or ownership is implied to that portion of the claim. Any overlap or overstaking that has occurred is solely due to standard sizing of claims and there is no claim or ownership implied or assumed.

DATED AND POSTED on the ground this 21st day of October, 2016.

LOCATOR (s)

Crystal Sutton (agent for GRE Inc)



are as depicted on the map.

٠,

4. If the claim is a placer or millsite claim with exterior limits conforming to legal subdivisions of the public survey, provide a legal description of the claim _____

LOCATION NOTICE FOR LODE MINING CLAIM		P 110	2015	
NOTICE IS HEREBY GIVEN that the <u>Cupa de Oro</u>		OEN	9 DEC	
lode mining claim has been located by	BLM Date	ENIX.		
GRE INCwhose current mailing	Stamp	ARIZ	υ	VED
address is 2091 E Murray Holladay Road Suite 22E, SLC, UT 84117.		OHA	. ω	<u>.</u>
The general course of this claim is <u>SW TO NE</u> and it is		-	0	19
situated in Lo Box. County Advance This state to 4500 county to				

situated in <u>La Paz</u>County, Arizona. This claim is <u>1500</u>feet in length and <u>600</u>feet in width.

The <u>Cupa de Oro</u> Lode Mining Claim is located pursuant to 43 C.F.R. 3832.12 (b), and described by metes and bounds, including a description of the tie to an official survey monument as follows: <u>Beginning at North corner #1, thence 600 feet SE at 135° to East corner #2, thence 1500 feet SW at 225° to South corner #3, thence 600 feet NW at 315°, to West corner #4, thence 1500 feet NE at 45° back to North corner #1, place of beginning.</u>

Tie Point: Beginning at T<u>5N</u> R<u>14W</u> survey monument for corner of sections 27, 28, 33, 34 thence North 50° 41 minutes 8 seconds East a distance of 2,502 feet to claim corner #1.

The location monument on which this notice is posted is situated within Section <u>27</u>, Township <u>5N</u>, Range <u>14W</u>, Gila Salt River Base and Meridian, Arizona and this claim encompasses portions

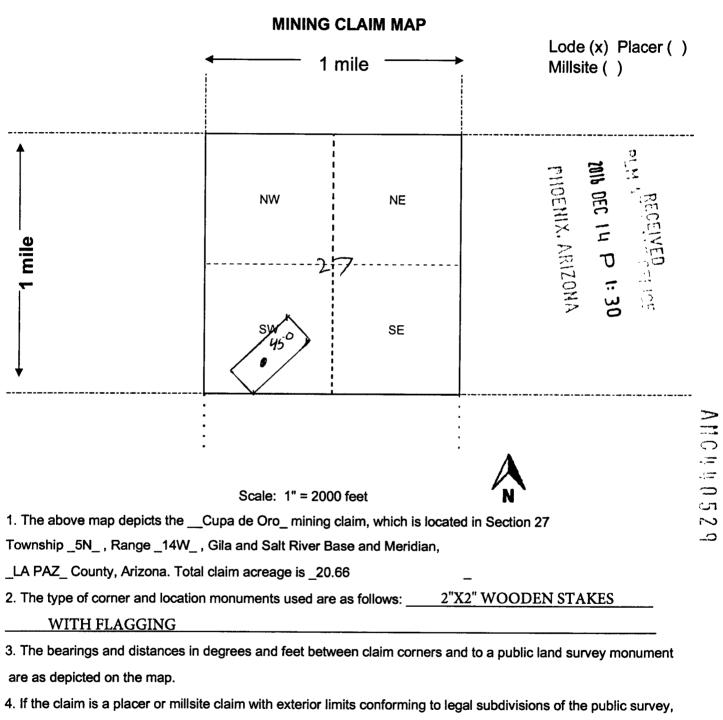
of the following quarter section (s), section (s), Township (s) and Range (s) <u>SW ¼ OF SECTION 27 T5N</u> R14W

Gila and Salt River Meridian, Arizona.

This Notice of Location has been written to capture mineral rights within its boundaries, only on open and locatable ground. In the case that some or parts of the claim boundaries overlap private or patented land it is understood that no rights or ownership is implied or assumed in relation to that portion of the claim. In the case that any part of this claim boundary may overlap another, pre-existing claim, it is understood that no rights or ownership is implied to that portion of the claim. Any overlap or overstaking that has occurred is solely due to standard siging of claims and there is no claim or ownership implied or assumed.

DATED AND POSTED on the ground this 24 day of OCTOBER, 2016.

LOCATOR (s) Crystal Sutton (agent for GRE Inc)



provide a legal description of the claim

This form is available from the Arizona Geology Survey and may be reproduced.

LOCATION NOTICE FOR LODE MINING CLAIM NOTICE IS HEREBY GIVEN that the Iode mining claim has been located by GRE INC	BLM Date Stamp	PHOENIX, ARIZO	2016 DEC 14 P	BLM AT A LED	
GRE INCwhose current mailing address is 2091 E Murray Holladay Road Suite 22E, SLC, UT 84117.	Stamp	IZONA	0 I: 30		
The general course of this claim is <u>West TO East</u> and it is					
situated in Cochise County Arizona This claim is 1500 feeting	المعرم والإسرام	000 5	4 !		

situated in <u>Cochise</u> County, Arizona. This claim is <u>1500</u> feet in length and <u>600</u> feet in width.

The <u>Dragoon</u> Lode Mining Claim is located pursuant to 43 C.F.R. 3832.12 (b), and described by metes and bounds, including a description of the tie to an official survey monument as follows: <u>Beginning at Northeast corner #1, thence 600 feet South at 180° to Southeast corner #2, thence 1500 feet West at 270° to Southwest corner #3, thence 600 feet North at 0°, to Northwest corner #4, thence 1500 feet East at 90° back to Northeast corner #1, place of beginning.</u>

Tie Point: Beginning at T<u>18S</u> R<u>23E</u> survey monument for corner of sections 1, 2, 11, 12 thence North 75° 54 minutes 38 seconds West a distance of 5,538 feet to claim corner #1.

The location monument on which this notice is posted is situated within Section <u>3</u>, Township <u>18S</u>, Range <u>23E</u>, Gila Salt River Base and Meridian, Arizona and this claim encompasses portions

of the following quarter section (s), section (s), Township (s) and Range (s) <u>SE ¼ OF SECTION 3 & SW</u> <u>¼ OF SECTION 2 T18S</u> <u>R23E</u>

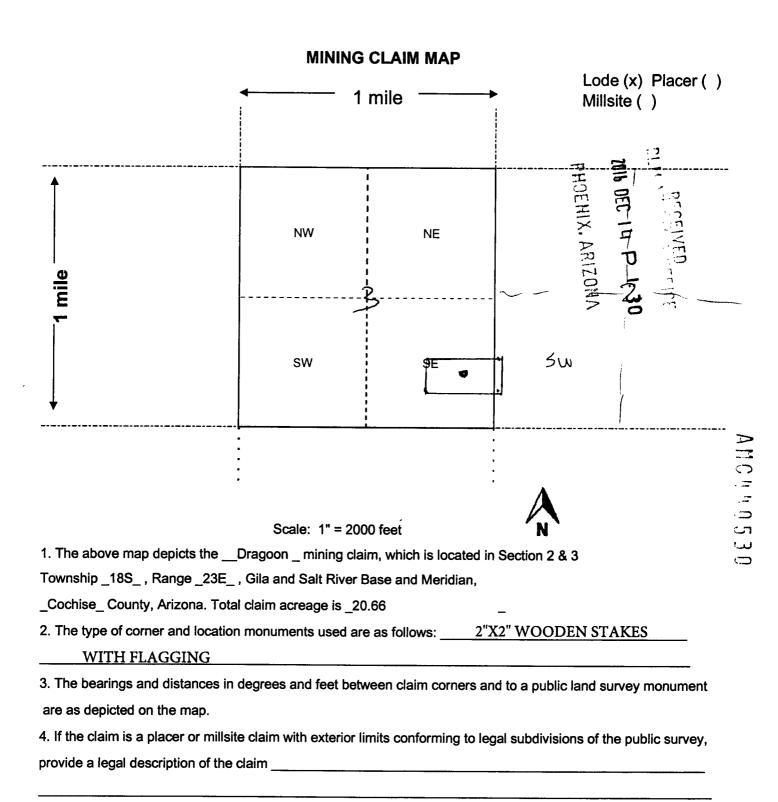
Gila and Salt River Meridian, Arizona.

This Notice of Location has been written to capture mineral rights within its boundaries, only on open and locatable ground. In the case that some or parts of the claim boundaries overlap private or patented land it is understood that no rights or ownership is implied or assumed in relation to that portion of the claim. In the case that any part of this claim boundary may overlap another, pre-existing claim, it is understood that no rights or ownership is implied to that portion of the claim. In the case ownership is implied or assumed in relation to that portion of the rights or ownership is implied or assumed in relation to that portion of the claim. In the case ownership is implied or assumed in relation to that portion of the claim. Any overlap or overstaking that has occurred is solely due to standard sizing of claims and there is no claim or ownership implied or assumed.

DATED AND POSTED on the ground this 24 day of OCTOBER, 2016.

LOCATOR (s)

Crystal Sutton (agent for GRE inc)



LOCATION NOTICE FOR LODE MINING CLAIM		РЦМ 2016 РНО
NOTICE IS HEREBY GIVEN that the <u>General Patton</u>	DIAA	DENIX.
lode mining claim has been located by	BLM Date	
GRE INC whose current mailing	Stamp	ARIZOHA
address is 2091 E Murray Holladay Road Suite 22E, SLC, UT 84117.		0HA
The general course of this claim is <u>North TO South</u> and it is		La m
situated in <u>La Paz</u> County, Arizona. This claim is <u>1500</u> feet in la	ength and	600 feet in width.

The <u>General Patton</u> Lode Mining Claim is located pursuant to 43 C.F.R. 3832.12 (b), and described by metes and bounds, including a description of the tie to an official survey monument as follows: <u>Beginning at Northeast corner #1, thence 1500 feet South at 180° to Southeast corner #2, thence 600 feet West at 270° to Southwest corner #3, thence 1500 feet North at 0°, to Northwest corner #4, thence 600 feet East at 90° back to Northeast corner #1, place of beginning.</u>

Tie Point: Beginning at T<u>5N</u> R<u>13W</u> survey monument for corner of sections 33, 34 thence South 74° 41 minutes 55 seconds East a distance of 10,900 feet to claim corner #1.

The location monument on which this notice is posted is situated within Section <u>3</u>, Township <u>4N</u>, Range <u>13W</u>, Gila Salt River Base and Meridian, Arizona and this claim encompasses portions

of the following quarter section (s), section (s), Township (s) and Range (s) <u>SE ¼ OF SECTION 3 T4N</u> <u>R13W & SW ¼ OF SECTION 2 T4N</u> R13W

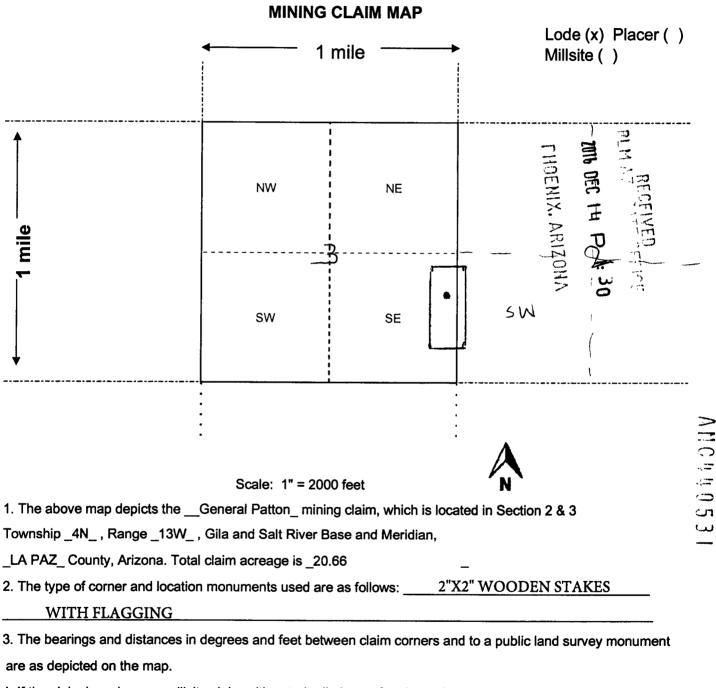
Gila and Salt River Meridian, Arizona.

This Notice of Location has been written to capture mineral rights within its boundaries, only on open and locatable ground. In the case that some or parts of the claim boundaries overlap private or patented land it is understood that no rights or ownership is implied or assumed in relation to that portion of the claim. In the case that any part of this claim boundary may overlap another, pre-existing claim, it is understood that no rights or ownership is implied to that portion of the claim. Any overlap or overstaking that has occurred is solely due to standard sizing of claims and there is no claim or ownership implied or assumed.

DATED AND POSTED on the ground this 23 day of OCTOBER, 2016.

LOCATOR (s)

Crystal Sutton (agent for GRE Inc)



4. If the claim is a placer or millsite claim with exterior limits conforming to legal subdivisions of the public survey, provide a legal description of the claim ______

LOCATION NOTICE FOR LODE MINING CLAIM NOTICE IS HEREBY GIVEN that theGIBSON EXTENSION_ lode mining claim has been located by GRE INCwhose current mailing address is 2091 E Murray Holladay Road Suite 22E, SLC, UT 84117. The general course of this claim is _SOUTHWEST TO NORTHEAST	BLM Date Stamp	PHOENIX, ARIZONA	2016 DEC 14 P 1: 31	PLM AT STATED
--	----------------------	------------------	---------------------	---------------

situated in <u>GILA</u> County, Arizona. This claim is <u>1500</u> feet in length and <u>600</u> feet in width.

The <u>GIBSON EXTENSION</u> Lode Mining Claim is located pursuant to 43 C.F.R. 3832.12 (b), and described by metes and bounds, including a description of the tie to an official survey monument as follows: <u>Beginning at NORTH corner #1, thence 600 feet SOUTHEAST at 135° to EAST corner #2, thence 1500 feet SOUTHWEST at 225° to SOUTH corner #3, thence 600 feet NORTHWEST at 315°, to WEST corner #4, thence 1500 feet NORTHEAST at 45° back to NORTH corner #1, place of beginning.</u>

Tie Point: Beginning at T<u>1S</u> R<u>14E</u> survey monument for corner of sections 21, 22, 27, 28 thence NORTH 47° 41 minutes 26 seconds WEST a distance of 6,372 feet to claim corner #1.

The location monument on which this notice is posted is situated within Section <u>20</u>, Township <u>1S</u>, Range <u>14E</u>, Gila Salt River Base and Meridian, Arizona and this claim encompasses portions

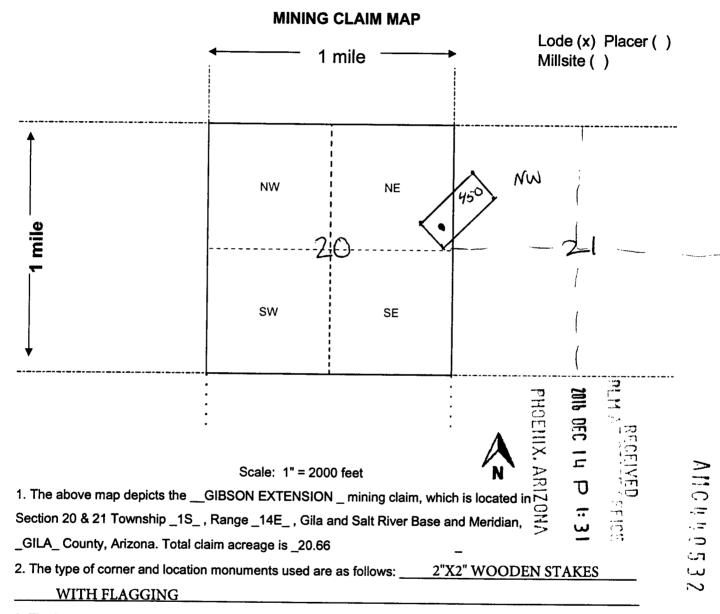
of the following quarter section (s), section (s), Township (s) and Range (s) <u>NW ¼ OF SECTION 21, NE</u> <u>¼ OF SECTION 20 T1S R14E</u>

Gila and Salt River Meridian, Arizona.

This Notice of Location has been written to capture mineral rights within its boundaries, only on open and locatable ground. In the case that some or parts of the claim boundaries overlap private or patented land it is understood that no rights or ownership is implied or assumed in relation to that portion of the claim. In the case that any part of this claim boundary may overlap another, pre-existing claim, it is understood that no rights or ownership is implied to that portion of the claim. Any overlap or overstaking that has occurred is solely due to standard sizing of claims and there is no claim or ownership implied or assumed.

DATED AND POSTED on the ground this 24 day of OCTOBER, 2016.

LOCATOR (s) Crystal Sutton (agent for GRE Inc)



3. The bearings and distances in degrees and feet between claim corners and to a public land survey monument are as depicted on the map.

4. If the claim is a placer or millsite claim with exterior limits conforming to legal subdivisions of the public survey, provide a legal description of the claim _____

Form MCF100a Revised July 2014

This form is available from the Arizona Geology Survey and may be reproduced.

LOCATION NOTICE FOR LODE MINING CLAIM				_
NOTICE IS HEREBY GIVEN that the <u>Hilltop</u>		CHS	2016	2
lode mining claim has been located by	BLM Date	IOENIX.	DEC	REC
GRE INCwhose current mailing	Stamp	•	Ц	-EV
address is 2091 E Murray Holladay Road Suite 22E, SLC, UT 84117.		ARIZO	ס 	ר <u>ה</u> היים די
The general course of this claim is <u>East TO West</u> and it is		VNO	30	10
situated in <u>La Paz</u> County, Arizona. This claim is <u>1500</u> feet in la	ength and	600 fee	t in wid	th.

The <u>Hilltop</u> Lode Mining Claim is located pursuant to 43 C.F.R. 3832.12 (b), and described by metes and bounds, including a description of the tie to an official survey monument as follows: <u>Beginning at southeast corner #1, thence 1500 feet west at 270° to southwest corner #2, thence 600 feet north at 0° to northwest corner #3, thence 1500 feet east at 90°, to northeast corner #4, thence 600 feet south at 180° back to southeast corner #1, place of beginning.</u>

Tie Point: Beginning at T<u>3N</u> R<u>13W</u> survey monument for corner of sections 7, 8, 17, 18 thence South 0° 9 minutes 58 seconds East a distance of 1,259 feet to claim corner #1.

The location monument on which this notice is posted is situated within Section <u>18</u>, Township <u>3N</u>, Range <u>13W</u>, Gila Salt River Base and Meridian, Arizona and this claim encompasses portions

of the following quarter section (s), section (s), Township (s) and Range (s) <u>NE ¼ of SECTION 18 T3N</u> R13W

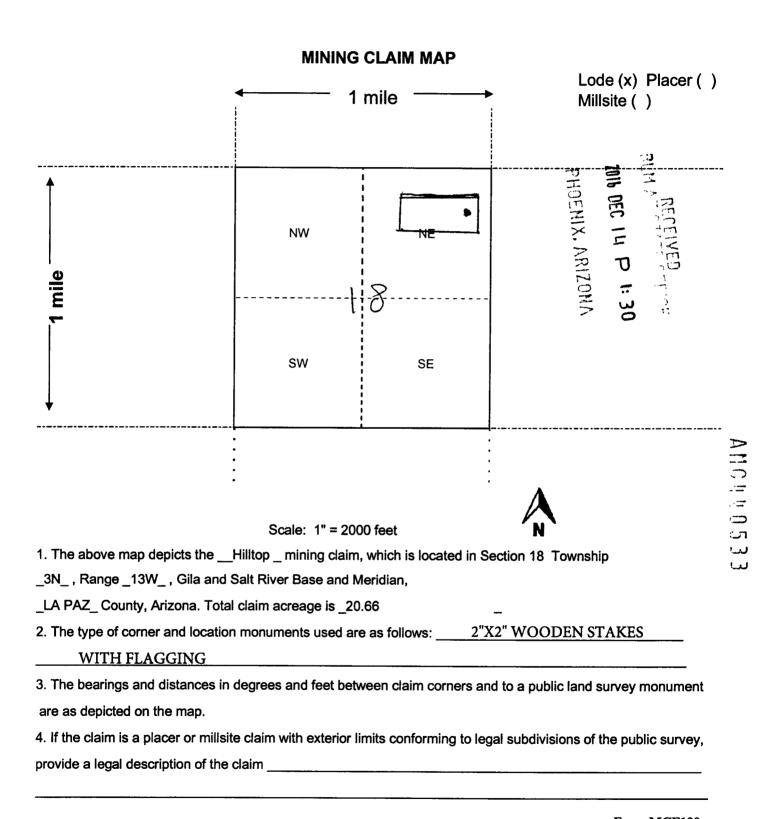
Gila and Salt River Meridian, Arizona.

This Notice of Location has been written to capture mineral rights within its boundaries, only on open and locatable ground. In the case that some or parts of the claim boundaries overlap private or patented land it is understood that no rights or ownership is implied or assumed in relation to that portion of the claim. In the case that any part of this claim boundary may overlap another, pre-existing claim, it is understood that no rights or ownership is implied to that portion of the claim. Any overlap or overstaking that has occurred is solely due to standard sizing of claims and there is no claim or ownership implied or assumed.

DATED AND POSTED on the ground this 22nd day of October, 2016.

LOCATOR (s)

Crystal Sutton (agent for GRE Inc)



LOCATION NOTICE FOR LODE MINING CLAIM		وب	7	<u>e</u>	
NOTICE IS HEREBY GIVEN that the HOSEY		HOE	0 910		
lode mining claim has been located by	BLM Date	EHIX.	DEC I	RECEIVI	
GRE INC whose current mailing	Stamp	ARIZ		. , , , , , , , ,	
address is 2091 E Murray Holladay Road Suite 22E, SLC, UT 84117.		ZOHV			
The general course of this claim is <u>NORTH TO SOUTH</u> and it is		>	31	· · · · · · · · · · · · · · · · · · ·	
situated in SANTA CRUZ County Arizona This dains in 4500	f		000		

situated in <u>SANTA CRUZ</u>County, Arizona. This claim is <u>1500</u> feet in length and <u>600</u> feet in width.

The <u>HOSEY</u> Lode Mining Claim is located pursuant to 43 C.F.R. 3832.12 (b), and described by metes and bounds, including a description of the tie to an official survey monument as follows: <u>Beginning at</u> <u>Northeast corner #1, thence 1500 feet south at 180° to Southeast corner #2, thence 600 feet west at 270°</u> to Southwest corner #3, thence 1500 feet north at 0°, to NORTHWEST corner #4, thence 600 feet east at <u>90° back to Northeast corner #1, place of beginning.</u>

Tie Point: Beginning at T<u>21S</u> R<u>15E</u> survey monument for corner of sections 4, 5, 8, 9 thence South 88° 12 minutes 8 seconds WEST a distance of 5,975 feet to claim corner #1.

The location monument on which this notice is posted is situated within Section <u>7</u>, Township <u>21S</u>, Range <u>15E</u>, Gila Salt River Base and Meridian, Arizona and this claim encompasses portions

of the following quarter section (s), section (s), Township (s) and Range (s) <u>NE ¼ OF SECTION 7 T21S</u> <u>R15E</u>


Gila and Salt River Meridian, Arizona.

This Notice of Location has been written to capture mineral rights within its boundaries, only on open and locatable ground. In the case that some or parts of the claim boundaries overlap private or patented land it is understood that no rights or ownership is implied or assumed in relation to that portion of the claim. In the case that any part of this claim boundary may overlap another, pre-existing claim, it is understood that no rights or ownership is implied to that portion of the claim. Any overlap or overstaking that has occurred is solely due to standard sizing of claims and there is no claim or ownership implied or assumed.

DATED AND POSTED on the ground this 24 day of OCTOBER, 2016.

LOCATOR (s)

Crystal Sutton (agent for GRE Inc)



Form MCF100a Revised July 2014

This form is available from the Arizona Geology Survey and may be reproduced.

All Chill 0 5 3

LOCATION NOTICE FOR LODE MINING CLAIM		1 T	701	
NOTICE IS HEREBY GIVEN that the <u>IXL</u>	0.11	IDEHI	6 DEC	
lode mining claim has been located by	BLM Date	₩X.	113	RECEIV
GRE INCwhose current mailing	Stamp	ARI	D	VEN
address is 2091 E Murray Holladay Road Suite 22E, SLC, UT 84117.		ZOHA	1: 2	
The general course of this claim is <u>NW TO SE</u> and it is		معريف <u>ة</u>	م	,

situated in <u>Mohave</u> County, Arizona. This claim is <u>1500</u> feet in length and <u>600</u> feet in width.

The <u>IXL</u> Lode Mining Claim is located pursuant to 43 C.F.R. 3832.12 (b), and described by metes and bounds, including a description of the tie to an official survey monument as follows: <u>Beginning at North corner #1, thence 1500 feet SE at 135° to East corner #2, thence 600 feet SW at 225° to South corner #3, thence 1500 feet NW at 315°, to West corner #4, thence 600 feet NE at 45° back to North corner #1, place of beginning.</u>

Tie Point: Beginning at T<u>23N</u> R<u>17W</u> survey monument for corner of sections 26, 27, 34, 35 thence South 55° 32 minutes 0 seconds West a distance of 7,298 feet to claim corner #1.

The location monument on which this notice is posted is situated within Section <u>33</u>, Township <u>23N</u>, Range <u>17W</u>, Gila Salt River Base and Meridian, Arizona and this claim encompasses portions

of the following quarter section (s), section (s), Township (s) and Range (s) <u>SE ¼ OF SECTION 33 T23N</u> R17W & SW ¼ OF SECTION 34 T23N R17W & NW ¼ OF SECTION 3 T22N R17W

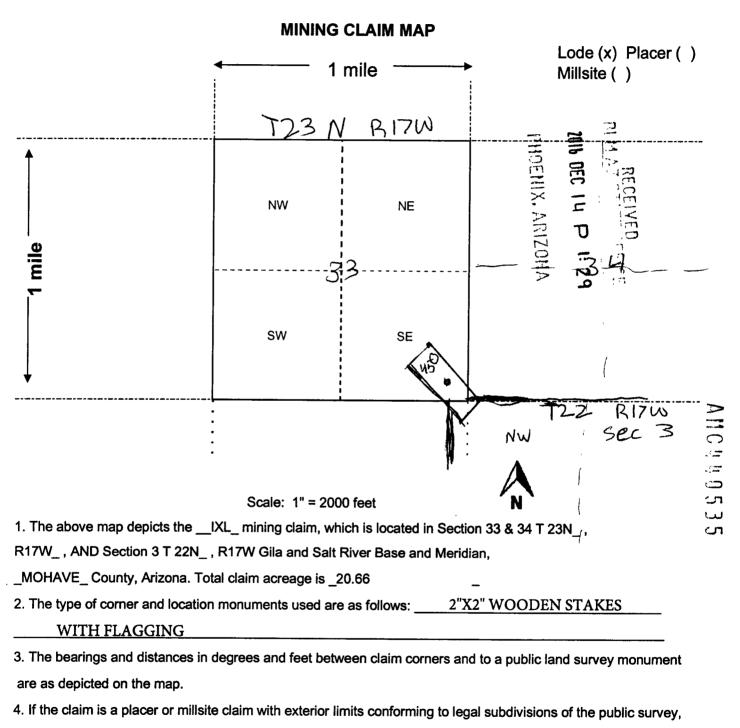
Gila and Salt River Meridian, Arizona.

This Notice of Location has been written to capture mineral rights within its boundaries, only on open and locatable ground. In the case that some or parts of the claim boundaries overlap private or patented land it is understood that no rights or ownership is implied or assumed in relation to that portion of the claim. In the case that any part of this claim boundary may overlap another, pre-existing claim, it is understood that no rights or ownership is implied to that portion of the claim. Any overlap or overstaking that has occurred is solely due to standard sizing of claims and there is no claim or ownership implied or assumed.

DATED AND POSTED on the ground this 23 day of OCTOBER, 2016.

LOCATOR (s)

Crystal Sutton (agent for GRE Inc)



provide a legal description of the claim

LOCATION NOTICE FOR LODE MINING CLAIM			
NOTICE IS HEREBY GIVEN that the <u>JIMMIE</u>	вим РНО	2016	
lode mining claim has been located by	Date =	DEC	120
GRE INCwhose current mailing	Stamp 🔀		RECEIVED
address is 2091 E Murray Holladay Road Suite 22E, SLC, UT 84117.	ARIZO	ס	- je
The general course of this claim is <u>WEST TO EAST</u> and it is	VNO	: 3 3	T T
situated in <u>MARICOPA</u> County, Arizona. This claim is 1500	feet in length and	600 f	eet in

width.

The <u>JIMMIE</u> Lode Mining Claim is located pursuant to 43 C.F.R. 3832.12 (b), and described by metes and bounds, including a description of the tie to an official survey monument as follows: <u>Beginning at Northeast corner #1, thence 600 feet south at 180° to Southeast corner #2, thence 1500 feet west at 270° to Southwest corner #3, thence 600 feet north at 0°, to Northwest corner #4, thence 1500 feet east at 90° back to Northeast corner #1, place of beginning.</u>

Tie Point: Beginning at T<u>5N</u> R<u>6W</u> survey monument for corner of sections 1, 12 thence South 0° 0 minutes 0 seconds West a distance of 715 feet to claim corner #1.

The location monument on which this notice is posted is situated within Section <u>12</u>, Township <u>5N</u>, Range <u>6W</u>, Gila Salt River Base and Meridian, Arizona and this claim encompasses portions

of the following quarter section (s), section (s), Township (s) and Range (s) <u>NE ¼ OF SECTION 12 T5N</u> <u>R6W</u>

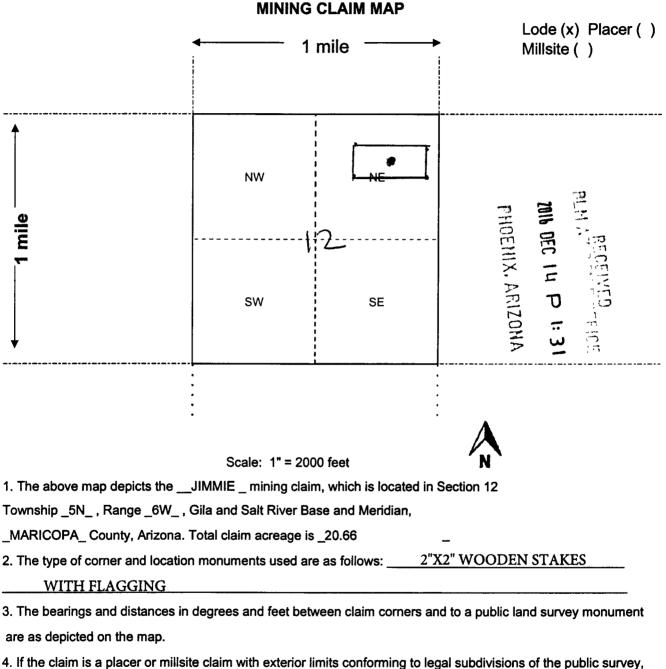
Gila and Salt River Meridian, Arizona.

This Notice of Location has been written to capture mineral rights within its boundaries, only on open and locatable ground. In the case that some or parts of the claim boundaries overlap private or patented land it is understood that no rights or ownership is implied or assumed in relation to that portion of the claim. In the case that any part of this claim boundary may overlap another, pre-existing claim, it is understood that no rights or ownership is implied to that portion of the claim. Any overlap or overstaking that has occurred is solely due to standard sizing of claims and there is no claim or ownership implied or assumed.

DATED AND POSTED on the ground this 24 day of OCTOBER, 2016.

LOCATOR (s)

Crystal Sutton (agent for GRE Inc)



Form MCF100a Revised July 2014 This form is available from the Arizona Geology Survey and may be reproduced.

LOCATION NOTICE FOR LODE MINING CLAIM				
NOTICE IS HEREBY GIVEN that the <u>Liberty</u>	DIAA			
lode mining claim has been located by	BLM Date	2	7	PLM
GRE INC whose current mailing	Stamp	HOENI	2016 DEC	N.
address is 2091 E Murray Holladay Road Suite 22E, SLC, UT 84117.		×		<u>V</u> ECE
The general course of this claim is <u>NW TO SE</u> and it is		ARU.		IVE
situated in <u>Mohave</u> County, Arizona. This claim is <u>1500</u> feet in I	ength and <u>600</u>	feet in	width	i O
The Liberty Lode Mining Claim is leasted surguest to 42 C E D 200	م جملہ اسمبر (م) 00 00	يۇ _{يە} . تەسالەت مە	• • • • • • •	·//]

The <u>Liberty</u> Lode Mining Claim is located pursuant to 43 C.F.R. 3832.12 (b), and described by metes and bounds, including a description of the tie to an official survey monument as follows: <u>Beginning at</u> <u>North corner #1, thence 1500 feet SE at 135° to East corner #2, thence 600 feet SW at 225° to South</u> <u>corner #3, thence 1500 feet NW at 315°, to West corner #4, thence 600 feet NE at 45° back to</u> <u>North</u> <u>corner #1, place of beginning.</u>

Tie Point: Beginning at T<u>27N</u> R<u>21W</u> survey monument for corner of sections 28, 29, 32, 33 thence South 42° 49 minutes 10 seconds East a distance of 729 feet to claim corner #1.

The location monument on which this notice is posted is situated within Section <u>33</u>, Township <u>27N</u>, Range <u>21W</u>, Gila Salt River Base and Meridian, Arizona and this claim encompasses portions

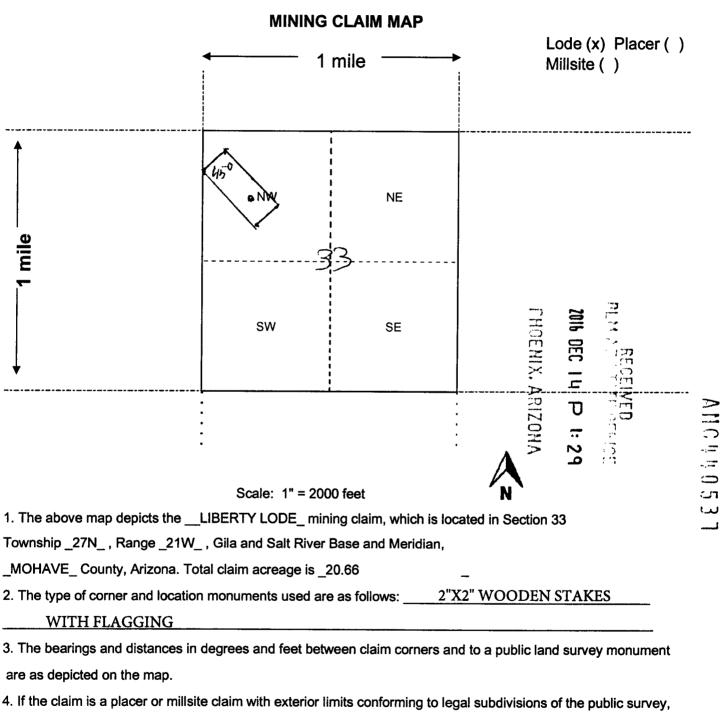
of the following quarter section (s), section (s), Township (s) and Range (s) <u>NW ¼ OF SECTION 33</u> <u>T27N R21W</u>

Gila and Salt River Meridian, Arizona.

This Notice of Location has been written to capture mineral rights within its boundaries, only on open and locatable ground. In the case that some or parts of the claim boundaries overlap private or patented land it is understood that no rights or ownership is implied or assumed in relation to that portion of the claim. In the case that any part of this claim boundary may overlap another, pre-existing claim, it is understood that no rights or ownership is implied or assumed in relation of the claim. Any overlap or overstaking that has occurred is solely due to standard sizing of claims and there is no claim or ownership implied or assumed.

DATED AND POSTED on the ground this 21 day of OCTOBER, 2016.

LOCATOR (s) Crystal Sutton (agent for GRE Inc)



provide a legal description of the claim ____

				÷~~	
LOCATION NOTICE FOR LODE MINING CLAIM		PHO	2016	E Z	
NOTICE IS HEREBY GIVEN that the <u>Lucky Boy</u>	BLM Date Stamp		DEC		
lode mining claim has been located by		X. AI	Ē	RECEIVED	
GRE INCwhose current mailing		RIZO	σ		
address is 2091 E Murray Holladay Road Suite 22E, SLC, UT 84117.		IHA	15 31	-n -5	
The general course of this claim is <u>WEST TO EAST</u> and it is			_	,	
address is <u>2091 E Murray Holladay Road Suite 22E, SLC, UT 84117</u> .	1	ARIZOHA		-1	

situated in <u>Mohave</u>County, Arizona. This claim is <u>1500</u> feet in length and <u>600</u> feet in width.

The <u>Lucky Boy</u> Lode Mining Claim is located pursuant to 43 C.F.R. 3832.12 (b), and described by metes and bounds, including a description of the tie to an official survey monument as follows: Beginning at Northeast corner #1, thence 600 feet South at 180° to Southeast corner #2, thence 1500 feet West at 270° to Southwest corner #3, thence 600 feet North at 0°, to Northwest corner #4, thence 1500 feet East at 90° back to Northeast corner #1, place of beginning.

Tie Point: Beginning at T<u>19N</u> R<u>20W</u> survey monument for corner of sections 23, 24, 25, 26 thence South 25° 7 minutes 40 seconds East a distance of 419 feet to claim corner #1.

The location monument on which this notice is posted is situated within Section <u>26</u>, Township <u>19N</u>, Range <u>20W</u>, Gila Salt River Base and Meridian, Arizona and this claim encompasses portions

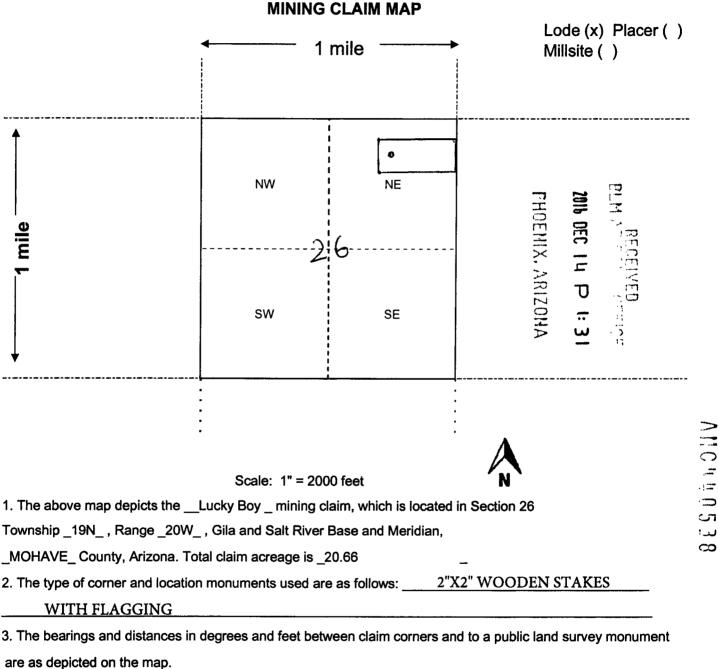
of the following quarter section (s), section (s), Township (s) and Range (s) <u>NE ¼ OF SECTION 26</u> <u>T19N</u> R20W

Gila and Salt River Meridian, Arizona.

This Notice of Location has been written to capture mineral rights within its boundaries, only on open and locatable ground. In the case that some or parts of the claim boundaries overlap private or patented land it is understood that no rights or ownership is implied or assumed in relation to that portion of the claim. In the case that any part of this claim boundary may overlap another, pre-existing claim, it is understood that no rights or ownership is implied to that portion of the claim. Any overlap or overstaking that has occurred is solely due to standard sizing of claims and there is no claim or ownership implied or assumed.

DATED AND POSTED on the ground this 24 day of OCTOBER, 2016.

LOCATOR (s) Crystal Sutton (agent for GRE Inc)



4. If the claim is a placer or millsite claim with exterior limits conforming to legal subdivisions of the public survey, provide a legal description of the claim

			2	<u></u>
LOCATION NOTICE FOR LODE MINING CLAIM	BLM Date Stamp	ICENIX.	16 DEC	H Y H
NOTICE IS HEREBY GIVEN that the <u>Mica Giant</u>		ARIZ	ЦЦ	ЦС. ПСТ
lode mining claim has been located by			ס	IVED
GRE INC whose current mailing		VNO	l: 2	-ilu
address is 2091 E Murray Holladay Road Suite 22E, SLC, UT 84117.			-0	rd.
The general course of this claim is <u>South To North</u> and it is				

situated in <u>Mohave</u> County, Arizona. This claim is <u>1500</u> feet in length and <u>600</u> feet in width.

The <u>Mica Giant</u> Lode Mining Claim is located pursuant to 43 C.F.R. 3832.12 (b), and described by metes and bounds, including a description of the tie to an official survey monument as follows: <u>Beginning at Southeast corner #1, thence 1500 feet North at 0° to Northeast corner #2, thence 600 feet</u> <u>West at 270° to Northwest corner #3, thence 1500 feet south at 180°, to Southwest corner #4, thence 600 feet East at 90° back to Southeast corner #1, place of beginning.</u>

Tie Point: Beginning at T<u>19N</u> R<u>15W</u> survey monument for corner of sections 28, 29, 32, 33 thence North 30° 18 minutes 23 seconds East a distance of 18,462 feet to claim corner #1.

The location monument on which this notice is posted is situated within Section <u>10</u>, Township <u>19N</u>, Range <u>15W</u>, Gila Salt River Base and Meridian, Arizona and this claim encompasses portions

of the following quarter section (s), section (s), Township (s) and Range (s) <u>SE ¼ OF SECTION 10 T19N</u> R15W

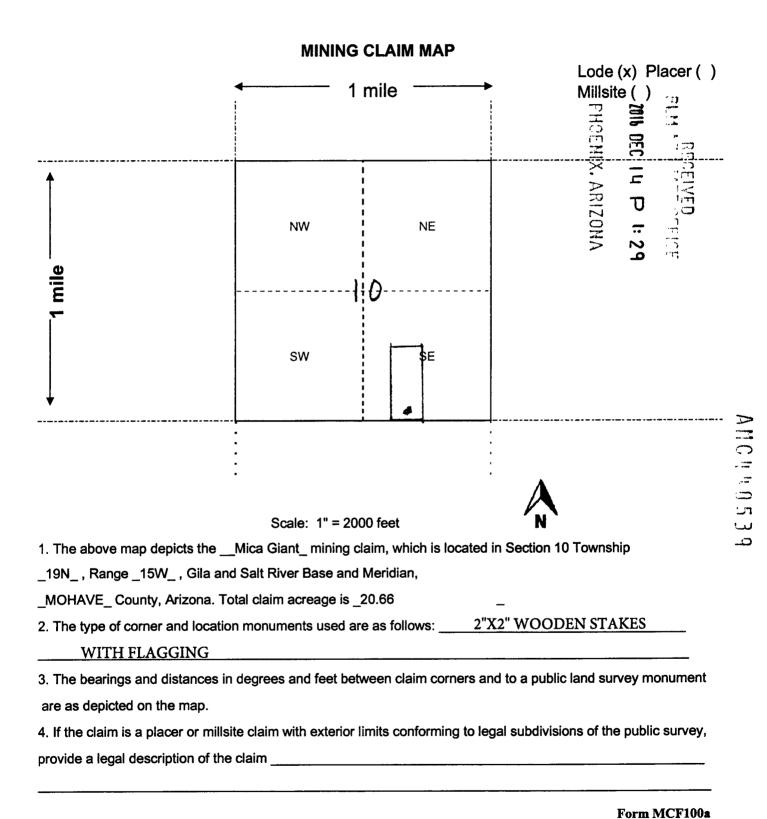
Gila and Salt River Meridian, Arizona.

This Notice of Location has been written to capture mineral rights within its boundaries, only on open and locatable ground. In the case that some or parts of the claim boundaries overlap private or patented land it is understood that no rights or ownership is implied or assumed in relation to that portion of the claim. In the case that any part of this claim boundary may overlap another, pre-existing claim, it is understood that no rights or ownership is implied to that portion of the claim. Any overlap or overstaking that has occurred is solely due to standard sizing of claims and there is no claim or ownership implied or assumed.

DATED AND POSTED on the ground this 21st day of October, 2016.

LOCATOR (s)

Crystal Sutton (agent for GRE Inc)



Revised July 2014 This form is available from the Arizona Geology Survey and may be reproduced.

LOCATION NOTICE FOR LODE MINING CLAIM	BLM	FIIDENIX.	DIL DEC I	RECE
lode mining claim has been located by	Date Stamp		Г Г	IVED
GRE INC whose current mailing		ARIZONA	ס 	
address is 2091 E Murray Holladay Road Suite 22E, SLC, UT 84117.		N	28)
The general course of this claim is <u>EAST TO WEST</u> and it is				
situated in <u>LA PAZ</u> County, Arizona. This claim is <u>1500</u> feet in l	ength and	600 fee	t in widt	h.

The <u>NEW STANDARD</u> Lode Mining Claim is located pursuant to 43 C.F.R. 3832.12 (b), and described by metes and bounds, including a description of the tie to an official survey monument as follows: <u>Beginning at Northwest corner #1, thence 1500 feet east at 90° to northeast corner #2, thence 600 feet south at 180° to southeast corner #3, thence 1500 feet west at 270°, to southwest corner #4, thence 600 feet north at 0° back to northwest corner #1, place of beginning.</u>

Tie Point: Beginning at T<u>9N</u> R<u>17W</u> survey monument for corner of sections 8, 9, 16, 17 thence North 43° 22 minutes 20 seconds East a distance of 1,377 feet to claim corner #1.

The location monument on which this notice is posted is situated within Section <u>9</u>, Township <u>9N</u>, Range <u>17W</u>, Gila Salt River Base and Meridian, Arizona and this claim encompasses portions

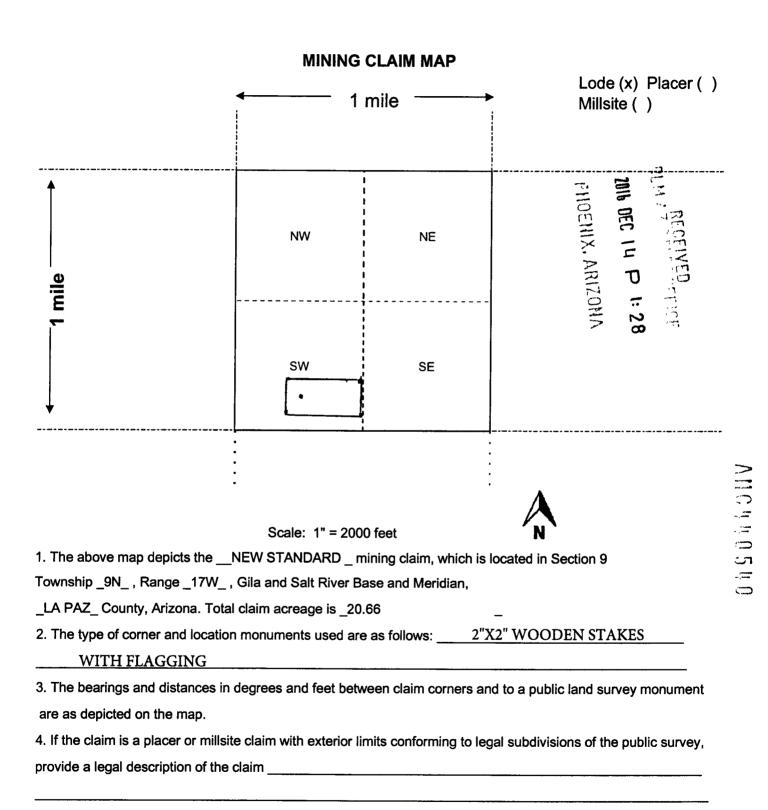
of the following quarter section (s), section (s), Township (s) and Range (s) <u>SW ¼ OF SECTION 9 T9N</u> R17W

Gila and Salt River Meridian, Arizona.

This Notice of Location has been written to capture mineral rights within its boundaries, only on open and locatable ground. In the case that some or parts of the claim boundaries overlap private or patented land it is understood that no rights or ownership is implied or assumed in relation to that portion of the claim. In the case that any part of this claim boundary may overlap another, pre-existing claim, it is understood that no rights or ownership is implied or assumed in relation of the claim. Any overlap or overstaking that has occurred is solely due to standard sizing of claims and there is pare faim or ownership implied or assumed.

DATED AND POSTED on the ground this 21st day of October, 2016.

LOCATOR (s) Crystal Sutton (agent for GRE Inc)



situated in <u>La Paz</u> County, Arizona. This claim is <u>1500</u> feet in length and <u>600</u> feet in width.

The <u>New Standard Extension</u> Lode Mining Claim is located pursuant to 43 C.F.R. 3832.12 (b), and described by metes and bounds, including a description of the tie to an official survey monument as follows: <u>Beginning at Northeast corner #1, thence 1500 feet West at 270° to Northwest corner #2, thence 600 feet south at 180° to Southwest corner #3, thence 1500 feet east at 90°, to Southeast corner #4, thence 600 feet North at 0° back to Northeast corner #1, place of beginning.</u>

Tie Point: Beginning at T<u>9N</u> R<u>17W</u> survey monument for corner of sections 8, 9, 16, 17 thence North 56° 47 minutes 11 seconds East a distance of 2,923 feet to claim corner #1.

The location monument on which this notice is posted is situated within Section <u>9</u>, Township <u>9N</u>, Range <u>17W</u>, Gila Salt River Base and Meridian, Arizona and this claim encompasses portions

of the following quarter section (s), section (s), Township (s) and Range (s) <u>SW ¼ OF SECTION 9 T9N</u> R17W

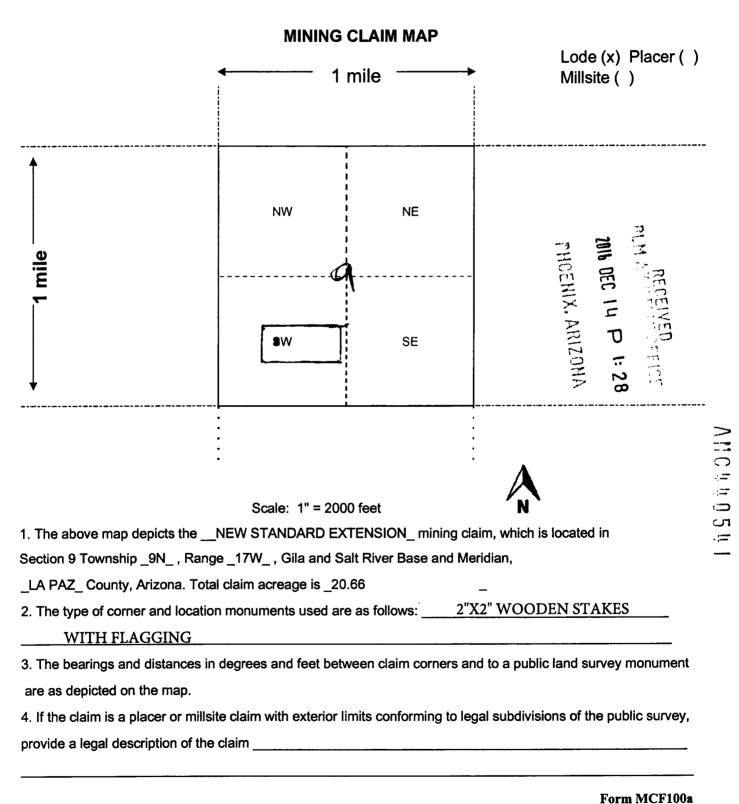
Gila and Salt River Meridian, Arizona.

This Notice of Location has been written to capture mineral rights within its boundaries, only on open and locatable ground. In the case that some or parts of the claim boundaries overlap private or patented land it is understood that no rights or ownership is implied or assumed in relation to that portion of the claim. In the case that any part of this claim boundary may overlap another, pre-existing claim, it is understood that no rights or ownership is implied or to that portion of the claim. Any overlap or overstaking that has occurred is solely due to standard sizing of claims and there is no claim or ownership implied or assumed.

DATED AND POSTED on the ground this 21st day of October, 2016.

LOCATOR (s)

^C Crystal Sutton (agent for GRE Inc)



LOCATION NOTICE FOR LODE MINING CLAIM NOTICE IS HEREBY GIVEN that the <u>Oatman Northwesten</u> lode mining claim has been located by <u>GRE INC</u> whose current mailing address is <u>2091 E Murray Holladay Road Suite 22E, SLC, UT 84117</u> . The general course of this claim is <u>West TO East</u> and it is	BLM Date Stamp	PHOENIX, ARIZONA	2016 DEC 14 P 1: 30
The general course of this claim is <u>West TO East</u> and it is			
situated in <u>Mohave</u> County, Arizona. This claim is 1500 feet in I	ength and	600 fee	et in width.

The <u>Oatman Northwestern</u> Lode Mining Claim is located pursuant to 43 C.F.R. 3832.12 (b), and described by metes and bounds, including a description of the tie to an official survey monument as follows: <u>Beginning at Northeast corner #1, thence 600 feet South at 180° to Southeast corner #2, thence 1500 feet West at 270° to Southwest corner #3, thence 600 feet North at 0°, to Northwest corner #4, thence 1500 feet East at 90° back to Northeast corner #1, place of beginning.</u>

Tie Point: Beginning at T<u>19N</u> R<u>20W</u> survey monument for corner of sections 7, 8, 17, 18 thence South 82° 2 minutes 11 seconds East a distance of 2,458 feet to claim corner #1.

The location monument on which this notice is posted is situated within Section <u>17</u>, Township <u>19N</u>, Range <u>20W</u>, Gila Salt River Base and Meridian, Arizona and this claim encompasses portions

of the following quarter section (s), section (s), Township (s) and Range (s) <u>NW ¼ OF SECTION 17</u> <u>T19N</u> R20W

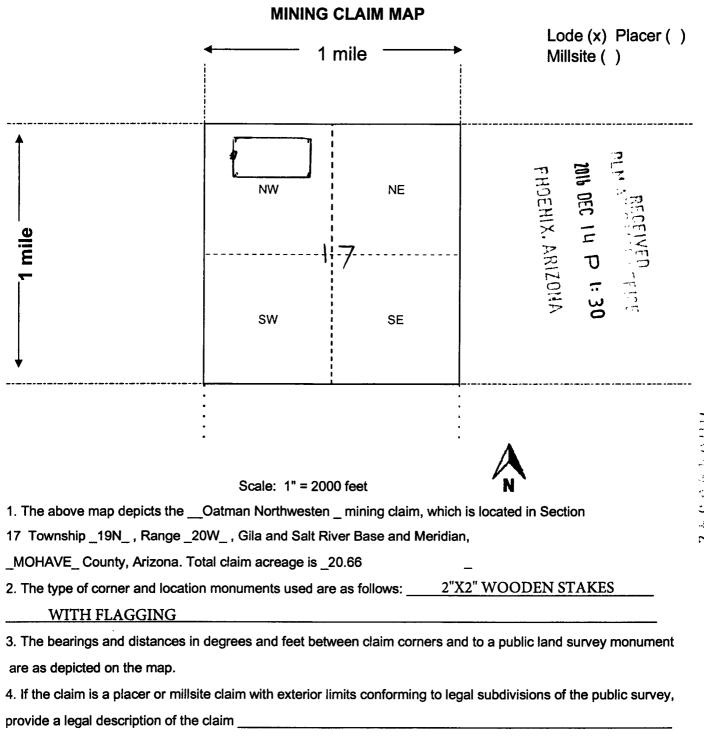
Gila and Salt River Meridian, Arizona.

This Notice of Location has been written to capture mineral rights within its boundaries, only on open and locatable ground. In the case that some or parts of the claim boundaries overlap private or patented land it is understood that no rights or ownership is implied or assumed in relation to that portion of the claim. In the case that any part of this claim boundary may overlap another, pre-existing claim, it is understood that no rights or ownership is implied to that portion of the claim. Any overlap or overstaking that has occurred is solely due to standard sizing of claims and there is no claim or ownership implied or assumed.

DATED AND POSTED on the ground this 24 day of OCTOBER, 2016.

LOCATOR (s)

Crystal Sutton (agent for GRE Inc)



Form MCF100a Revised July 2014 This form is available from the Arizona Geology Survey and may be reproduced.

LOCATION NOTICE FOR LODE MINING CLAIM	BLM	PHOENIX
lode mining claim has been located by	Date Stamp	
GRE INC whose current mailing		P 1: 30 ARIZONA
address is 2091 E Murray Holladay Road Suite 22E, SLC, UT 84117.		30
The general course of this claim is <u>West TO East</u> and it is		

situated in <u>Mohave</u> County, Arizona. This claim is <u>1500</u> feet in length and <u>600</u> feet in width.

The <u>Old Hickory</u> Lode Mining Claim is located pursuant to 43 C.F.R. 3832.12 (b), and described by metes and bounds, including a description of the tie to an official survey monument as follows: <u>Beginning at Northeast corner #1, thence 600 feet South at 180° to Southeast corner #2, thence 1500 feet West at 270° to Southwest corner #3, thence 600 feet North at 0°, to Northwest corner #4, thence 1500 feet East at 90° back to Northeast corner #1, place of beginning.</u>

Tie Point: Beginning at T<u>21N</u> R<u>20W</u> survey monument for corner of sections 28, 29, 32, 33 thence South 26° 18 minutes 7 seconds East a distance of 4,758 feet to claim corner #1.

The location monument on which this notice is posted is situated within Section <u>33</u>, Township <u>21N</u>, Range <u>20W</u>, Gila Salt River Base and Meridian, Arizona and this claim encompasses portions

of the following quarter section (s), section (s), Township (s) and Range (s) <u>SW ¼ OF SECTION 33</u> <u>T21N</u> <u>R20W</u>


Gila and Salt River Meridian, Arizona.

This Notice of Location has been written to capture mineral rights within its boundaries, only on open and locatable ground. In the case that some or parts of the claim boundaries overlap private or patented land it is understood that no rights or ownership is implied or assumed in relation to that portion of the claim. In the case that any part of this claim boundary may overlap another, pre-existing claim, it is understood that no rights or ownership is implied or assumed in relation of the claim. Any overlap or overstaking that has occurred is solely due to standard sizing of claims and there is no claim or ownership implied or assumed.

DATED AND POSTED on the ground this 24 day of ØCTOBER, 2016.

LOCATOR (s)

Orystal Sutton (agent for GRE Inc)



LOCATION NOTICE FOR LODE MINING CLAIM NOTICE IS HEREBY GIVEN that the <u>St Louis</u> lode mining claim has been located by <u>GRE INC</u> whose current mailing address is <u>2091 E Murray Holladay Road Suite 22[±]E, SLC, UT 84117</u> .	BLM Date Stamp	PHOENIX. ARIZONA	2016 DEC 14 P 1: 28	PLM A RECEIVED
The general course of this claim is <u>NNW TO SSE</u> and it is				

situated in <u>Mohave</u> County, Arizona. This claim is <u>1500</u> feet in length and <u>600</u> feet in width.

The <u>St Louis</u> Lode Mining Claim is located pursuant to 43 C.F.R. 3832.12 (b), and described by metes and bounds, including a description of the tie to an official survey monument as follows: <u>Beginning at North corner #1, thence 1500 feet SSE at 160° to East corner #2, thence 600 feet WSW at 250° to South corner #3, thence 1500 feet NNW at 315°, to West corner #4, thence 600 feet ENE at 70° back to North corner #1, place of beginning.</u>

Tie Point: Beginning at T<u>22N</u> R<u>17W</u> survey monument for corner of sections 4, 5, 8, 9 thence South 46° 39 minutes 25 seconds West a distance of 5,586 feet to claim corner #1.

The location monument on which this notice is posted is situated within Section <u>8</u>, Township <u>22N</u>, Range <u>17W</u>, Gila Salt River Base and Meridian, Arizona and this claim encompasses portions

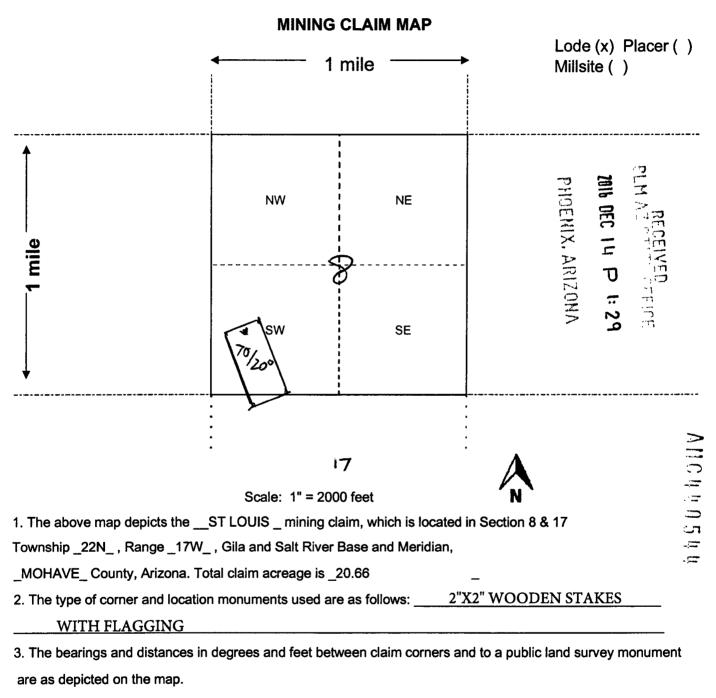
of the following quarter section (s), section (s), Township (s) and Range (s) <u>SW ¼ OF SECTION 8 T22N</u> <u>R17W & NW ¼ OF SECTION 17 T22N R17W</u>

Gila and Salt River Meridian, Arizona.

This Notice of Location has been written to capture mineral rights within its boundaries, only on open and locatable ground. In the case that some or parts of the claim boundaries overlap private or patented land it is understood that no rights or ownership is implied or assumed in relation to that portion of the claim. In the case that any part of this claim boundary may overlap another, pre-existing claim, it is understood that no rights or ownership is implied to that portion of the claim. Any overlap or overstaking that has occurred is solely due to standard sizing of claims and there is porclaim or ownership implied or assumed.

DATED AND POSTED on the ground this 21ST day of OCTOBER, 2016.

LOCATOR (s) **Ervstal Sutton (agent for GRE Inc)**



4. If the claim is a placer or millsite claim with exterior limits conforming to legal subdivisions of the public survey, provide a legal description of the claim _____

			701	2
LOCATION NOTICE FOR LODE MINING CLAIM	BLM Date Stamp	OENIX	b DEC	jù v Jù
NOTICE IS HEREBY GIVEN that the <u>Telluride Chief</u>		X. AI	lч	ŪĒ.
lode mining claim has been located by		ARIZOHA	ס	VEO
GRE INCwhose current mailing		NΝ	1: 20	aJiJ.
address is 2091 E Murray Holladay Road Suite 22E, SLC, UT 84117.			~	· •
The general course of this claim is <u>NW TO SE</u> and it is				
situated in <u>Mohave</u> County, Arizona. This claim is <u>1500</u> feet in I	ength and <u>6</u>	6 <u>00</u> feet i	n width	, ו.

The <u>Telluride Chief</u> Lode Mining Claim is located pursuant to 43 C.F.R. 3832.12 (b), and described by metes and bounds, including a description of the tie to an official survey monument as follows: <u>Beginning at North corner #1, thence 1500 feet SE at 135° to East corner #2, thence 600 feet SW at 225° to South corner #3, thence 1500 feet NW at 315°, to West corner #4, thence 600 feet NE at 45° back to North corner #1, place of beginning.</u>

Tie Point: Beginning at T_20N___ R_14W_ survey monument for corner of sections 18, 19, thence North 34° 51 minutes 25 seconds West a distance of 949 feet to claim corner #1.

The location monument on which this notice is posted is situated within Section <u>24</u>, Township <u>20N</u>, Range <u>15W</u>, Gila Salt River Base and Meridian, Arizona and this claim encompasses portions

of the following quarter section (s), section (s), Township (s) and Range (s) <u>SE ¼ OF SECTION 13 T20N</u> <u>R15W & SW ¼ OF SECTION 18 T20N</u> <u>R14W & NW ¼ OF SECTION 19 T20N</u> <u>R14W & NE ¼ OF</u> <u>SECTION 24 T20N</u> <u>R15W</u>

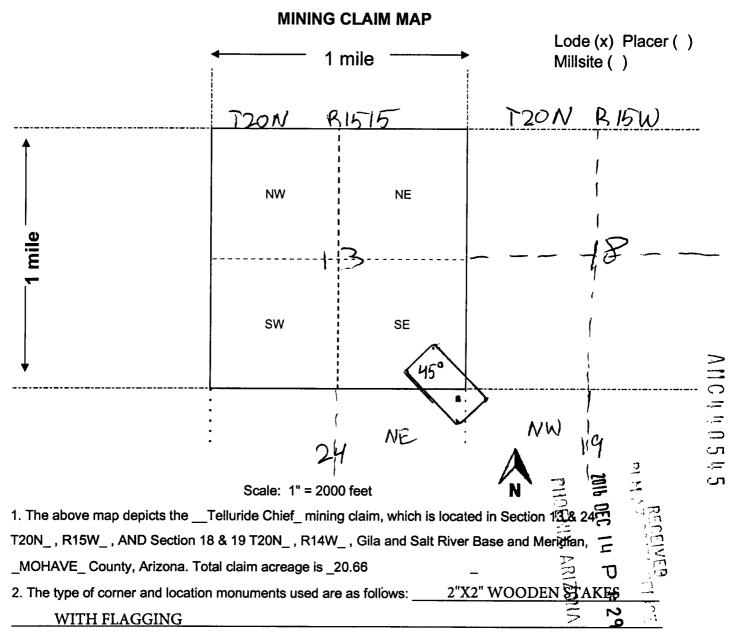
Gila and Salt River Meridian, Arizona.

This Notice of Location has been written to capture mineral rights within its boundaries, only on open and locatable ground. In the case that some or parts of the claim boundaries overlap private or patented land it is understood that no rights or ownership is implied or assumed in relation to that portion of the claim. In the case that any part of this claim boundary may overlap another, pre-existing claim, it is understood that no rights or ownership is implied or assumed in relation of the claim. Any overlap or overstaking that has occurred is solely due to standard sizing of claims and there is no claim or ownership implied or assumed.

DATED AND POSTED on the ground this 21 day of OCTOBER, 2016.

LOCATOR (s)

Crystal Sutton (agent for GRE Inc)



3. The bearings and distances in degrees and feet between claim corners and to a public land survey monument are as depicted on the map.

4. If the claim is a placer or millsite claim with exterior limits conforming to legal subdivisions of the public survey, provide a legal description of the claim _____

LOCATION NOTICE FOR LODE MINING CLAIM		-0	2	
NOTICE IS HEREBY GIVEN that the <u>Tuscumbia</u>	BLM	PHOENIX.	IN RE	
lode mining claim has been located by	Date	NIX.	RECEI	
GRE INC whose current mailing	Stamp	ARI	P	
address is 2091 E Murray Holladay Road Suite 22E, SLC, UT 84117.		ZON.	ت جر :	
The general course of this claim is <u>SW TO NE</u> and it is		>	<u> </u>	
situated in <u>Yavapai</u> County, Arizona. This claim is <u>1500</u> feet in l	ength and	600	feet in width.	

The <u>Tuscumbia</u> Lode Mining Claim is located pursuant to 43 C.F.R. 3832.12 (b), and described by metes and bounds, including a description of the tie to an official survey monument as follows: <u>Beginning at North corner #1, thence 600 feet SE at 135° to East corner #2, thence 1500 feet SW at 225° to South corner #3, thence 600 feet NW at 315°, to West corner #4, thence 1500 feet NE at 45° back to North corner #1, place of beginning.</u>

Tie Point: Beginning at T<u>11N</u> R<u>1W</u> survey monument for NE corner of sections 1, thence SOUTH 45° 45 minutes 0 seconds West a distance of 27,434 feet to claim corner #1.

The location monument on which this notice is posted is situated within Section <u>21</u>, Township <u>11N</u>, Range <u>1W</u>, Gila Salt River Base and Meridian, Arizona and this claim encompasses portions

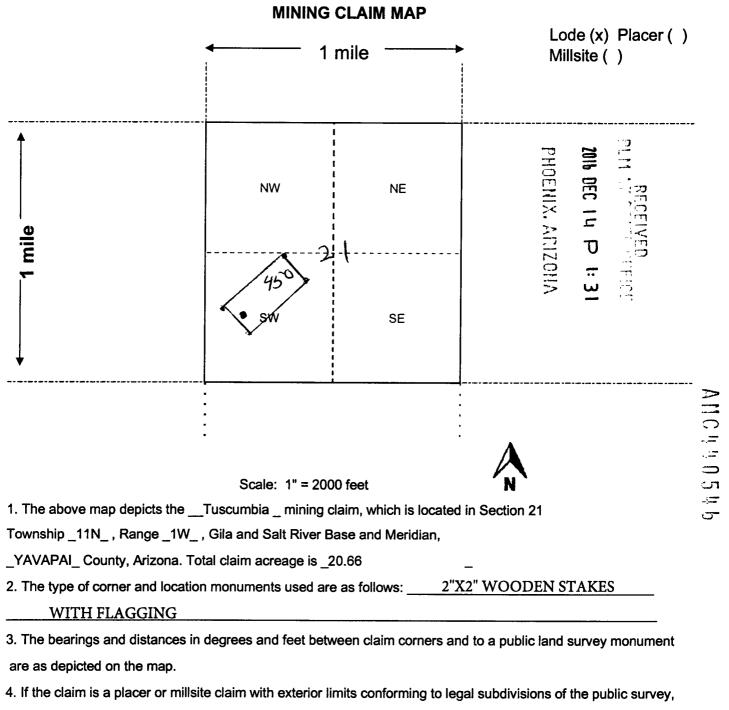
of the following quarter section (s), section (s), Township (s) and Range (s) <u>SW ¼ OF SECTION 21</u> T11N R1W

Gila and Salt River Meridian, Arizona.

This **Notice** of Location has been written to capture mineral rights within its boundaries, only on open and locatable ground. In the case that some or parts of the claim boundaries overlap private or patented land it is understood that no rights or ownership is implied or assumed in relation to that portion of the claim. In the case that any part of this claim boundary may overlap another, pre-existing claim, it is understood that no rights or ownership is implied to that portion of the claim. Any overlap or overstaking that has occurred is solely due to standard sizing of claims and there is no claim or ownership implied or assumed.

DATED AND POSTED on the ground this 24 day of OGTOBER, 2016.

LOCATOR (s) Crystel Sutton (agent for GRE and



provide a legal description of the claim _

LOCATION NOTICE FOR LODE MINING CLAIM NOTICE IS HEREBY GIVEN that the <u>Twilight Zone</u> lode mining claim has been located by	BLM Date	FHOEHIX.		
GRE INC whose current mailing	Stamp	IIX. ARIZ		
address is <u>2091 E Murray Holladay Road Suite 22E, SLC, UT 84117</u> . The general course of this claim is <u>South TO North</u> and it is		VNOZIN		
situated in Mohave County, Arizona. This claim is 1500 feet in I	ength and	600	feet in width.	_

The <u>Twilight Zone</u> Lode Mining Claim is located pursuant to 43 C.F.R. 3832.12 (b), and described by metes and bounds, including a description of the tie to an official survey monument as follows: Beginning at Northeast corner #1, thence 1500 feet South at 180° to Southeast corner #2, thence 600 feet west at 270° to southwest corner #3, thence 1500 feet north at 0°, to Northwest corner #4, thence 600 feet east at 90° back to Northeast corner #1, place of beginning.

Tie Point: Beginning at T<u>19N</u> R<u>20W</u> survey monument for corner of sections 27, 28, 33, 34 thence South 73° 37 minutes 14 seconds East a distance of 5,911 feet to claim corner #1.

The location monument on which this notice is posted is situated within Section <u>35</u>, Township <u>19N</u>, Range <u>20W</u>, Gila Salt River Base and Meridian, Arizona and this claim encompasses portions

of the following quarter section (s), section (s), Township (s) and Range (s) <u>NE 1/4 and SE ¼ of section</u> 34 T19N R20W and the NW ¼ and SW ¼ OF SECTION 35 T19N R20W

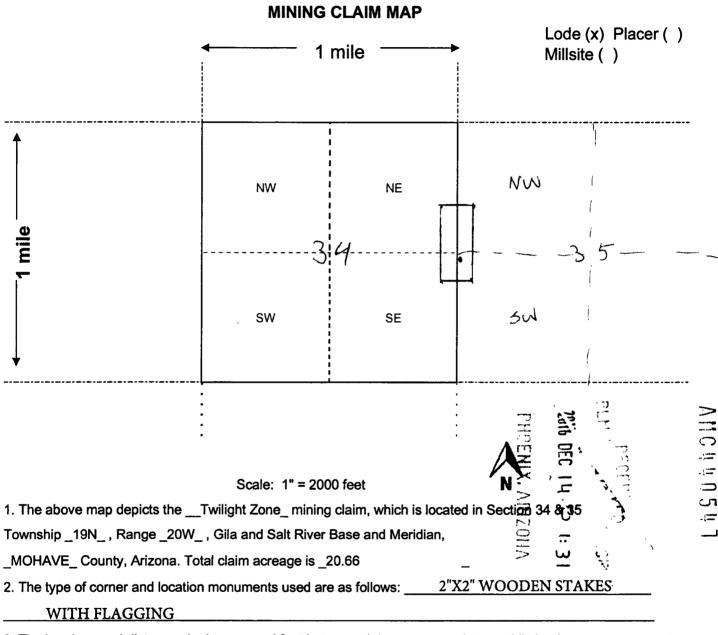
Gila and Salt River Meridian, Arizona.

This Notice of Location has been written to capture mineral rights within its boundaries, only on open and locatable ground. In the case that some or parts of the claim boundaries overlap private or patented land it is understood that no rights or ownership is implied or assumed in relation to that portion of the claim. In the case that any part of this claim boundary may overlap another, pre-existing claim, it is understood that no rights or ownership is implied or assumed in relation of the claim. Any overlap or overstaking that has occurred is solely due to standard sizing of claims and there is po claim or ownership implied or assumed.

DATED AND POSTED on the ground this 22nd day of October, 2016.

LOCATOR (s)

Crystal Sutton (agent for GRE Inc)



3. The bearings and distances in degrees and feet between claim corners and to a public land survey monument are as depicted on the map.

4. If the claim is a placer or millsite claim with exterior limits conforming to legal subdivisions of the public survey, provide a legal description of the claim _____

situated in <u>YAVAPAL</u>County, Arizona. This claim is <u>1500</u> feet in length and <u>600</u> feet in width.

The <u>VERDE COMBINATION</u> Lode Mining Claim is located pursuant to 43 C.F.R. 3832.12 (b), and described by metes and bounds, including a description of the tie to an official survey monument as follows: <u>Beginning at Northwest corner #1, thence 1500 feet east at 90° to Northeast corner #2, thence 600 feet south at 180° to Southeast corner #3, thence 1500 feet west at 270°, to Southwest corner #4, thence 600 feet north at 0° back to Northwest corner #1, place of beginning.</u>

Tie Point: Beginning at T<u>16N</u> R<u>2E</u> survey monument for corner of sections 35, 36, thence South 86° 56 minutes 54 seconds East a distance of 6,381 feet to claim corner #1.

The location monument on which this notice is posted is situated within Section $\underline{7}$, Township <u>15N</u>, Range <u>3E</u>, Gila Salt River Base and Meridian, Arizona and this claim encompasses portions

of the following quarter section (s), section (s), Township (s) and Range (s) <u>NW ¼ OF SECTION 7 T15N</u> <u>R3E</u>

Gila and Salt River Meridian, Arizona.

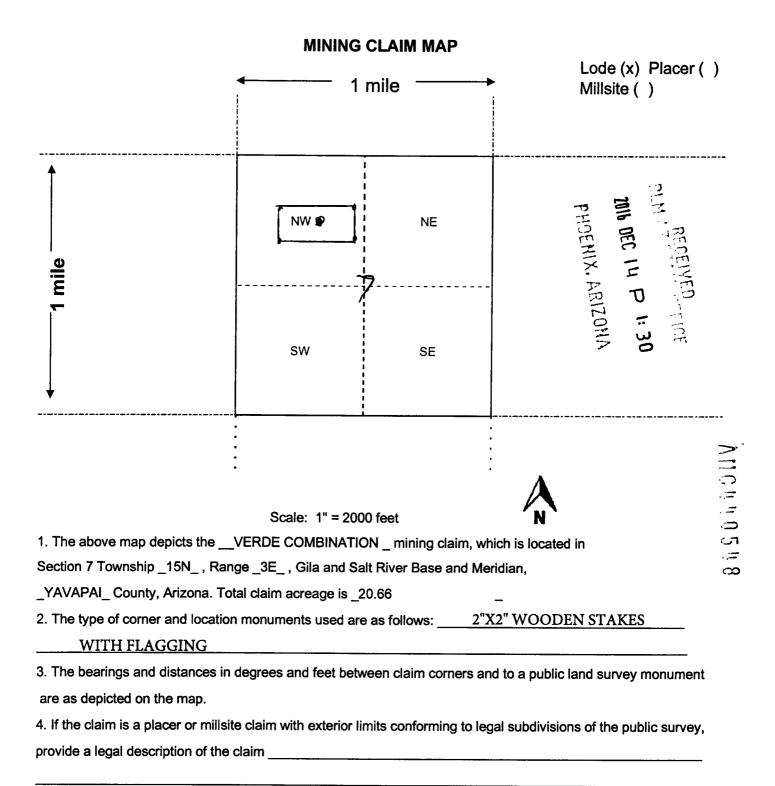
This Notice of Location has been written to capture mineral rights within its boundaries, only on open and locatable ground. In the case that some or parts of the claim boundaries overlap private or patented land it is understood that no rights or ownership is implied or assumed in relation to that portion of the claim. In the case that any part of this claim boundary may overlap another, pre-existing claim, it is understood that no rights or ownership is implied or to that portion of the claim. Any overlap or overstaking that has occurred is solely due to standard sizing of claims and there is no claim or ownership implied or assumed.

DATED AND POSTED on the ground this 22nd day of October, 2016.

LOCATOR (s) Crystal Sutton (agent for GRE Inc)

Form MCF100

۰.



Form MCF100a Revised July 2014

This form is available from the Arizona Geology Survey and may be reproduced.

LOCATION NOTICE FOR LODE MINING CLAIM		,	7	2
NOTICE IS HEREBY GIVEN that the <u>Yellow Breast</u>	BLM	HOE		
lode mining claim has been located by	Date	EHIX.	DECI	RECI
GRE INCwhose current mailing	Stamp	ARI	r D	RECEIVED
address is 2091 E Murray Holladay Road Suite 22E, SLC, UT 84117.		NOZ		
The general course of this claim is <u>East TO West</u> and it is		-1		
situated in Yuma County, Arizona. This claim is 1500 feet in l	ength and _	600 fe	et in wid	lth.

The <u>Yellow Breast</u> Lode Mining Claim is located pursuant to 43 C.F.R. 3832.12 (b), and described by metes and bounds, including a description of the tie to an official survey monument as follows: Beginning at Southeast corner #1, thence 1500 feet West at 270° to Southwest corner #2, thence 600

feet North at 0° to Northwest corner #3, thence 1500 feet East at 90°, to Northeast corner #4, thence 600 feet South at 180° back to Southeast corner #1, place of beginning.

Tie Point: Beginning at T<u>2S</u> R<u>11W</u> survey monument for corner of sections 9, 10, 15, 16 thence South 33° 9 minutes 28 seconds East a distance of 3,788 feet to claim corner #1.

The location monument on which this notice is posted is situated within Section <u>15</u>, Township <u>2S</u>, Range <u>11W</u>, Gila Salt River Base and Meridian, Arizona and this claim encompasses portions

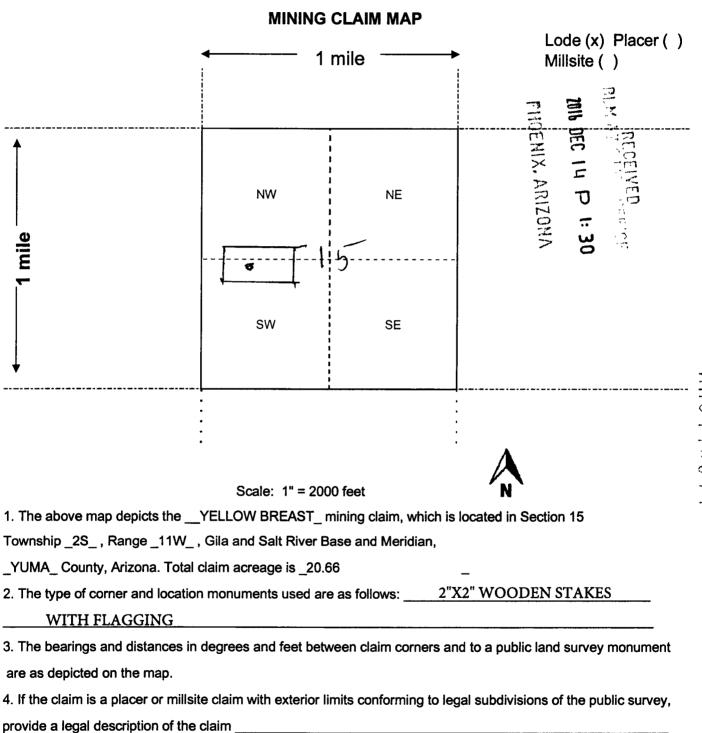
of the following quarter section (s), section (s), Township (s) and Range (s) <u>NW ¼ and the SW ¼ OF</u> <u>SECTION 15 T2S</u> R11W

Gila and Salt River Meridian, Arizona.

This Notice of Location has been written to capture mineral rights within its boundaries, only on open and locatable ground. In the case that some or parts of the claim boundaries overlap private or patented land it is understood that no rights or ownership is implied or assumed in relation to that portion of the claim. In the case that any part of this claim boundary may overlap another, pre-existing claim, it is understood that no rights or ownership is implied to that portion of the claim. In the case that any part of this claim boundary may overlap another, pre-existing claim, it is understood that no rights or ownership is implied or assumed in relation to that portion of the claim. Any overlap or overstaking that has occurred is solely due to standard sizing of claims and there is no claim or ownership implied or assumed.

DATED AND POSTED on the ground this 21st day of October, 2016.

LOCATOR (s) Crystal Sutton (agent for GRE Inc)



٠,

.

~

Input Parameters for Geographic Report with Land

System Id = CR

Admin State = AZ

Geo State =

Casetype Begins With

Case Disp Txt = AUTHORIZED, CANCELLED, EXPIRED, PENDING, REJECTED, RELINQUISHED, WITHDRAWN

Mer Twp Rng =

Section =

Mtrs = 14 0010S 0140E 020, 14 0010S 0140E 021, 14 0010S 0140E 999, 14 0030N 0130W 018, 14 0030N 0130W 999, 14 0040N 0130W 002, 14 0040N 0130W 003, 14 0040N 0130W 999, 14 0050N 0140W 027, 14 0050N 0140W 999, 14 0060N 0140W 001, 14 0060N 0140W 002, 14 0060N 0140W 999, 14 0092N 0040E 031, 14 0092N 0040E 999, 14 0180S 0230E 002, 14 0180S 0230E 003, 14 0180S 0230E 999, 14 0260N 0210W 004, 14 0260N 0210W 999

Commodity =

Commodity Txt =

Pending Org =

Pend Org Decode =

Total Rows Returned: 17

NO WARRANTY IS MADE BY BLM FOR USE OF THE DATA FOR PURPOSES NOT INTENDED BY BLM

RUN TIME: Adm State:				ED STATES BUREAU (GEOGRAP Sorte	RUN DATE:	07/06/2017 Page 1 of 3					
Serial Numb Total Case /		013875 4.080									
<u>Casetype</u>	Case Disp	14	0030N	0130W	<u>Sect</u>	<u>Sur Typ</u>	<u>Sur Num</u>	<u>Suff</u>	Subdivision		Act Pend
285003	AUTHORIZED				018	ALIQ			SWNE,E2NW,NWSE;		
Serial Numb Total Case A		020610 540									
<u>Casetype</u>	<u>Case Disp</u>	14	0030N	0130W	<u>Sect</u>	<u>Sur Typ</u>	<u>Sur Num</u>	<u>Suff</u>	Subdivision		Act Pend
285003	AUTHORIZED				018	LOTS			1,2;		
Serial Numb Total Case A		022075 000									
<u>Casetype</u>	<u>Case Disp</u>	14	0030N	0130W	<u>Sect</u>	<u>Sur Typ</u>	<u>Sur Num</u>	<u>Suff</u>	<u>Subdivision</u>		Act Pend
287007	AUTHORIZED				018	ALIQ LOTS MNR			E2SW,SE; 1-4; SWSENW;		
Serial Numb Total Case A	· · · · · ·	022287 1.970									
<u>Casetype</u>	<u>Case Disp</u>	14	0030N	0130W	<u>Sect</u>	<u>Sur Typ</u>	<u>Sur Num</u>	<u>Suff</u>	<u>Subdivision</u>		Act Pend
286203	AUTHORIZED				018	MNR			NENENE;		
Serial Numb Total Case A		029738 970									
<u>Casetype</u>	Case Disp	14	0260N	0210W	<u>Sect</u>	<u>Sur Typ</u>	<u>Sur Num</u>	<u>Suff</u>	Subdivision		Act Pend
286007	AUTHORIZED				004	ALIQ LOTS MNR		1	SWNW; 4; N2N2SW;		

RUN TIME: Adm State:		U	JNITED STATES BUREAU C GEOGRAPI Sorted	RUN DATE:					
Serial Numb Total Case A									
<u>Casetype</u>	<u>Case Disp</u>	14 0030	N 0130W	<u>Sect</u>	<u>Sur Typ</u>	<u>Sur Num</u>	<u>Suff</u>	Subdivision	Act Pend
179201	PENDING			018	ALIQ			S2;	
Serial Numb Total Case A		95							
Casetype	Case Disp	14 0030	N 0130W	<u>Sect</u>	<u>Sur Typ</u>	<u>Sur Num</u>	<u>Suff</u>	Subdivision	Act Pend
289001	EXPIRED			018	ALIQ			NE,SE;	
Serial Numb Total Case A		54							
<u>Casetype</u>	Case Disp	14 00501	N 0140W	<u>Sect</u>	<u>Sur Typ</u>	<u>Sur Num</u>	<u>Suff</u>	Subdivision	Act Pend
281001	AUTHORIZED			027	aliq Aliq			NWSW,SWNESW,SENESW; SESE,SWSESE;	
Serial Numb Total Case A		625							
<u>Casetype</u>	<u>Case Disp</u>	14 00301	N 0130W	<u>Sect</u>	<u>Sur Typ</u>	<u>Sur Num</u>	<u>Suff</u>	Subdivision	Act Pend
282103	AUTHORIZED			018	LOTS			1;	
Serial Numb Total Case A									
<u>Casetype</u>	Case Disp	14 00501	N 0140W	<u>Sect</u>	<u>Sur Typ</u>	<u>Sur Num</u>	<u>Suff</u>	<u>Subdivision</u>	Act Pend
284200	AUTHORIZED			027	FF MNR		1 1	SE,NESW; S2S2NW;	

RUN TIME: 04:26 PM

Adm State: AZ

UNITED STATES DEPARTMENT OF INTERIOR BUREAU OF LAND MANAGEMENT GEOGRAPHIC REPORT WITH LAND Sorted by Serial Number

. . .

Serial Number:AZPHX 0086650Total Case Acres:1,908.670

<u>Casetype</u>	<u>Case Disp</u>	14	0050N	0140W	<u>Sect</u>	Sur Typ Sur Num	<u>Suff</u>	Subdivision	Act Pend
284200	AUTHORIZED				027	PROT	1	SE,NESW,S2NW;	

.

^.

Input Parameters for Geographic Report with Land

System Id = CR

Admin State = AZ

Geo State =

Casetype Begins With

Case Disp Txt = AUTHORIZED, CANCELLED, EXPIRED, PENDING, REJECTED, RELINQUISHED, WITHDRAWN

Mer Twp Rng =

Section =

Mtrs = 14 0050N 0060W 012, 14 0050N 0060W 999, 14 0190N 0200W 026, 14 0190N 0200W 034, 14 0190N 0200W 035, 14 0190N 0200W 999, 14 0210S 0150E 007, 14 0210S 0150E 999, 14 0220N 0170W 003, 14 0220N 0170W 004, 14 0220N 0170W 008, 14 0220N 0170W 017, 14 0220N 0170W 999, 14 0230N 0170W 033, 14 0230N 0170W 034, 14 0230N 0170W 999, 14 0270N 0210W 033, 14 0270N 0210W 999

Commodity =

Commodity Txt =

Pending Org =

Pend Org Decode =

Total Rows Returned: 14

NO WARRANTY IS MADE BY BLM FOR USE OF THE DATA FOR PURPOSES NOT INTENDED BY BLM RUN TIME: 04:38 PM

Adm State: AZ

UNITED STATES DEPARTMENT OF INTERIOR BUREAU OF LAND MANAGEMENT GEOGRAPHIC REPORT WITH LAND Sorted by Serial Number

• •

ж

Serial Numb Total Case A										
<u>Casetype</u>	<u>Case Disp</u>	14	0190N	0200W	<u>Sect</u>	<u>Sur Typ</u>	<u>Sur Num</u>	<u>Suff</u>	<u>Subdivision</u>	Act Pend
231106	AUTHORIZED				026 035	FF FF			PART SESESE; PART E2NE,E2SE,E2SWSE;	
Serial Numb Total Case A		1								
<u>Casetype</u>	<u>Case Disp</u>	14	0050N	0060W	<u>Sect</u>	<u>Sur Typ</u>	<u>Sur Num</u>	<u>Suff</u>	Subdivision	Act Pend
281001	AUTHORIZED				012	ALIQ			N2N2;	
Serial Numb Total Case A		3								
<u>Casetype</u>	Case Disp	14	0220N	0170W	<u>Sect</u>	<u>Sur Typ</u>	<u>Sur Num</u>	<u>Suff</u>	Subdivision	Act Pend
380913	EXPIRED				004	ALIQ			NE;	
Serial Numb Total Case A		6								
<u>Casetype</u>	<u>Case Disp</u>	14	0220N	0170W	<u>Sect</u>	<u>Sur Typ</u>	<u>Sur Num</u>	<u>Suff</u>	Subdivision	Act Pend
380913	EXPIRED				004	MNR	;	1	S2S2SE;	
	Serial Number: AZA 029116PT Total Case Acres: 429.560									
<u>Casetype</u>	<u>Case Disp</u>	14	0210S	0150E	<u>Sect</u>	<u>Sur Typ</u>	<u>Sur Num</u>	<u>Suff</u>	<u>Subdivision</u>	Act Pend
220200	AUTHORIZED				007	FF FF		1 2	MS 2404 EXCL E2 OF LEE; LODE;	

RUN	TIME:	04:38 PM	
NUN	I HVIC.	04:38 PM	

Adm State: AZ

UNITED STATES DEPARTMENT OF INTERIOR BUREAU OF LAND MANAGEMENT GEOGRAPHIC REPORT WITH LAND Sorted by Serial Number

. .

Serial Numb Total Case /		029738 970								
<u>Casetype</u>	Case Disp	14	0270N	0210W	<u>Sect</u>	<u>Sur Typ</u>	<u>Sur Num</u>	<u>Suff</u>	Subdivision	Act Pend
286007	AUTHORIZED				033	ALIQ LOTS			E2SE; 1,2,3;	
Serial Numb Total Case /		030979)20								
<u>Casetype</u>	<u>Case Disp</u>	14	0050N	0060W	<u>Sect</u>	<u>Sur Typ</u>	<u>Sur Num</u>	<u>Suff</u>	<u>Subdivision</u>	Act Pend
281001	AUTHORIZED				012	ALIQ			NWNW;	
Serial Numb Total Case A		033383 .300								
<u>Casetype</u>	Case Disp	14	0050N	0060W	<u>Sect</u>	<u>Sur Typ</u>	<u>Sur Num</u>	<u>Suff</u>	<u>Subdivision</u>	Act Pend
286203	AUTHORIZED				012	ALIQ			E2NE,NWNW;	
Serial Numb Total Case A		03338301 .450								
<u>Casetype</u>	Case Disp	14	0050N	0060W	<u>Sect</u>	<u>Sur Typ</u>	<u>Sur Num</u>	<u>Suff</u>	Subdivision	Act Pend
280004	AUTHORIZED				012	ALIQ			E2NE,NWNW;	
Serial Number: AZA 033480 Total Case Acres: 1.000										
<u>Casetype</u>	Case Disp	14	0190N	0200W	<u>Sect</u>	<u>Sur Typ</u>	<u>Sur Num</u>	<u>Suff</u>	Subdivision	Act Pend
293200	EXPIRED				034	ALIQ			NW;	

RUN TIME: 04:38 PM Adm State: AZ	UNITED STATES DEPARTMENT OF INTERIOR BUREAU OF LAND MANAGEMENT GEOGRAPHIC REPORT WITH LAND Sorted by Serial Number	RUN DATE: 07/06/2017 Page 3 of 3
Serial Number: AZA 035145 Total Case Acres: 0.002		
CasetypeCase Disp14289001AUTHORIZED	0220N 0170W <u>Sect</u> <u>Sur Typ</u> <u>Sur Num</u> <u>Suff</u> <u>Subdivision</u> 008 MNR SWNESE;	Act Pend
Serial Number: AZA 035978 Total Case Acres: 1.000		
Casetype Case Disp 14	0230N 0170W <u>Sect</u> <u>Sur Typ</u> <u>Sur Num</u> <u>Suff</u> <u>Subdivision</u>	Act Pend
281009 PENDING	034 ALIQ NESW,NWSE;	Y

,

* . •

DEPARTMENT OF INTERIOR BUREAU OF LAND MANAGEMENT

Input Parameters for Geographic Report with Land

System Id = CR

Admin State = AZ

Geo State =

Casetype Begins With

Case Disp Txt = AUTHORIZED, CANCELLED, EXPIRED, PENDING, REJECTED, RELINQUISHED, WITHDRAWN

Mer Twp Rng =

Section =

Mtrs = 14 0020S 0110W 015, 14 0020S 0110W 999, 14 0090N 0170W 009, 14 0090N 0170W 999, 14 0110N 0010W 021, 14 0110N 0010W 999, 14 0150N 0030E 007, 14 0150N 0030E 999, 14 0190N 0150W 010, 14 0190N 0150W 999, 14 0200N 0140W 018, 14 0200N 0140W 019, 14 0200N 0140W 999, 14 0200N 0150W 013, 14 0200N 0150W 024, 14 0200N 0150W 999, 14 0210N 0200W 033, 14 0210N 0200W 999

Commodity =

Commodity Txt =

Pending Org =

Pend Org Decode =

Total Rows Returned: 22

RUN TIME: Adm State:			UNIT	FED STATES BUREAU GEOGRAP Sorte	OF LANE HIC REP) MANAGE	EMENT H LAND	R	RUN DATE:	07/06/2017 Page 1 of 4
Serial Numb Total Case A		010987 409.100								
<u>Casetype</u>	<u>Case Disp</u>	14	0090N	0170W	<u>Sect</u>	<u>Sur Typ</u>	<u>Sur Num</u>	<u>Suff</u>	Subdivision	<u>Act Pend</u>
285003	AUTHORIZED				009	PROT		1	N2NE,SENE,NENW;	
Serial Numb Total Case A		013138PT 4,649.070								
<u>Casetype</u>	Case Disp	14	0200N	0140W	<u>Sect</u>	<u>Sur Typ</u>	<u>Sur Num</u>	<u>Suff</u>	Subdivision	Act Pend
220100	AUTHORIZED				019	ALIQ			NENE,SESW,NWSE,S2SE;	
Serial Numb Total Case A	· · · · · · · · · · · · · · · · · · ·	013138PT 4,649.070								
<u>Casetype</u>	Case Disp	14	0200N	0150W	<u>Sect</u>	<u>Sur Typ</u>	<u>Sur Num</u>	<u>Suff</u>	<u>Subdivision</u>	Act Pend
220100	AUTHORIZED				013	ALIQ			N2;	
Serial Numb Total Case A		018820).000								
<u>Casetype</u>	<u>Case Disp</u>	14	0200N	0140W	<u>Sect</u>	<u>Sur Typ</u>	<u>Sur Num</u>	<u>Suff</u>	<u>Subdivision</u>	Act Pend
286203	AUTHORIZED				018	ALIQ LOTS			E2SW; 1-4;	
					019	LOTS			1-4;	
Serial Numb Total Case A		018820).000								
<u>Casetype</u>	<u>Case Disp</u>	14	0200N	0150W	<u>Sect</u>	<u>Sur Typ</u>	<u>Sur Num</u>	<u>Suff</u>	<u>Subdivision</u>	Act Pend
286203	AUTHORIZED				024	ALIQ			SESE;	

RUN TIME: Adm State:	04:44 PM AZ		B	D STATES DEF UREAU OF LA EOGRAPHIC F Sorted by	ND MANAG	EMENT H LAND	R	RUN DATE:	07/06/2017 Page 2 of 4
Serial Numb Total Case A									
<u>Casetype</u>	<u>Case Disp</u>	14	0090N 0	170W <u>Sec</u>	<u>:t</u> <u>Sur Typ</u>	<u>Sur Num</u>	<u>Suff</u>	Subdivision	Act Pend
287007	AUTHORIZED			00	9 ALIQ			W2NE,NW,SE;	
Serial Numb Total Case A		25482 60.000							
<u>Casetype</u>	Case Disp	14	0210N 0	200W <u>Sec</u>	<u>t Sur Typ</u>	<u>Sur Num</u>	<u>Suff</u>	Subdivision	Act Pend
231106	AUTHORIZED			03	3 ALIQ LOTS			SESE; 4,9,10;	
Serial Numb Total Case A									
<u>Casetype</u>	<u>Case Disp</u>	14	0090N 0	170W <u>Sec</u>	<u>st</u> <u>Sur Typ</u>	<u>Sur Num</u>	<u>Suff</u>	<u>Subdivision</u>	Act Pend
286203	AUTHORIZED			00	9 FF FF		1 2	PORTION OF N2NE,SENE; PORTION OF NENW;	
Serial Numb Total Case A									
<u>Casetype</u>	<u>Case Disp</u>	14	0200N 0 ⁴	140W <u>Sec</u>	<u>t Sur Typ</u>	<u>Sur Num</u>	<u>Suff</u>	<u>Subdivision</u>	Act Pend
281001	AUTHORIZED			01	B ALIQ LOTS			E2NW,NE; 1;	
Serial Numb Total Case A									
<u>Casetype</u> 281001	<u>Case Disp</u> AUTHORIZED	14 (0200N 0 ⁷	150W <u>Sec</u> 01		<u>Sur Num</u>	<u>Suff</u>	<u>Subdivision</u> NENE;	Act Pend

RUN TIME: 04:44 PM

Adm State: AZ

285004

AUTHORIZED

UNITED STATES DEPARTMENT OF INTERIOR BUREAU OF LAND MANAGEMENT GEOGRAPHIC REPORT WITH LAND Sorted by Serial Number

· · ·

Serial Number: AZA 0335 Total Case Acres: 10.200	32							
Casetype <u>Case Disp</u>	14	0200N	0140W	<u>Sect</u>	Sur Typ Sur Num	<u>Suff</u>	<u>Subdivision</u>	Act Pend
281001 AUTHORIZED				018	ALIQ LOTS MNR		SENW,N2SE; 1,2; SWSWNE;	
Serial Number: AZA 03728 Total Case Acres: 1.000	36							
Casetype Case Disp	14	0200N	0140W	<u>Sect</u>	<u>Sur Typ</u> Sur Num	<u>Suff</u>	Subdivision	Act Pend
285003 PENDING				019	LOTS		3,4;	
Serial Number: AZA 03728 Total Case Acres: 1.000	36							
Casetype Case Disp	14	0200N	0150W	<u>Sect</u>	<u>Sur Typ</u> <u>Sur Num</u>	<u>Suff</u>	<u>Subdivision</u>	Act Pend
285003 PENDING				024	MNR		E2E2SESE;	
Serial Number: AZAR 0002 Total Case Acres: 46.160	061							
Casetype Case Disp	14	0200N	0140W	<u>Sect</u>	Sur Typ Sur Num	<u>Suff</u>	<u>Subdivision</u>	Act Pend
285002 AUTHORIZED				018	ALIQ LOTS		E2SW; 1-4;	Y Y
				019	ALIQ LOTS		1-4; NENW; 1-4;	Y Y Y
Serial Number: AZPHX 0080 Total Case Acres: 1,158.300								
Casetype Case Disp	14	0090N	0170W	<u>Sect</u>	Sur Typ Sur Num	<u>Suff</u>	Subdivision	Act Pend

009

ALIQ

NE;

RUN TIME: 04:44 PM

Adm State: AZ

UNITED STATES DEPARTMENT OF INTERIOR BUREAU OF LAND MANAGEMENT GEOGRAPHIC REPORT WITH LAND Sorted by Serial Number

· · •

Serial Number:	AZPHX 0082297
Total Case Acres:	1.000

<u>Casetype</u>	Case Disp	14	0090N	0170W	<u>Sect</u>	Sur Typ Sur Num	<u>Suff</u>	<u>Subdivision</u>	Act Pend
285007	AUTHORIZED				009	PROT	1	N2NE,SENE;	

PARTIALLY SURVEYED TOWNSHIP 26 NORTH RANGE 21 WEST OF THE GILA AND SALT RIVER MERIDIAN, ARIZONA

MOHAVE COUNTY

STATUS OF PUBLIC DOMAIN LAND AND MINERAL TITLES

INDEX TO SEGREGATED TRACTS

RESURVEY GRIDBLAL SURVEY TRACT ID T R DEC SUDDIVISION

6 (629a)	5 (639a)	AP 025604 P.V 100	4 3959 ¹ 3 3956 2 3954 ¹ 1 3951 <i>933939</i> <i>933939</i> <i>Paix 037713</i> <i>WD Recon</i> <i>All Ma</i>	4 3951 3 J959 2 3955 1 3971	4 1977 2 3964 2 3990 1 3997
7 (632a)	8	9	10	H PHL 077713 VB Recon All Mn	12
8 (6330)	17	16	15	14	13 PHK 077713 VD Recon All Min
3851 3855 3857 19 3857 (Man Colys) All 2559 A VD Recon 4 13/40 VD Recon	20	21 A 13140 A 20539 VD Recon VD Recon	22 11258012 Д.Г. Ан Мал	23 PHF (2771)3 VD Re: con Ali Men	24
38 64 2 18 69 3 38 73 4 38 79	29 A 13140 WD Frecon	26	27	26	25 PHX 07713 VD Recon
2 38 88 3 38 92 4 38 98 4 3	(Min Cinty) A 10806 Rescon to US PCCD Rencon	AR 017325 WD Recon Al Mn 33 40 017325 WD Recon 41 Man 41 1459 WD Recon 41 Man	34	35	36 1123659 D/C Fa

			L _ L			4
	L	-				4
						-
						4
						1
		_				
	L			1		
						_
]
FOR O	RDERS E	FFECT	ING DIS	POSAL OF	USE OF	
				AWN FOR		
-	NS WAT		0/08 (THER PU	LIC PUR	POSES.
				LANEOUS		
NET A						
DIST	80 2					
	NO 2 NG DIST.	NO. 2.				
GRAZIN	G _0157.	NQ. 2.				
GRAZIN		NQ. 2.				
GRAZIN MOS SK	6 <u>0(57</u>					
GRAZIN MOS SK	G _0157.					
<u>MOS 50</u>	6 <u>0(57</u>					
GRAZIN MOS SK	6 <u>0(57</u>					
GRAZIN MOS SK	6 <u>0(57</u>					
GRAZIN MOS SK	6 <u>0(57</u>			2		
GRAZIN MOS SK	6 <u>0(57</u>					
GRAZIN MOS SI	6 <u>0(57</u>					
GRAZIN MOS SK	6 <u>0(57</u>					

CURRENT TO		
1/18/1998	JB	
/27/2000	JB	
0/14/2000	JB	
	· · · ·	
		-

SCALE 10 6 0 10 20 50 30 chains to the insh

TOWNSHIP 91/2 NORTH RANGE 4 EAST OF THE GILA AND SALT RIVER MERIDIAN, ARIZONA

YAVAPAI COUNTY

STATUS OF PUBLIC DOMAIN LAND AND MINERAL TITLES

INDEX	10	SŁ	GREGA	TED TRACTS						
RESURVEY		ORIGINAL SURVEY								
TRACT NO	1	R	SEC	SUBD VISION						
		1								
		1	+ +-							
		·								
		<u> </u>	+							
			<u> </u>							
			1 1							

FOR ORDERS AFFECTING DISPOSAL OR	USE OF
UNIDENTIFIED LANDS WITHDRAWN FOR O	CLASSIFICATION,
MINERALS, WATER AND/OR OTHER PUB	LIC PURPOSES,
REFER TO INDEX OF MISCELLANEOUS D	

All Tp included in Wdi Tonto NF EO 6882 10/22/1934

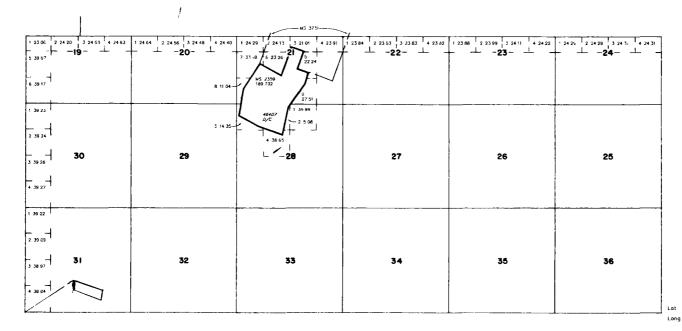
All Tp included in Determination Area PL 167

MD5 98 SW

	-20110	10/27/195	 	
-			 	
_			 	
			 	~
_				
_			 	
-				
_			 	-
_			 	
			 	_
-			 	
_			 	

3	4 09	'66"N
11	1 53'	00°w

CURRENT TO	та	GSR Mer
8-8-2008	PV	T_ <u>9½</u> N
0 0 2000		ir 4 E



SCALE in chains

WARNING STATEMENT This plot is the Weak a Record of This, and should be used city as a graphic display of the Tommany survey data Recsolution of the state of the tommany survey data and effected by lateral movements of runes or other bodies of water effect to the codatrif survey of officion survey notamation

UNSURVEYED TOWNSHIP 6 NORTH RANGE 14 WEST OF THE GILA AND SALT RIVER MERIDIAN, ARIZONA

PROTRACTION DIAGRAM NO 15 OFFICIALLY FILED 12/7/1959

LA PAZ COUNTY

STATUS OF PUBLIC DOMAIN LAND AND MINERAL TITLES

INDEX TO SEGREGATED TRACTS					
RESURVEY			ORIGINA	L SURVEY	
TRACT NO	τ	R	SEC	SUBD VISION	
		[
		1			
		1			
		<u> </u>	+-+-		
		i –			
		⊢	++-		

FOR ORDERS AFFECTING DISPOSAL OR USE OF
UNIDENTIFIED LANDS WITHDRAWN FOR CLASSIFICATION,
MILLERALS, WATER AND/OR OTHER PUBLIC PURPOSES,
REFER TO INDEX OF MISCELLANEOUS DOCUMENTS
Grozing Dist No 2
405 382 NE
······
· · · · · · · · · · · · · · · · · · ·
···· · · · · · · · · · · · · · · · · ·

CURRENT 10	ы	GSR Mer
5-18-2009	PV	T <u>6 N</u> R 14 W

		LA PAZ Lake havasu	COUNTY FIELD OFFICE	. <	N
6 (612)	5	4	3	(573)	HS 7997 HC Pure US 3937 2041 Janog D,TC
7 (614)	8	9	10	11	12 (632)
18 (617)	17	16	15	14	13
19 (619)	20	21	22	23	24
30 (622)	29	28	27	26	25
31 (624)	32	33	34	35	36 1.1873 173

WARNING STATEMENT This plot is the Super Secret of This and spuced be used of y is a propher deals secret of This advery rate. Records hered on ont reflect the changes which may have been effected by idlered movements of rivers or other bodies of wolds feetre to be calculated and the first of rivers or other bodies of wolds

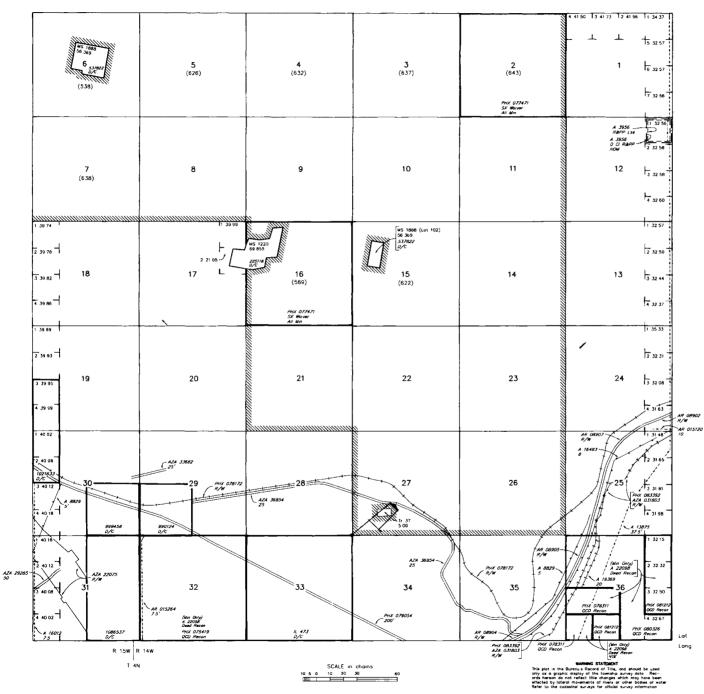
PARTIALLY SURVEYED TOWNSHIP 5 NORTH RANGE 14 WEST OF THE GILA AND SALT RIVER MERIDIAN, ARIZONA

PROTRACTION DIAGRAM NO 15 OFFICIALLY FILED 12/7/1959

1

LA PAZ COUNTY


STATUS OF PUBLIC DOMAIN LAND AND MINERAL TITLES



 INDEX TO SEGREGATED TRACTS

 HESHRATY
 ORIGNAL SURVEY

 TRACT NO
 1
 R
 SEC
 SUBDIVISION





1

 CURRENT TO
 LT

 4-19-2016
 PV
 T
 5 N

 R
 14 W

TOWNSHIP 18 SOUTH RANGE 23 EAST OF THE GILA AND SALT RIVER MERIDIAN, ARIZONA

COCHISE COUNTY

STATUS OF PUBLIC DOMAIN LAND AND MINERAL TITLES

4 40 75 ¹	3 44 24 2 44 52 1 44 82	4 45 00 3 45 15 2 45 23 1 45 38	4 45 48 3 45 62 2 45 74 45 88	4 45 97 3 46 04 2 46 10 1 46 17	4 46 18 3 46 14 46 10 1 46 06	4 46 10 3 46 24 2 46 36 1 46 50
- 5 36 95 +		- + + +			- <u> </u>	
- _{36 83} -	6	5	4	3 3 3 4 4 5 4 5 5 5 5 5 5 5 5	AZA 52377 Prop Well Coronado NF	I
-, 36 70						
1 35 65						
2 36 69						
3 36 71	7	8	9	10	11	12
- ₄ 36 75 -						
1 36 78						
- _{36 80} -						
-, _{3 36 84} ⊣	18	17	16	15	14	13
4 35 89	5 38 31 1 6 38 40 7 38 49	1 38 55 T 2 38 56 T 3 38 58 T 4 38 59	1 38 63 7 38 71 3 32 77 4 38 85	1 39 02 T2 39 30 T3 59 56 T4 39 d6		
1 36 88		<u></u>	ll.	I		
 2 36 89 -	-					
- 3 36 89 H	19	20	21	22	23	24
- 36 90 -			841307 D/C			MS 635 17 89
· 36 84	•••••••••••••••••••••••••••••••••••••••		+ +		· · · · · · · · · · · · · · · · · · ·	1 40 04 1
2 36 72						
3 36 60	30	29	28	27	26	45 13 29 38 45 1383 20 58
4 36 48	1113643 D/C Au Min	55 '2 D.C	55 21 D/C			
1 36 51						
 2 36 94						
	31	32	33 # 65 0/C	34	35	36
4 37 79	961893 D/C All Min	SG 1/13/1912	511345 623655 D/C D/C	55 15 D/C		1 40 33 72 40 54 73 40 76 74 40 97 - 60 2630 Hell Coronado Nr Lot

INDEX TO SEGREGATED TRACTS RESURVEY ORIGINAL SURVEY TRACT NO T R SEC SUBDIVISION 1

FOR ORDERS AFFECTING DISPOSAL OR USE OF
INIDENTIFIED LANDS WITHDRAWN FOR CLASSIFICA ITON,
MINERALS, WATER AND/OR OTHER PUBLIC PURPOSES,
REFER TO INDEX OF MISCELLANEOUS JOCUMENTS
DIST NO 4
MDS 790 NE
191 SE
·

31 49'00"N 109 57 00"W

Long

 CURRENT TO
 BT

 5-29-2003
 PV

 R
 23 E

WARNENC STATEMENT This plat is the Boreau Record of The and should be used and the state of the state effects by lated movements of twee or other bodes of eater Refer to the collaboration stares are official survey information

UNSURVEYED TOWNSHIP 4 NORTH RANGE 13 WEST OF THE GILA AND SALT RIVER MERIDIAN, ARIZONA

PROTRACTION DIAGRAM NO 19 OFFICIALLY FILED 12/07/1959 LA PAZ COUNTY T 5N R 13W R 12W _ AZA 36858 33 6 5 2 1 Lot 1738 (MS) 392 251 (591) (616) (452) (612) (610) 486 2 PMX 075582 SX Warver All Min AZA 36858 33 45243 0/C 7 8 9 10 11 12 (613) (588) (590) Lot 1079 (MS) 6 31 23662 UA 18 17 16 15 14 13 (614) (634) Lot 1080 (MS) 38 339 2366/ D/C PHX 077478 SX Worver All Man 19 20 21 22 23 24 (614) (573) AZA 36858 33 **30** (615) 29 27 (627) 26 (638) 25 28 AZA 36853 31 33 34 35 36 32 (615) PHX 077470 SX Waiver All Min PHX 075583 SX Waiver All M.n PHX 075583 SX Warver All Min

STATUS OF PUBLIC DOMAIN LAND AND MINERAL TITLES

INDEX TO SEGREGATED TRACTS								
RESURVEY	ORIGINAL SURVEY					SURVEY ORIGINAL SURVEY		
TRACT NO	Ţ	R	SEC	SUBDIVISION				

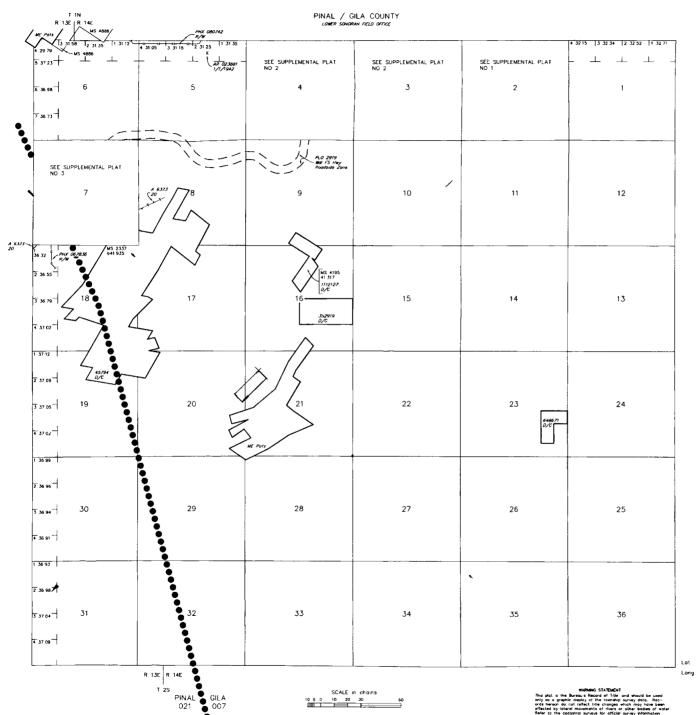
FOR ORDERS AFFECTING DISPOSAL OR USE OF
UNIDENTIFIED LANDS WITHDRAWN FOR CLASSIFICATION
MINERALS, WATER AND/OR OTHER PUBLIC PURPOSES,
REFER TO INDEX OF MISCELLANEOUS DOCUMENTS
Grazing Dist No 3
MDS 364 NE
365 NW
366 SE

CURRENT TO	LT	GSR Mer
3-28-2016	ACAD	T4 N
5-20-2010		R 13 W

SCALE in chains 10 5 0 10 20 30 60

This plot is the Bureou's Record of Tills, and should be used only as a graphic display of the township survey data. Records have and a not relistic tills changes which may have been effected by interal movements of rivers or other bades of water Refer to the coddstrid survey information.

TOWNSHIP 1 SOUTH RANGE 14 EAST OF THE GILA AND SALT RIVER MERIDIAN, ARIZONA



STATUS OF PUBLIC DOMAIN LAND AND MINERAL TITLES

INDEX TO SEGREGATED TRACTS					
RESURVEY			ORIGIN	AL SURVEY	
TRACT NO	7	R	SEC	SUBDIVISION	
				-	
		-			
			1		
			$ \rightarrow $		

	FIED (ANDE MATHORANAL FOR OLAPPICET TO
	FIED LANDS WITHDRAWN FOR CLASSIFICATION
MINERAL	S, WATER AND/OR OTHER PUBLIC PURPOSES,
REFER T	O INDEX OF MISCELLANEOUS DOCUMENTS
MDS 650	
651	
652	SW
All Tp in	cluded in Woll Tonto NF PLO 924 10/23/195.
44 T	
12/31/19	cluded in Determination Area PL 167 AR 0236 250
12/31/13	
рнх ово	742 R/W Reservoir and Pipeline
	5 Lots 2-4
	5 Lot 1
	29 SW1/4SW1/4
	30 51/25E1/4, SE1/4NE1/4, E1/2SE1/4
546.0	NW1/4SE1/4 SW1/4NE1/4
Sec 3	
000 0	NE1/4SW1/4, SW1/4NE1/4
Sec	32 W1/2
AZA 336	48 Proposed Wdi NOM
	Part of Lot 2, Lot 3, Lots 7-10,
	E1/2SW1/4SW1/4SW1/4,
	51/2N1/2NW1/4SE1/4NW1/4, SE1/4SW1/4SW1
	SW1/4SE1/4NW1/4, S1/2NW1/4SE1/4NW1/4
	W1/2E1/25W1/4, SW1/4SE1/4NW1/4
	S1/2NW1/4SE1/4NW1/4, W1/2E1/2SW1/4
	S1/2N1/2NW1/4SE1/4NW1/4, SE1/4SW1/4SW1
	E1/2SW1/4SW1/4SW1/4
Sec 1	8 Lots 1 and 2,
	Part E1/2NW1/4 excluding MS 2337
	·

33 17'28"N

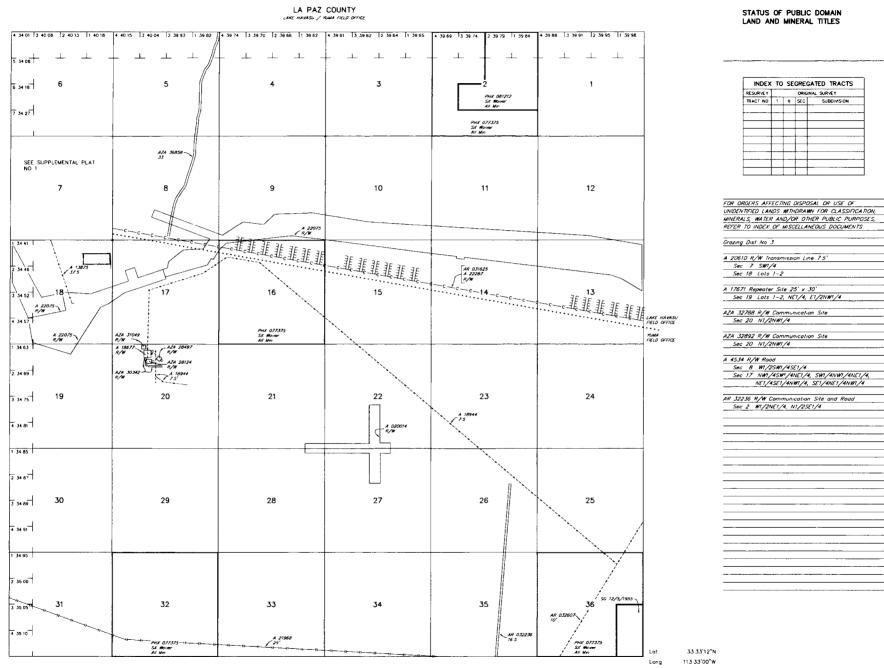
110 49'17"W

 CURRENT TO
 DSB
 GSR Mer

 3-1-2011
 ACAD
 T
 1 S

 R
 14 E
 R
 14 E

TOWNSHIP 3 NORTH RANGE 13 WEST OF THE GILA AND SALT RIVER MERIDIAN, ARIZONA



SCALE in chains

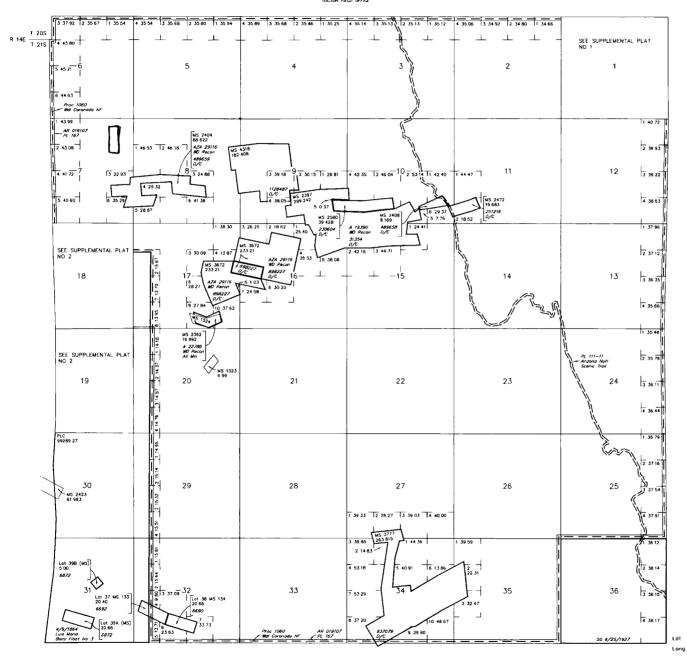
WARSHIG STATEGET This plot is the Bureous Record of This, and should be used only as a graphic display of the township survey data. Recrads heredo to and reflect tills changes which may have been effected by lateral movements of meets or other bodies of eater Refer to the codistric surveys for official survey information

CURRENT TO	LT	GSR Mer
9-1-2016	ACAD	T <u>3 N</u>

TOWNSHIP 21 SOUTH RANGE 15 EAST OF THE GILA AND SALT RIVER MERIDIAN, ARIZONA

SANTA CRUZ COUNTY

STATUS OF PUBLIC DOMAIN LAND AND MINERAL TITLES



SCALE in chains 10 5 0 10 20 30 INDEX TO SEGREGATED TRACTS
RESURVEY
ORIGINAL SURVEY
TRACT NO
T
R
SEC
SUBDIVISION

FOR ORDERS AFFECTING DISPOSAL OR USE OF

MINE	RALS, WATER AND/OR OTHER PUBLIC PURPOSES,
	R TO INDEX OF MISCELLANEOUS DOCUMENTS
	686 NE
	687 NW
	688 SW
	689 SE
	· · · · · · · · · · · · · · · · · · ·
	· · · · · · · · · · · · · · · · · · ·
-	
-	
	· · ·
_	
·	· · · · · · · · · · · · · · · · · · ·



WARNING STATEDENT This plut in the Burnel's Record of Tills and should be used over a set of the state of the state of the state over here of the state of the state of the state of the state of here of the state of the state of the state of the state Refer to the calastrial surveys for official survey information 110 45'52"W

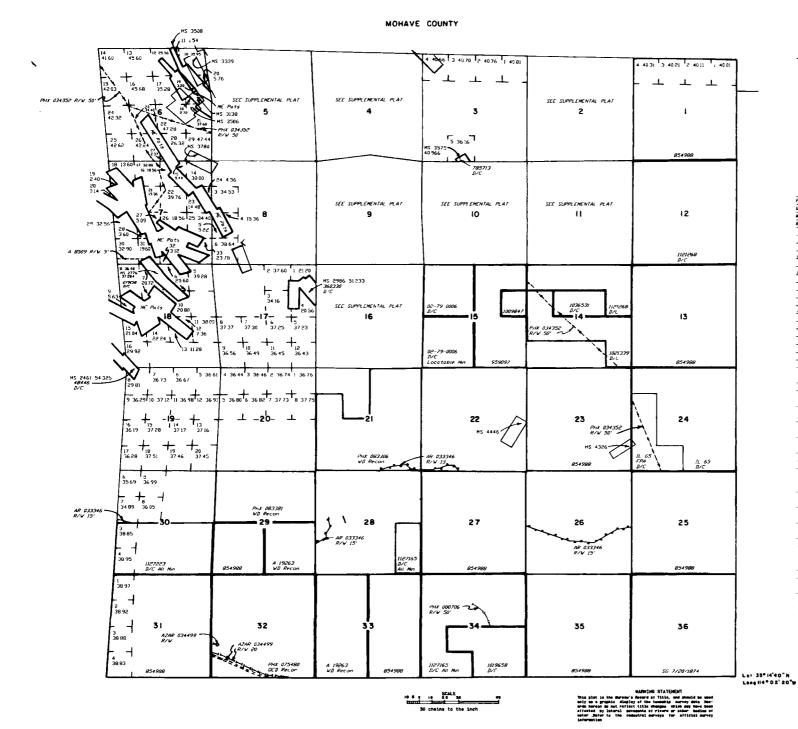
 CURRENT TO
 NW
 GSR Mer

 4-7-2015
 ACAD
 T
 21 S

 R
 15 E
 R

TOWNSHIP 22 NORTH RANGE 17 WEST OF THE GILA AND SALT RIVER MERIDIAN, ARIZONA

STATUS OF PUBLIC DOMAIN LAND AND MINERAL TITLES



FOR ORDERS EFFECTING DISPOSAL OR USE OF
UNIDENTIFIED LANDS WITHDRAWN FOR CLASSIFICATION
NINERALS, WATER AND/OR OTHER PUBLIC PURPOSES.
REFER TO INDEX OF MISCELLANEOUS DOCUMENTS
DIST NO 2
GRAZING DIST NO 2
MDS 431 NE
432 NV
433 SV
434 SE
ALA 24026 R/V 10'
Sec 21, SI/2SE1/4
Sec 22, 51/25W1/4 Sec 26, N1/251/2
· · ·
· · · ·

 MOHAVE COUNTY

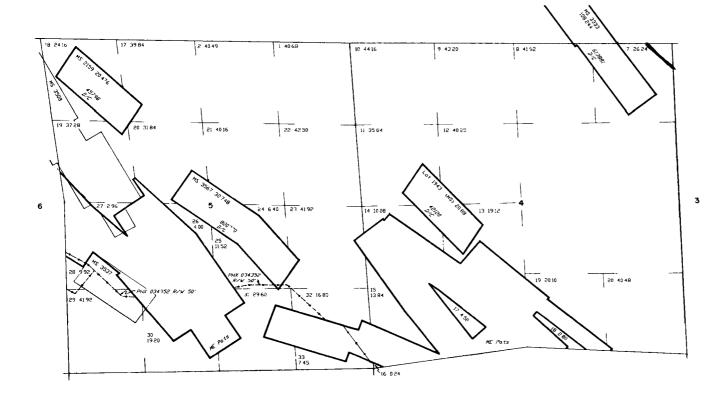
STATUS OF PUBLIC DOMAIN

MTP SUPPL Sec 4,5

R	Tere T	
	R SEC SUBDIVI	SUBDIAIBION
	LT	
Ι.	ΙI	
1		
L.,	L	
I		
T		

FOR ORDERS EFFECTING DISPOSAL OR USE OF UNIDENTIFIED LANDS WITHORAWN FOR CLASSIFICATION. MINERALS, WATER AND/OR OTHER - RUNG- FURPOSES, REFER TO INDEX OF MISCELLANEOUS DOCUMENTS

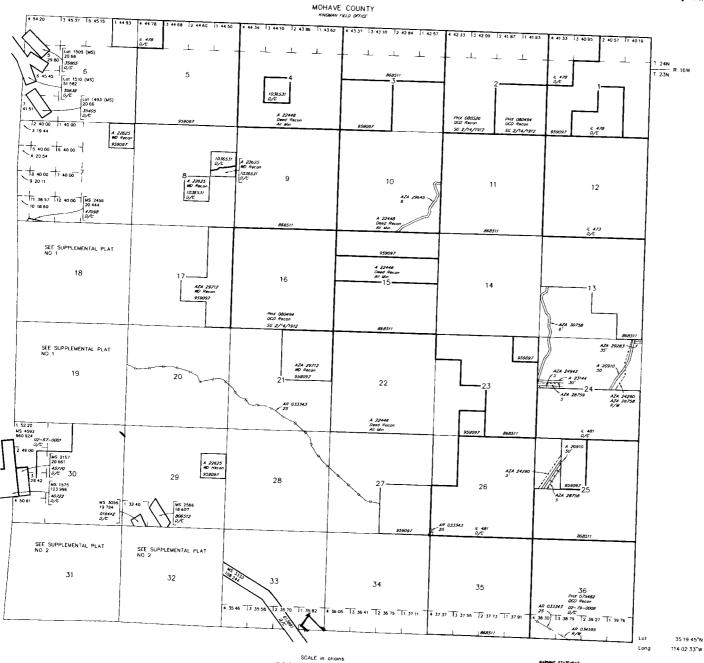






9

TOWNSHIP 23 NORTH RANGE 17 WEST OF THE GILA AND SALT RIVER MERIDIAN, ARIZONA



10 5 0 10 20 30 60

1

STATUS OF PUBLIC DOMAIN LAND AND MINERAL TITLES

INDEX	TC) SE	GREGA	TED TRACTS
ESURVEY	ORIGINAL SURVEY			
TRACT NO	T	R	SEC	SUBDIVISION
		-	1-1-	
			+-+	
		-		
	-		+ +	
	_	_	1-1-	
		-		
	- +		- +-	

FOR ORDERS AFFECTING DISPOSAL OR USE OF UNIDENTIFIED LANDS WITHDRAWN FOR CLASSIFICATION. MINERALS, WATER AND/OR OTHER PUBLIC PURPOSES REFER TO INDEX OF MISCELLANEOUS DOCUMENTS Grozing Dist No 2 MOS 435 NW 436 SW

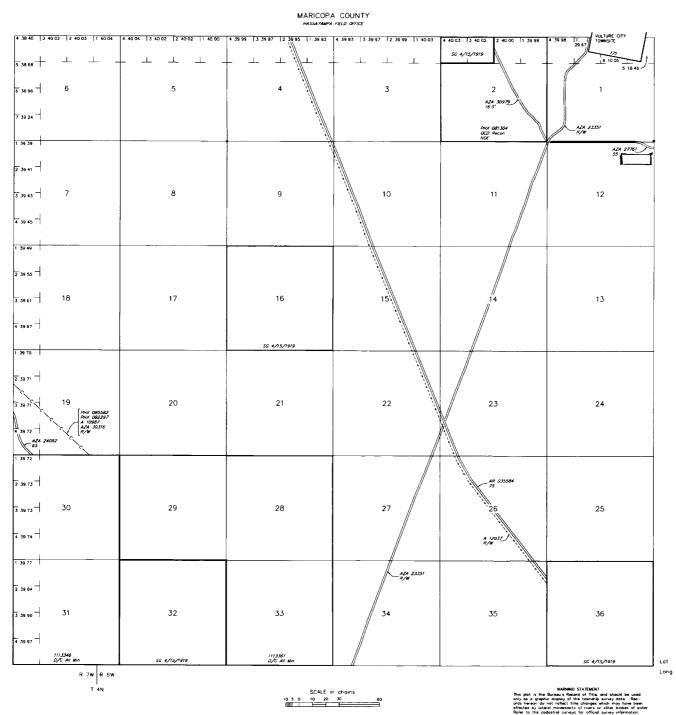
35 19 45"N

NG STATEMENT

Bureou's Record of Title and should display of the township survey date of reflect title changes shich may h i movements of rivers or other bode

CURRENT TO NW GSR Mer ACAD T ____ 23 N 5-5-2015 17 W R

TOWNSHIP 5 NORTH RANGE 6 WEST OF THE GILA AND SALT RIVER MERIDIAN, ARIZONA



STATUS OF PUBLIC DOMAIN LAND AND MINERAL TITLES

INDEX TO SEGREGATED TRACTS						
RESURVEY			ORIGIN	AL SURVEY		
TRACT NO	T R SEC			SUBDIVISION		
		<u> </u>	11			
		-				
		-	+			
		<u> </u>	+			
			<u>↓</u>			

INIDENTIFIED LANDS WITHDRAWN FOR CLASSIFICATION
MINERALS, WATER AND/OR OTHER PUBLIC PURPOSES
REFER TO INDEX OF MISCFILANFOUS DOCUMENTS
Grazing Dist No 2
···· ·································
·····
· · · · ·

33 43'29"N

112 49 43 W

Γ	CURRENT TO	BT	GSR	Mer
	3-25-2010	ACAD	Т	<u>5 N</u>
L	3-23-2010		R	6 W

TOWNSHIP 27 NORTH RANGE 21 WEST OF THE GILA AND SALT RIVER MERIDIAN, ARIZONA

MOHAVE COUNTY

STATUS OF PUBLIC DOMAIN LAND AND MINERAL TITLES

INDEX TO SEGREGATED TRACTS

R SEC

1

FOR GRDERS AFFECTING DISPOSAL OR USE OF

REFER TO INDEX OF MISCELLANEOUS DOCUMENTS

UNIDENTIFIED LANDS WITHDRAWN FOR CLASSIFICATION,

MINERALS, WATER AND/OR OTHER PUBLIC PURPOSES

ORIGINAL SURVEY

SUBDIVISION

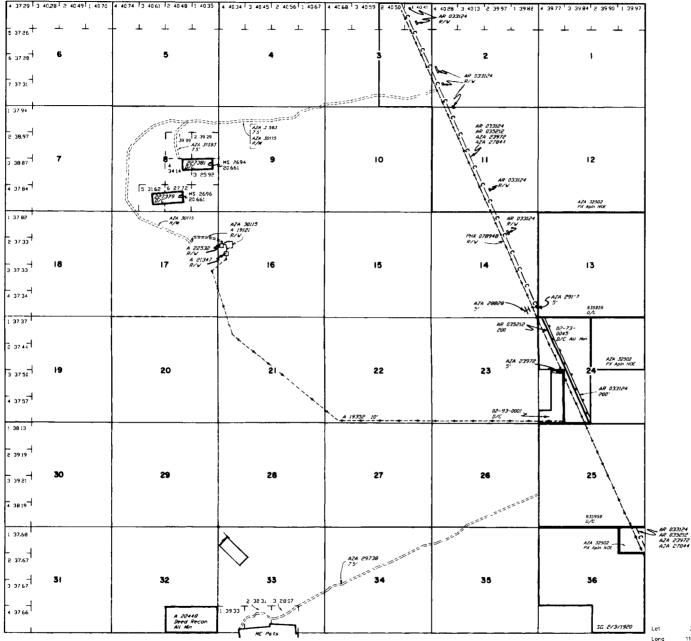
RESURVEY

TRACT NO

DIST NO 2

MDS 504 NW

GRAZING DIST NO 2



SCALE in chains

10 5 0 10 2ⁿ 30 60

35 40'31' N

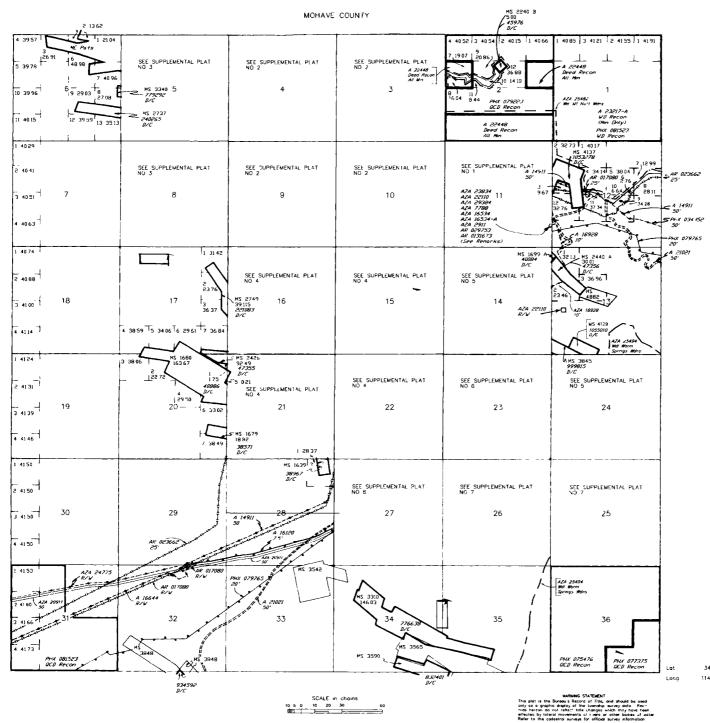
display of the township survey dots in the ineffect title changes which may have been movements of rivers or other badies of wa 114 28 52"W

 CURRENT TO
 GS
 GSR
 Mer

 3-31-2004
 PV
 T
 _27 N

 R
 21 W
 R
 21 W

TOWNSHIP 19 NORTH RANGE 20 WEST OF THE GILA AND SALT RIVER MERIDIAN, ARIZONA



1 ----

STATUS OF PUBLIC DOMAIN LAND AND MINERAL TITLES

INDEX TO SEGREGATED TRACTS						
ORIGINAL SURVEY						
R	SEC	SUBDIVISION				
T						
1						
+	++					
+						
+	+++					
		ORIGIN				

FOR ORDERS AFFECTING DISPOSAL OR USE OF

UNIDENTIFIED LANDS WITHORAWN FOR CLASSIFICATION,
MINERALS, WATER AND/OR OTHER PUBLIC PURPOSES,
PEFER IO INDEX OF MISCELLANEOUS DOCUMENTS
DIST NO 2
GRAZING DIST NO 2
MDS 479 NE
480 NW
481 SW
482 SE
AZA 22110, AZA 23834 AZA 16534 AZA 16534-A,
AZA 2911, AR 031673, AR 029753, AZA 7788,
4ZA 29384 Amended to include Access Road
40' x 4800'
Sec 12 W1/2 SW1/4 SW1/4, SE1/4 SW1/4 SW1/
Sec 13 W1/2 NW1/4 NW1/4, W1/2 SW1/4 NW1/
N1/2 NW1/4 SW1/4
Sec 14 SE1/4 NE1/4
······································

34 59'02"N

114 20'10"W

CURRENT TO GS T 19 N 6-16-2003 20 W R

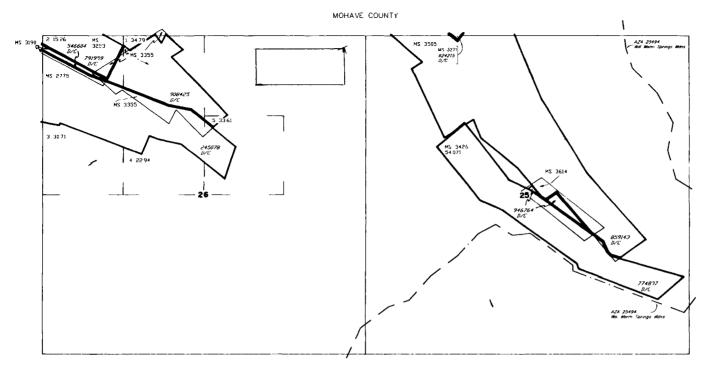
TOWNSHIP 19 NORTH RANGE 20 WEST OF THE GILA AND SALT RIVER MERIDIAN, ARIZONA

STATUS OF PUBLIC DOMAIN LAND AND MINERAL TITLES



ESUPVEY	ORIGINAL SURVEY					
RACT NO	T	R	SEC	SUBDIVISION		
			1			
		_				
+		-				
	-	<u> </u>				

OR ORDERS AFFECTING DISPOSAL OR USE OF
INIDENTIFIED LANDS WITHDRAWN FOR CLASSIFICATION,
NINERALS, WATER AND/OR OTHER PUBLIC PURPOSES,
REFER TO INDEX OF MISCELLANEOUS DOCUMENTS
7/51 NO 2
SRAZING DIST NO 2
5 (AZ/10 DIST NO Z
405 482 SE
· · · · · · · · · · · · · · · · · · ·



 NO 7

 CURRENT TO
 MM

 S-21-2003
 PV

 R
 20 W

MARING STATUENT The plat is the Burneys Record of Tills, and should be used only us a graphic deplay of the torinsity, survey date. Recvicts hereon dis not reflect tills ranges such may have bee effected by lateral movements of ruws or other bodes of a Refer to the codatrial surveys for official survey information

 SCALE in chains

 5
 0
 5
 20

 []]
 []]
 []]
 20

TOWNSHIP 19 NORTH RANGE 15 WEST OF THE GILA AND SALT RIVER MERIDIAN, ARIZONA

MOHAVE COUNTY

STATUS OF PUBLIC DOMAIN LAND AND MINERAL TITLES

4 34 33	3 40 32 2 40 54 1 40 76	4 40 91 3 40 99 2 41 05 1 41 13	4 41 14 3 41 09 2 41 05 1 41 00	4 40 98 3 40 98 2 40 98 1 40 98	4 40 91 3 40 76 2 40 62 1 40 47	4 40 35 3 40 25 2 40 15 1 40 05
			AR 0.356.35 R/W			
5 34 40					┍╴╶┷╴╶┷╴╶╸ ┆	
6 34 56	6	5	4	3	2	
				A 17601 Wel PWR 107		
7 34 72	~	(Min Only) AZA 26359-A WD Recon		A 13138 HD Recon		A /3138 NO Recon WD Recon
1 14 86		AZA 22792-A WD Recon	A 17601 Web PWR 107	WD Recon 896546		HD Recon 959097 959097
1 14 00	AR 034597 R/W					
2 35 00	AR 033063					
	096546	8	9	10		12
3 35 12	Í	0		10		
4 35 26	ا ا					
	A 15138 WD Recon 896546		A 13138 ND Recon 896546		A 13138 MD Recon 959097	
1 35 28				A 13138 WD Recon		
2 35 21	AR 034597 R/W			959097		
3 35 13	18	17 	16	15	14	13
4 35 06		(Un Only) AZA 26359-A WD Recon A 13138				
	L	MD Recon A 13138 A 13139 MD Recon MD Recon 945412	A 22598 Deed Reson All Min	A 13138 A 13138 WD Recon WD Recon 896546 959097		A 13138 MD Recon 959097
1 35 02		_			A 13138 ND Recon ND Recon	33309/
2 35 04					ND Recon ND Recon 959097 959097	
		\$				
3 35 04	19) S0	21	22	23	24
4 35 06		AR 034597 R/W				
	A 13138 MD Recon 896546		A 13138 MD Recon		A 131.38 WD Recon	
1 35 06	896546		896546		995000	
2 35 05						
2 35 05 1	e					
3 35 05	30	29 I	28	27	26	25
	AR 034597	(Min Only)				
4 35 04 ~	//	(Min Only) AZA 26359-A WD Recon A 13138 A 13138 WD Recon		A 13138 WD Recon		A 131.38 WD Recon
1 35 13	//	A 13138 HD Recon HD Recon 896546	+	896546		896546
1						
2 35 31						
3 35 49	31 A 19123 Deed Recon	32 (Mm (niy) A 19123 Deed Recon	33	34	35	36
	PHX 079746	PHX 077979 QCD Recon	(Min Only) A 19123			
4 35 67	(MM (A))) AZA 26359-A HD Recon		Deed Viecon		A 13138 A 13138 MD Recon MD Recon	(Min Only) A 19123 Deed Recon
L (A 13138 HD Recon		РНК 080231 А 13138 GCD Recon MO Recon 896546		MD Recon MD Recon 896546 959097	PHX 075463 OCD Recon

FOR ORDERS AFFECTING DISPOSAL OR USE OF
UNIDENTIFIED LANDS WITHDRAWN FOR CLASSIFICATION,
MINERALS, WATER AND/OR OTHER PUBLIC PURPOSES,
REFER TO INDEX OF MISCELLANEOUS DOCUMENTS
Grazing Dist No 2
· · · · · · · · · · · · · · · · · · ·
· · · · · · · · · · · · · · · · · · ·

34 58'32"N 113 49'15"W

Lat

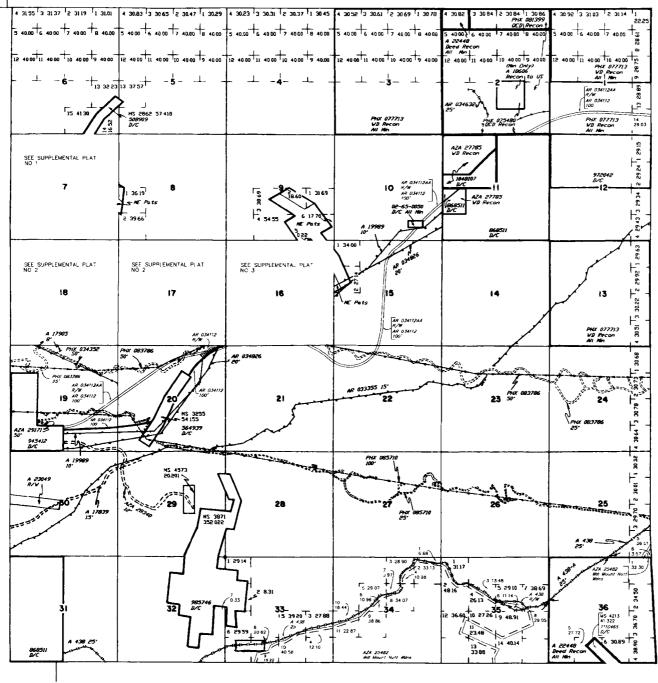
Long

SCALE in chains 18 5 0 10 20 30 60

WARNING STATELIENT This polo is the Bureau's Record of TMs, and should be used only as a graphic display of the formathy survey dots. Recnormality of the state of the state of the state of the effected by lateral movements of news or other bodies of water Refer to the cabatert surveys for official survey information

TOWNSHIP 21 NORTH RANGE 20 WEST OF THE GILA AND SALT RIVER MERIDIAN, ARIZONA

MOHAVE COUNTY



STATUS OF PUBLIC DOMAIN LAND AND MINERAL TITLES

INDEX	TO	SE	GREGA	TED TRACTS
RESURVEY			ORIGIN	AL SURVEY
TRACT NO	Ŧ	R	SEC	SUBDIVISION
		í		
		1		
		<u>-</u>	† † -	
		f		
			++-	

INIDEN TIFIËL	D LANDS WITHDRAWN FOR CLASSIFICATION
INERALS.	WATER AND/OR OTHER PUBLIC PURPOSES.
	NDEX OF MISCELLANEOUS DOCUMENTS
	ben di madecentedas padamento
ST NO 2	
V37 NU Z	
RAZING DIS	57 NO 2
IDS 487 N	*
488 SI	¥
489 St	
ANDS PATH	NTED UNDER SWALL TRACT ACT ARE NOT
	NERAL ENTRY-ARE SUBJECT TO MINERAL
	T SECTION 10
CASING AL	1 3201104 10
	- 44 401 (T + +
	R/W 10' (Tel, Buried Cabie)
Sec 12	Lot 4. SW1/4SE1/4
Sec 13	NW1/4NE1/4, E1/2NW1/4, SW1/4NW1/4
	NW1/45W1/4
Sec 14	E1/2SE1/4, SW1/4SE1/4
Sec 20	SE1/4SW1/4, S1/2SE1/4
Sec 21	S1/2SW1/4, N1/2SE1/4, SW1/4SE1/4
Sec. 22	S1/2N1/2. NW1/45W1/4
Sec 23	NW1/4NE1/4, E1/2NW1/4, SW1/4NW1/4
Sec 29	N1/2NW1/4, N1/2N1/2NE1/4
Sec 30	E1/2NE1/4, SW1/4NE1/4, E1/2SW1/4,
	SW1/4SW1/4, NW1/4SE1/4
	311/4311/4, 101/4321/4
	R/W 5' (Fiber Optic)
Sec 12	Lot 4, SE1/4SW1/4SE1/4
Sec 13	NW1/4NE1/4, VE1/4NW1/4, S1/SNW1/4.
	NW1/45W1/4
Sec 14	S1/2SE1/4
Sec 20	SE1/4SE1/4SW1/4, S1/2S1/2SE1/4
Sec 21	\$1/25W1/4, N1/25E1/4, SW1/4SE1/4
Sec 22	31/2N1/2
Sec 23	NW1/4NE1/4, 51/2NW1/4, NE1/4NW1/4
Sec 29	N1/2NW1/4, NE1/4NE1/4
Sec 30	E1/2NE1/4, 5W1/4NE1/4, E1/25W1/4,
	SW1/4SW1/4, NW1/4SE1/4

Lat Long
 35 09'07"N
 CURRENT TO
 CS

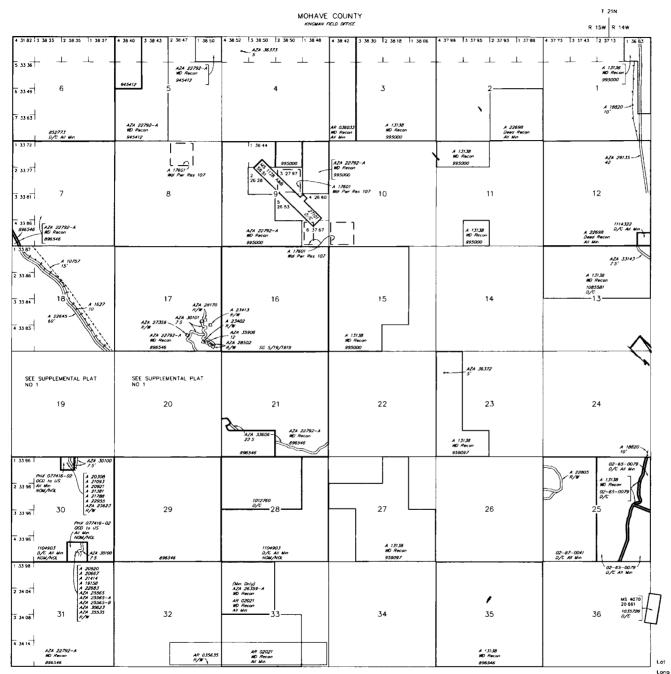
 114 21'38"W
 4-30-2003
 PV
 T
 21 N

 R
 20 W
 R
 20 W
 10 W

٠

WARNING STATEMENT This plot is the Bureou's Record of Illia and should be used only as a graphic display of the toenship survey data. Record, hereon do nat reflect title charges which may have been effected by lateral movements of inversion at the todes of water Refer to the codestrate gurveys for afficial survey reformation.

TOWNSHIP 20 NORTH RANGE 15 WEST OF THE GILA AND SALT RIVER MERIDIAN, ARIZONA



STATUS OF PUBLIC DOMAIN

INDEX	то	SE	GREGA	TED TRACTS	
RESURVEY		ORIGINAL SURVEY			
TRACT NO	۲	R	SEC	SUBDIVISION	
		-			
		-	+		

......

FOR ORDERS AFFECTING DISPOSAL OR USE OF
UNIDENTIFIED LANDS WITHDRAWN FOR CLASSIFICATION,
MINERALS, WATER AND/OR OTHER PUBLIC PURPOSES,
REFER TO INDEX OF MISCELLANEOUS DOCUMENTS
Grazing Dist No 2
MDS 409 NW
410 SW
411 SE
·····
1 Mart - 18 8 6
·····
· · · · · · · · · · · · · · · · · · ·
\

35'03'45"N

113 49'15"W

 CURRENT TO
 NW
 GSR Mer

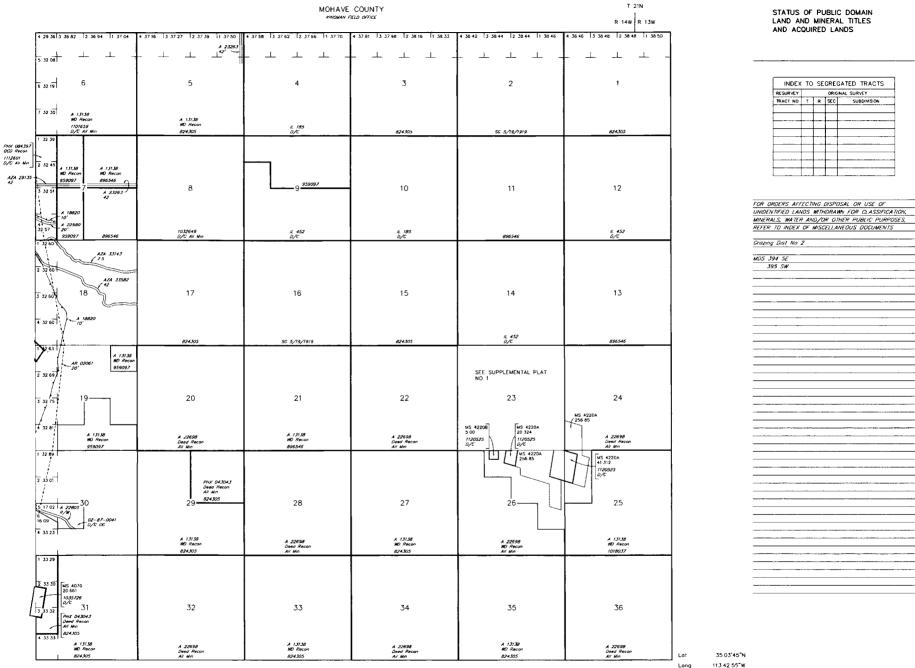
 11-19-2014
 ACAD
 T
 20 N

 R
 15 W

SCALE in chains 60

WARMING STATEMENT This plot is the Bureous a Record of Tale and should be used why as a graphic display of the termanip survey data. Recstar hereous do not reflect this changes which may have been fielded by bateral moments of invest or other books of rater faits to the addettion surveys for official surveys dormation

TOWNSHIP 20 NORTH RANGE 14 WEST OF THE GILA AND SALT RIVER MERIDIAN, ARIZONA



113 42 55"W

GSR Mer CURRENT TO NW T ____ N ACAD 2-10-2014 R 14 W

STATUS OF PUBLIC DOMAIN

INDEX TO SEGREGATED TRACTS

ORIGINAL SURVEY T R SEC

SUBDIVISION

AND ACQUIRED LANDS

RESURVEY

TRACT NO

395 SW

SCALE in chains 10 5 0 10 20 30 000

WARNING STATEMENT This plot is the Bureau's Record of Tute and should be used and graphic display of the thanmating survey data. Rec-solution of the state of the state of the state of the effected by lateral movements of rivers of other backes of and Refer to the constraint surveys for official survey information

UNSURVEYED TOWNSHIP 11 NORTH RANGE 1 WEST OF THE GILA AND SALT RIVER MERIDIAN, ARIZONA

PROTRACTION DIAGRAM NO 16 OFFICIALLY FILED 12/07/1959

YAVAPAI COUNTY HASSAYANPA FIELD OFFICE

STATUS OF PUBLIC DOMAIN LAND AND MINERAL TITLES

INDEX TO SEGREGATED TRACTS

TRACT NO T R SEC SUBDIVISION

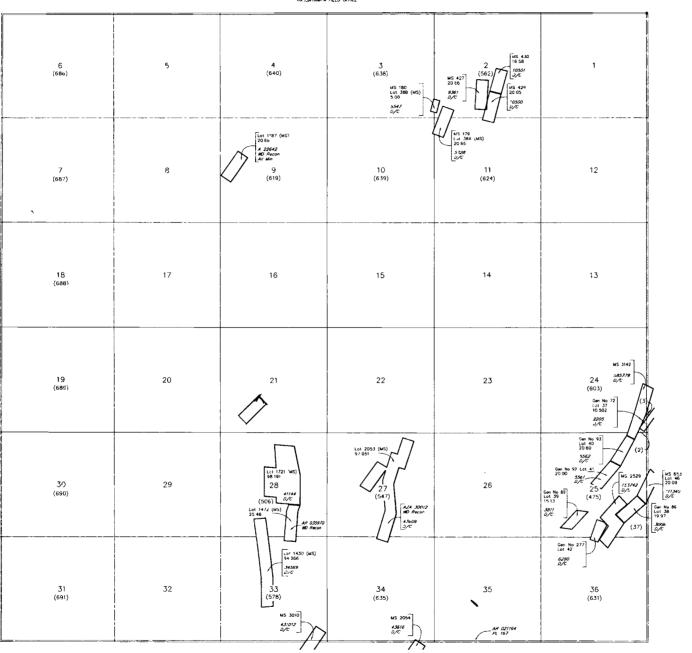
- T

FOR ORDERS AFFECTING DISPOSAL OR USE OF UNIDENTIFIED LANDS WITHDRAWN FOR CLASSIFICATION, WINERALS, WATER AND/OR OTHER PUBLIC PURPOSES, REFER TO INDER OF WISCELLANEOUS DOCUMENTS

1

ORIGINAL SURVEY

RESURVEY



MES 214 ME
215 NW
216 SW
215 SW
217 SE
All Tp included in Well Prescott NF Proc 6 10/21/1899
NOTE - Mineral surveys MS 180, MS 427, MS 429, MS 430,
MS 179 Lot V721 (MS), Lot 1472 (MS) and Lot 1430, MS,
reages in affected protracted sections have been
estimated to reflect mineral survey relocations

CURRENT TO	JK	GSR Mer
12-11-2008	ACAD	T <u>11 N</u>
		R 1 W

WARNING STATEMENT uracu's Record of Tillis, and showld be used display of the township survey aoto Rectraffact this chonges which may have been imovements of rivers or other bodies of water storia sur eys for diffical survey information.

SCALE in chains

TOWNSHIP 15 NORTH RANGE 3 EAST OF THE GILA AND SALT RIVER MERIDIAN, ARIZONA

YAVAPAI COUNTY 2 39 80 1 39 80 4 39 85 3 39 94 2 40 03 1 40 12 4 40 14 4010 2 40 06 1 40 02 3 36 72 39 80 39 80 39 80 WE Pars 520348 0/C 655254 D/C 39 84 CPHX 033872 580417 D/L 155 A 7363 1II _L_ 1 _____ 1, 35 77 1' 37 92 10 32 73 783758 0/C 620945 D/C 594693 D/C 537065 D/C 620950 D/C 9 21 25 - ś--6 40 09 + 36 11 + 7 35 05 5 5 6 38 06 AR 026536 5 MA 0 715617 D/C 386568 D/C 68081 D/C or +9 36 86 -+-35 75 717124 C/C 594693 D/C РНХ 086834 -20 - SC 2/14/1912 590594 D/C 71**8828** D,*C 718827 D/C 391 37 18 02-11-0026 D/C 628655 D/C 311140 D/C 646 D/C 521 D/C 2 0 05 -2 37 27 MF Pats 919077 D/C 597241 D/C 628655 D/C 541696 D/C 684784 D/C /58 164 3 25 12 8 7 19 == 3 37 24 6 37 62 ° € 35 3∠ | 4 37 37 4 35 34 434125 0/% 59**4**69 U/C 187 D/C WE Pale +7 37 44 + +40 00 6 36 06 T7 35 83 637062 D/C 71**883**0 D/C IL 198 D/C 717069 D/C 7156.6 D/C 721°37 D/C 78 1 39 81 38 30 36 96 560206 D/C - 2 7 76 ι. Lot 1915(MS) 2 36 79 18 18 35 99 12 02 813150 7 40 36 13 14 2 38 28 1 39 64 17 16 4 36 93 5 37 76 6 37 90 3 37 47 , _{39 75}+ \perp 1 8 40 39 3 17 71 28 5 HES 93 104 42 957165 0/C 55 23 0/C 813150 A 17366 25 4 37 14 3 38 69 2 39 03 1 39 37 1 40 40 1 41 16 HES 331 76 62 2 18 25 5 57 -1 17 17 2 38 38 _A 7966 50' 2 40 40 3 38 47 2 40 90 _ 02-66-9034 9/C Fot & Sod 30 68 0/C 02-80-0027 0/C Rstd Mir 98481 D/C 3 40 40 24 19 - 20 21m 6 39 43 3 40 55 6 39 93 4 3 06 5 3/ 97 4 40 40 + 40 19 7 39 78 A 4490 MD Recon All Min 1 40 38 **890**190 D/C 2 40 32 AZA 24205 MD Recon All 4 n 26 25 29 28 27 -30 40 28 40 22 49 20 40 20 34 35 36 32 33 3 40 20 31 40 20 Proc 1537 Wol Prescott N AR 017821 PL 167

STATUS OF PUBLIC DOMAIN

INDEX	TC	SE	GREGA	TED TRACTS
RESURVEY			ORIGINA	L SURVEY
TRACT NO	T	R	SEC	SUBDIVISION
	-			
		-		
		-		
		<u>+</u> —	++-	
		t	+ $+$	
			┣─┿-	

FOR ORDERS AFFECTING DISPOSAL OR USE OF

UNIDENTIFIED LANDS WITHDRAWN FOR CLASSIFICA ION	ί,
MINERALS, WATER AND/OR OTHER PUBLIC PURPOSES	ì
REFER TO INDEX OF WISCELLANEOUS DOCUMENTS	
MD3 86 NW	
	-
A 8759 R/W 20'	
Sec 1 51/251/2NE1/45W1/4,	
SW' / 4SW1 / 4NW1 / 4SE1 / 4	
	-
	-
	-
	-
	_
	_
	_
	_
	_
	_
	-
	-
	•
	-
	-
	-
	_

34 39'04"N

Lat

Long

111 58'22"W

 CURRENT TO
 DSB
 GSR Mer

 10-6-2008
 PV
 T
 15 N

 R
 3 E

SCALE in chains 10 20 30 (mr i

_ __ _

WARNING STATEMENT Tray plot as the Biracove Resort of Title and should be used only as a graphic cosplay of the township survey data. Recacts nerics do not reflect title changes which may have been effected by lateral maximum fait of rows or other bodies or a woter Revers to the caracteristic ways for official survey information

TOWNSHIP 2 SOUTH RANGE 11 WEST OF THE GILA AND SALT RIVER MERIDIAN, ARIZONA

YUMA / MAROCOPA COUNTY

STATUS OF PUBLIC DOMAIN LAND AND MINERAL TITLES

		YUMA F	OCOPA COUNTY ieud annice			STATUS OF PUBLIC DOMAIN LAND AND MINERAL TITLES
	4 40 08 15 40 08 12 40 08 11 40 08	}		4 40 43 3 40 40 2 40 38 1 40 35		
;a∔ ⊥ ⊥	+	<u>↓</u> <u>↓</u> <u>↓</u> .	+			
₃₈ ⊣ 6	5	4	3	Prix 078158 3X Words 2	1	INDEX TO SEGREGATED TRAC RESARCY ORIGINAL SURVEY TRACT NO 1 R SC SUBOYS
1				PHX 078157 SX Warner Ail Man		
-					•	
- 7	8	9	10	11	12	
-1						FOR ORDERS AFFECTIVE DISPOSAL OR USE UNDENTIFIED LANDS MITHORAMN FOR LAS MORENLS, MITER AND/OR OTHER PUBLIC REFER TO INDER AND/OR DIS DOCU
			·			Grazing Dist No 2
-1						
- 18	17	16	15	14	13	
-		Рнх 079544 Рнх 078159 SX Wover SX Wover Al Min Al Min	+			
-		Ali Ma Ali Ma				
4						
- 19	20	21	22	23	24	
4					•	
+						
-1					Ĭ	
- 30	29	28	27	26	25	
4				,		
+						-
-	PHX 078159 SX Nover Al Man					
- 31	32	33	34	35	36	-
1 1	PhX 078158 SX Wareer Ali Man	Гчнх 085274 ОСД Лессоп SG 2/7/1944			РНК 078159 SX Wolver АН Ма АН Ма АН Ма	Lot 3312.00"N Long 113.20.00"W MARICOPA 01.3 CURRENT TO TA

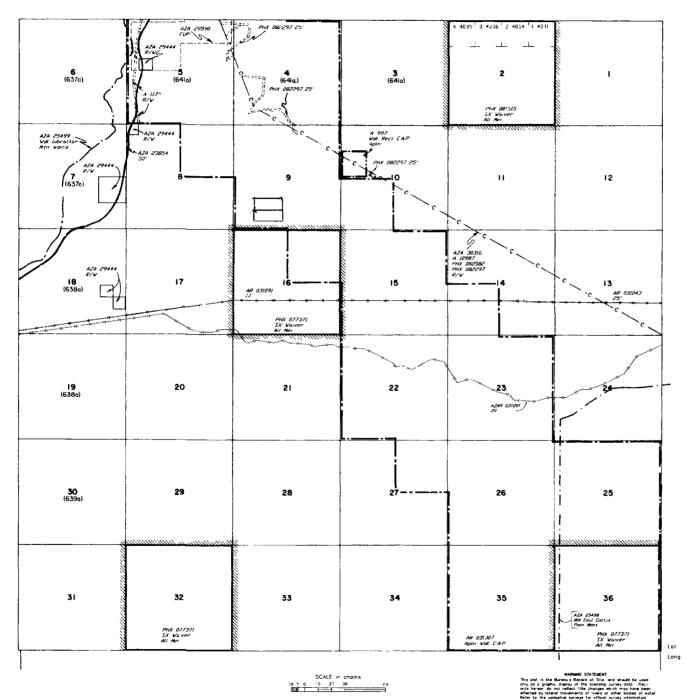
only as a graphic display of the tannship survey data reac-ands hereon do not reflect tills changes which may have been effected by lateral movements of rures or other bodes of water Refer to the cadastral surveys for officiel survey information

GSR Mer T <u>2 S</u> R <u>11 W</u> TA CAD

____ ---

LA PAZ COUNTY

STATUS OF PUBLIC DOMAIN LAND AND MINERAL TITLES



INDEX TO SEGREGATED TRACTS RESURVEY ORIGINAL SURVEY TRACT NO T R SEC SUBDIVISION 1 -----

	D LANDS WITHDRAWN FOR LLASSIFICATION
MINERAL S,	WATER AND/OR OTHER PUBLIC PURPOSES
REFER TO	INDEX OF MISCELLANEOUS DOCUMENTS
PROTRACTI	ON DIACRAM NG 13A
DIST NO 5	
GRAZING DI	ST NO Z
AZA 22075	R/W (CAP)
Sec 4	W1/2NW1/4, SW1/4
Sec 5	E1/2E1/2NE1/4
Sec 9	W1/2NE1/4, NW1/4, SE1/4
Sec 10	
Sec 15	
Sec 16	
Sec 22	
Sec 23	
Sec 26	W1/2, SW1/4SE1/4
Sec 35	N1/2, SE1/4
	N1/2, 3E1/4

34 04'12"N 113 58'30 W

CURRENT TO cs T<u>9N</u> R 17W 4-17-2003

Run Date/Time: 07/13/17 08:45 AM

Name & Address

01 06-17-1902;032STAT0388;43USC416								
Case Type	23120	1: WDL-RE	ECLAMATION					
Commodity	952:	SUBJECT	TO PRIOR RIGHTS					
Case Disposi	ition:	CLOSED	Case File Juris:					

Serial Number AZAR-- 0 031307

%Interest

Serial Number: AZAR-- 0 031307

Int Rel

BR	REGIO	NAL OF	FICE			BOX 61470	BOULDER CITY NV 8	39006	APPLICANT		100.00000000
							Serial	Number:	AZAR	0 0 3 1	307
Mer	Тwp	Rng	Sec	SType	Nr Suff	Subdivision	District/Resource	Area	County		Mgmt Agency
14	0040N	0030W	/ 016	ALIQ		ALL;	HASSAYAMPA FO		MARICOPA		BUREAU OF LAND MGMT
14	0040N	0040W	/ 013	ALIQ		N2,SE;	HASSAYAMPA FO		MARICOPA		BUREAU OF LAND MGMT
14	0040N	0040W	/ 022	ALIQ		SENE,S2;	HASSAYAMPA FO		MARICOPA		BUREAU OF LAND MGMT
14	0040N	0040W	/ 023	ALIQ		SW;	HASSAYAMPA FO		MARICOPA		BUREAU OF LAND MGMT
14	0030N	0050W	/ 018	ALIQ		E2NW;	HASSAYAMPA FO		MARICOPA		BUREAU OF LAND MGMT
14	0030N	0050W	/ 018	LOTS		1,2;	HASSAYAMPA FO		MARICOPA		BUREAU OF LAND MGMT
14	0030N	0060W	/ 013	ALIQ		N2,N2SE;	HASSAYAMPA FO		MARICOPA		BUREAU OF LAND MGMT
14	0030N	0060W	/ 013	LOTS		1-7;	HASSAYAMPA FO		MARICOPA		BUREAU OF LAND MGMT
14	0030N	0060W	/ 014	ALIQ		N2,N2SW;	HASSAYAMPA FO		MARICOPA		BUREAU OF LAND MGMT
14	0030N	0060W	/ 014	FF		1.89 AC OF LOT 8 IN SESW;	HASSAYAMPA FO		MARICOPA		BUREAU OF LAND MGMT
14	0030N	0060W	/ 014	LOTS		2-4,7;	HASSAYAMPA FO		MARICOPA		BUREAU OF LAND MGMT
14	0030N	0060W	/ 015	ALIQ		NESE;	HASSAYAMPA FO		MARICOPA		BUREAU OF LAND MGMT
14	0030N	0060W	/ 015	LOTS		1-8;	HASSAYAMPA FO		MARICOPA		BUREAU OF LAND MGMT
14	0030N	0060W	/ 016	ALIQ		NESE;	HASSAYAMPA FO		MARICOPA		BUREAU OF LAND MGMT
14	0030N	0060W	/ 016	LOTS		1-7;	HASSAYAMPA FO		MARICOPA		BUREAU OF LAND MGMT
14	0030N	0060W	/ 017	ALIQ		N2S2;	HASSAYAMPA FO		MARICOPA		BUREAU OF LAND MGMT
14	0030N	0060W	/ 017	LOTS		1-5;	HASSAYAMPA FO		MARICOPA		BUREAU OF LAND MGMT
14	0030N	0060W	/ 018	ALIQ		N2SE;	HASSAYAMPA FO		MARICOPA		BUREAU OF LAND MGMT
14	0030N	0060W	/ 018	FF		44.97 OF LOT 7 IN S2SE;	HASSAYAMPA FO		MARICOPA		BUREAU OF LAND MGMT
14	0030N	0060W	/ 018	LOTS		6;	HASSAYAMPA FO		MARICOPA		BUREAU OF LAND MGMT
14	0030N	0060W	/ 019	ALIQ		SESE,E2SW,SE;	HASSAYAMPA FO		MARICOPA		BUREAU OF LAND MGMT
14	0030N	0060W	019	LOTS		4-10;	HASSAYAMPA FO		MARICOPA		BUREAU OF LAND MGMT
14	0030N	0060W	020	ALIQ		S2N2,SW;	HASSAYAMPA FO		MARICOPA		BUREAU OF LAND MGMT
14	0030N	0060W	020	LOTS		1-5;	HASSAYAMPA FO		MARICOPA		BUREAU OF LAND MGMT
14	0030N	0060W	021	ALIQ		NENW,S2N2;	HASSAYAMPA FO		MARICOPA		BUREAU OF LAND MGMT
14	0030N	0060W	021	LOTS		1-5;	HASSAYAMPA FO		MARICOPA		BUREAU OF LAND MGMT
14	0030N	0060W	022	ALIQ		W2NE,SENE;	HASSAYAMPA FO		MARICOPA		BUREAU OF LAND MGMT
		0060W		LOTS		1,2;	HASSAYAMPA FO		MARICOPA		BUREAU OF LAND MGMT
14	0030N	0060W	023	ALIQ		NENE,S2N2,SE;	HASSAYAMPA FO		MARICOPA		BUREAU OF LAND MGMT
14	0030N	0060W	023	LOTS		1-4;	HASSAYAMPA FO		MARICOPA		BUREAU OF LAND MGMT
14	0030N	0060W	024	ALIQ		S2NW,S2;	HASSAYAMPA FO		MARICOPA		BUREAU OF LAND MGMT
14	0030N	0060W	024	LOTS		1-5;	HASSAYAMPA FO		MARICOPA		BUREAU OF LAND MGMT
14	0030N	0060W	030	LOTS		1,2;	HASSAYAMPA FO		MARICOPA		BUREAU OF LAND MGMT
14	0010N	0070E	008	ALIQ		SW,NWSE,S2SE;	LOWER SONORAN	FO	MARICOPA		BUREAU OF LAND MGMT
14	0010N	0070E	008	LOTS		2,3,5-8;	LOWER SONORAN		MARICOPA		BUREAU OF LAND MGMT
		0070W		ALIQ		S2NE, SENW, E2SW, SE;	HASSAYAMPA FO		MARICOPA		BUREAU OF LAND MGMT
		0070W		LOTS		1-7;	HASSAYAMPA FO		MARICOPA		BUREAU OF LAND MGMT
		0070W		ALIQ		NWSE;	HASSAYAMPA FO		MARICOPA		BUREAU OF LAND MGMT
		0070W		LOTS		1,3-5;	HASSAYAMPA FO		MARICOPA		BUREAU OF LAND MGMT
		0070W		LOTS		2-9;	HASSAYAMPA FO		MARICOPA		BUREAU OF LAND MGMT
		0070W		ALIQ		NE;	HASSAYAMPA FO		MARICOPA		BUREAU OF LAND MGMT
		0070W		ALIQ		S2NE,S2;	HASSAYAMPA FO		MARICOPA		BUREAU OF LAND MGMT
		0070W		LOTS		1-6;	HASSAYAMPA FO		MARICOPA		BUREAU OF LAND MGMT
		0070W		ALIQ		NWNE,N2NW,SESW;	HASSAYAMPA FO		MARICOPA		BUREAU OF LAND MGMT
		0070W		FF	1	LOT 9 EXCL 9.38 AC;	HASSAYAMPA FO		MARICOPA		BUREAU OF LAND MOMT
		0070W		FF	2	WITHIN NWSE;	HASSAYAMPA FO		MARICOPA		BUREAU OF LAND MGMT
					2						DOREAU OF LAND MOMI

NO WARRANTY IS MADE BY BLM FOR USE OF THE DATA FOR PURPOSES NOT INTENDED BY BLM

Page 1 of 10

Total Acres 60,000.000

Ru	ın Date	/Time:	07/1	3/17 08:45 AM				Page 2 of 10
14	0030N	0070W	027	FF 3	5 AC OF LOT 5 WITHIN SE;	HASSAYAMPA FO	MARICOPA	BUREAU OF LAND MGMT
14	0030N	0070W	027	LOTS	1-4,7,8,	HASSAYAMPA FO	MARICOPA	BUREAU OF LAND MGMT
14	0030N	0070W	028	FF 1	168 59 AC OF LOT 12;	HASSAYAMPA FO	MARICOPA	BUREAU OF LAND MGMT
14	0030N	0070W	028	FF 2	WITHIN S2;	HASSAYAMPA FO	MARICOPA	BUREAU OF LAND MGMT
14	0030N	0070W	028	LOTS	1,2,5,	HASSAYAMPA FO	MARICOPA	BUREAU OF LAND MGMT
14	0030N	0070W	031	ALIQ	SESE;	HASSAYAMPA FO	MARICOPA	BUREAU OF LAND MGMT
14	0030N	0070W	031	LOTS	9-11,	HASSAYAMPA FO	MARICOPA	BUREAU OF LAND MGMT
14	0030N	0070W	032	ALIQ	NESW,S2SW,SE;	HASSAYAMPA FO	MARICOPA	BUREAU OF LAND MGMT
14	0030N	0070W	032	LOTS	1-6;	HASSAYAMPA FO	MARICOPA	BUREAU OF LAND MGMT
14	0030N	0070W	033	ALIQ	NE,S2NW,S2;	HASSAYAMPA FO	MARICOPA	BUREAU OF LAND MGMT
14	0030N	0070W	033	LOTS	1,3,	HASSAYAMPA FO	MARICOPA	BUREAU OF LAND MGMT
14	0030N	0070W	034	ALIQ	N2;	HASSAYAMPA FO	MARICOPA	BUREAU OF LAND MGMT
14	0020N	0080W	001	ALIQ	SENE,NESW,S2SW,SE;	HASSAYAMPA FO	MARICOPA	BUREAU OF LAND MGMT
14	0020N	0080W	001	LOTS	5-10;	HASSAYAMPA FO	MARICOPA	BUREAU OF LAND MGMT
14	0020N	0080W	003	ALIQ	SW,N2SE,SWSE;	HASSAYAMPA FO	MARICOPA	BUREAU OF LAND MGMT
14	0020N	0080W	003	LOTS	5,6;	HASSAYAMPA FO	MARICOPA	BUREAU OF LAND MGMT
14	0020N	0080W	004	ALIQ	S2NW,N2SE,SESE;	HASSAYAMPA FO	MARICOPA	BUREAU OF LAND MGMT
14	0020N	0080W	004	LOTS	3-8;	HASSAYAMPA FO	MARICOPA	BUREAU OF LAND MGMT
14	0020N	W0800	005	ALIQ	S2NW,SW,W2SE,SESE;	HASSAYAMPA FO	MARICOPA	BUREAU OF LAND MGMT
14	0020N	0080W	005	LOTS	3-10;	HASSAYAMPA FO	MARICOPA	BUREAU OF LAND MGMT
14	0020N	0080W	800	ALIQ	N2;	LOWER SONORAN FO	MARICOPA	BUREAU OF LAND MGMT
14	0020N	0080W	800	ALIQ	N2,	HASSAYAMPA FO	MARICOPA	BUREAU OF LAND MGMT
14	0020N	W0800	009	ALIQ	S2NE,NW;	HASSAYAMPA FO	MARICOPA	BUREAU OF LAND MGMT
14	0020N	0080W	009	LOTS	1-4;	HASSAYAMPA FO	MARICOPA	BUREAU OF LAND MGMT
14	0020N	0080W	010	LOTS	1-9;	HASSAYAMPA FO	MARICOPA	BUREAU OF LAND MGMT
14	0020N	0080W	012	MNR	N2NENE,SWNENE,N2SWNENE;	HASSAYAMPA FO	MARICOPA	BUREAU OF LAND MGMT
14	0030N	W0800	030	PROT	S2;	HASSAYAMPA FO	MARICOPA	BUREAU OF LAND MGMT
14	0030N	0080W	031	PROT	NW,S2;	HASSAYAMPA FO	MARICOPA	BUREAU OF LAND MGMT
14	0030N	0080W	032	ALIQ	NW,SW,N2SE,SWSE;	HASSAYAMPA FO	MARICOPA	BUREAU OF LAND MGMT
14	0040S	0090E	009	ALIQ	E2;	LOWER SONORAN FO	PINAL	BUREAU OF LAND MGMT
14	0040S	0090E	024	ALIQ	ALL;	LOWER SONORAN FO	PINAL	BUREAU OF LAND MGMT
14	0040S	0090E	024	ALIQ	ALL;	TUCSON FO	PINAL	BUREAU OF LAND MGMT
14	0030N	0090W	019	ALIQ	E2SW,SE;	HASSAYAMPA FO	MARICOPA	BUREAU OF LAND MGMT
14	0030N	0090W	019	LOTS	3,4;	HASSAYAMPA FO	MARICOPA	BUREAU OF LAND MGMT
14	0030N	0090W	020	ALIQ	S2;	HASSAYAMPA FO	MARICOPA	BUREAU OF LAND MGMT
14	0030N	0090W	021	ALIQ	S2,	HASSAYAMPA FO	MARICOPA	BUREAU OF LAND MGMT
14	0030N	0090W	022	ALIQ	S2SW,S2SE;	HASSAYAMPA FO	MARICOPA	BUREAU OF LAND MGMT
14	0030N	0090W	023	ALIQ	SW;	HASSAYAMPA FO	MARICOPA	BUREAU OF LAND MGMT
14	0030N	0090W	025	ALIQ	ALL;	HASSAYAMPA FO	MARICOPA	BUREAU OF LAND MGMT
14	0030N	0090W	026	ALIQ	ALL;	HASSAYAMPA FO	MARICOPA	BUREAU OF LAND MGMT
14	0030N	0090W	027	ALIQ	N2;	HASSAYAMPA FO	MARICOPA	BUREAU OF LAND MGMT
14	0030N	0090W	028	ALIQ	N2;	HASSAYAMPA FO	MARICOPA	BUREAU OF LAND MGMT
14	0030N	0090W	029	ALIQ	N2;	HASSAYAMPA FO	MARICOPA	BUREAU OF LAND MGMT
14	0030N	0090W	030	ALIQ	NE;	HASSAYAMPA FO	MARICOPA	BUREAU OF LAND MGMT
14	0030N	0090W	030	LOTS	1,2;	HASSAYAMPA FO	MARICOPA	BUREAU OF LAND MGMT
14	0040S	0100E	017	ALIQ	NENE;	TUCSON FO	PINAL	BUREAU OF LAND MGMT
14	0040S	0100E	018	ALIQ	NESE,S2SE;	TUCSON FO	PINAL	BUREAU OF LAND MGMT
14	0040S	0100E	019	ALIQ	N2NE,NENW;	TUCSON FO	PINAL	BUREAU OF LAND MGMT
14	0040S	0100E	019	LOTS	1;	TUCSON FO	PINAL	BUREAU OF LAND MGMT
14	0030N	0100W	025	ALIQ	N2;	HASSAYAMPA FO	MARICOPA	BUREAU OF LAND MGMT
14	0030N	0120W	032	ALIQ	N2;	YUMA FO	LA PAZ	BUREAU OF LAND MGMT
14	0030N	0120W	036	ALIQ	ALL;	YUMA FO	LA PAZ	BUREAU OF LAND MGMT
14	0030N	0130W	013	ALIQ	ALL;	YUMA FO	LA PAZ	BUREAU OF LAND MGMT
14	0030N	0130W	013	ALIQ	ALL,	LAKE HAVASU FO	LA PAZ	BUREAU OF LAND MGMT
14	0030N	0130W	014	PROT	ALL;	YUMA FO	LA PAZ	BUREAU OF LAND MGMT
14	0030N	0130W	014	PROT	ALL;	LAKE HAVASU FO	LA PAZ	BUREAU OF LAND MGMT
14	0030N	0130W	015	PROT	ALL;	LAKE HAVASU FO	LA PAZ	BUREAU OF LAND MGMT
14	0030N	0130W	015	PROT	ALL;	YUMA FO	LA PAZ	BUREAU OF LAND MGMT

Run Date/Time: 07/13/17 08:45 AM

Page 3 of 10

Ru	n Date	e/Time:	07/1	<u>3/17 08:45 AM</u>				Page 3 of 10
14	0030N	0130W	016	ALIQ	ALL;	YUMA FO	LA PAZ	BUREAU OF LAND MGMT
14	0030N	0130W	016	ALIQ	ALL;	LAKE HAVASU FO	LA PAZ	BUREAU OF LAND MGMT
14	0030N	0130W	017	ALIQ	ALL;	YUMA FO	LA PAZ	BUREAU OF LAND MGMT
14	0030N	0130W	018	ALIQ	E2W2,E2;	YUMA FO	LA PAZ	BUREAU OF LAND MGMT
14		0130W		LOTS	1-4,	YUMA FO	LA PAZ	BUREAU OF LAND MGMT
14		0130W		ALIQ	N2;	YUMA FO	LA PAZ	BUREAU OF LAND MGMT
14		0140W		ALIQ	SW;	LAKE HAVASU FO	LA PAZ	BUREAU OF LAND MOMT
14		0140W		ALIQ				
		0140W			S2N2,S2;	LAKE HAVASU FO		BUREAU OF LAND MGMT
14				LOTS	1-4;	LAKE HAVASU FO	LA PAZ	BUREAU OF LAND MGMT
14		0140W		ALIQ	S2NE;	LAKE HAVASU FO	LA PAZ	BUREAU OF LAND MGMT
14		0140W		LOTS	1,2;	LAKE HAVASU FO	LA PAZ	BUREAU OF LAND MGMT
14		0140W		ALIQ	NE;	YUMA FO	LA PAZ	BUREAU OF LAND MGMT
14	0030N	0140W	011	ALIQ	NE;	LAKE HAVASU FO	LA PAZ	BUREAU OF LAND MGMT
14	0030N	0140W	012	ALIQ	ALL;	YUMA FO	LA PAZ	BUREAU OF LAND MGMT
14	0030N	0140W	012	ALIQ	ALL;	LAKE HAVASU FO	LA PAZ	BUREAU OF LAND MGMT
14	0030N	0140W	013	ALIQ	E2;	YUMA FO	LA PAZ	BUREAU OF LAND MGMT
14	0040N	0140W	006	ALIQ	SENW,E2SW,SE;	LAKE HAVASU FO	LA PAZ	BUREAU OF LAND MGMT
14		0140W		LOTS	3-7;	LAKE HAVASU FO	LA PAZ	BUREAU OF LAND MGMT
14		0140W		ALIQ	E2W2,E2,	LAKE HAVASU FO	LA PAZ	BUREAU OF LAND MGMT
14		0140W		LOTS				
		0140W			1-4, CIA/-	LAKE HAVASU FO		BUREAU OF LAND MGMT
14				ALIQ	SW;			BUREAU OF LAND MGMT
14		0140W		ALIQ	ALL,	LAKE HAVASU FO	LA PAZ	BUREAU OF LAND MGMT
14		0140W		ALIQ	E2,	LAKE HAVASU FO	LA PAZ	BUREAU OF LAND MGMT
14		0140W		ALIQ	NW,S2,	LAKE HAVASU FO	LA PAZ	BUREAU OF LAND MGMT
14		0140W		ALIQ	NW,S2;	LAKE HAVASU FO	LA PAZ	BUREAU OF LAND MGMT
14	0040N	0140W	027	ALIQ	NW,S2;	LAKE HAVASU FO	LA PAZ	BUREAU OF LAND MGMT
14	0040N	0140W	028	ALIQ	N2,SE;	LAKE HAVASU FO	LA PAZ	BUREAU OF LAND MGMT
14	0040N	0140W	034	ALIQ	ALL;	LAKE HAVASU FO	LA PAZ	BUREAU OF LAND MGMT
14	0050N	0150W	003	ALIQ	S2NE,SE;	LAKE HAVASU FO	LA PAZ	BUREAU OF LAND MGMT
14	0050N	0150W	003	LOTS	1,2,	LAKE HAVASU FO	LA PAZ	BUREAU OF LAND MGMT
14		0150W		ALIQ	E2;	LAKE HAVASU FO	LA PAZ	BUREAU OF LAND MGMT
14		0150W		ALIQ	SW;	LAKE HAVASU FO	LA PAZ	BUREAU OF LAND MGMT
14		0150W		ALIQ	ALL;	LAKE HAVASU FO	LA PAZ	BUREAU OF LAND MGMT
14		0150W		ALIQ	W2;			
								BUREAU OF LAND MGMT
14		0150W		ALIQ	S2NE,SE;	LAKE HAVASU FO	LA PAZ	BUREAU OF LAND MGMT
14		0150W		LOTS	1,2;	LAKE HAVASU FO	LA PAZ	BUREAU OF LAND MGMT
14		0150W		ALIQ	E2;	LAKE HAVASU FO	LA PAZ	BUREAU OF LAND MGMT
14		0150W		ALIQ	E2;	LAKE HAVASU FO	LA PAZ	BUREAU OF LAND MGMT
14	0060N	0150W	021	ALIQ	E2;	LAKE HAVASU FO	LA PAZ	BUREAU OF LAND MGMT
14	0060N	0150W	027	ALIQ	SW;	LAKE HAVASU FO	LA PAZ	BUREAU OF LAND MGMT
14	0060N	0150W	034	ALIQ	W2;	LAKE HAVASU FO	LA PAZ	BUREAU OF LAND MGMT
14	0070N	0150W	019	ALIQ	E2W2,E2;	LAKE HAVASU FO	LA PAZ	BUREAU OF LAND MGMT
14	0070N	0150W	019	LOTS	1-4,	LAKE HAVASU FO	LA PAZ	BUREAU OF LAND MGMT
14	0070N	0150W	020	ALIQ	ALL;	LAKE HAVASU FO	LA PAZ	BUREAU OF LAND MGMT
14		0150W		ALIQ	ALL;	LAKE HAVASU FO	LA PAZ	BUREAU OF LAND MGMT
14		0150W		ALIQ	N2,	LAKE HAVASU FO		BUREAU OF LAND MGMT
		0150W						
14				ALIQ	N2;	LAKE HAVASU FO	LA PAZ	BUREAU OF LAND MGMT
14		0160W		ALIQ	S2NW,SW,	LAKE HAVASU FO	LA PAZ	BUREAU OF LAND MGMT
14		0160W		LOTS	3,4;	LAKE HAVASU FO	LA PAZ	BUREAU OF LAND MGMT
14		0160W		ALIQ	S2N2,S2;	LAKE HAVASU FO	LA PAZ	BUREAU OF LAND MGMT
		0160W		LOTS	1-4;	LAKE HAVASU FO	LA PAZ	BUREAU OF LAND MGMT
14	0070N	0160W	009	ALIQ	ALL;	LAKE HAVASU FO	LA PAZ	BUREAU OF LAND MGMT
14	0070N	0160W	010	ALIQ	W2;	LAKE HAVASU FO	LA PAZ	BUREAU OF LAND MGMT
14	0070N	0160W	014	ALIQ	NW,S2;	LAKE HAVASU FO	LA PAZ	BUREAU OF LAND MGMT
14	0070N	0160W	023	ALIQ	E2;	LAKE HAVASU FO	LA PAZ	BUREAU OF LAND MGMT
14		0160W		ALIQ	ALL;	LAKE HAVASU FO	LA PAZ	BUREAU OF LAND MGMT
14		0160W		ALIQ	N2,		LA PAZ	BUREAU OF LAND MGMT
		0160W		PROT	ALL;	LAKE HAVASU FO	LA PAZ	BUREAU OF LAND MGMT
		3.0011			· -=-,		her X T Xim	BORERO OF EAND MONT

NO WARRANTY IS MADE BY BLM FOR USE OF THE DATA FOR PURPOSES NOT INTENDED BY BLM

.

					Dage 4 of 10
Run Date/Time: 07/1					Page 4 of 10
14 0080N 0160W 008	PROT	ALL;	LAKE HAVASU FO	LA PAZ	BUREAU OF LAND MGMT
14 0080N 0160W 016	PROT	ALL;	LAKE HAVASU FO	LA PAZ	BUREAU OF LAND MGMT
14 0080N 0160W 017	PROT	ALL;	LAKE HAVASU FO	LA PAZ	BUREAU OF LAND MGMT
14 0080N 0160W 018	PROT	ALL;	LAKE HAVASU FO	LA PAZ	BUREAU OF LAND MGMT
14 0080N 0160W 019	PROT	NW;	LAKE HAVASU FO	LA PAZ	BUREAU OF LAND MGMT
14 0080N 0160W 020	PROT	ALL;	LAKE HAVASU FO	LA PAZ	BUREAU OF LAND MGMT
14 0080N 0160W 021	PROT	ALL;	LAKE HAVASU FO	LA PAZ	BUREAU OF LAND MGMT
14 0080N 0160W 027	PROT	W2;	LAKE HAVASU FO	LA PAZ	BUREAU OF LAND MGMT
14 0080N 0160W 028	PROT	ALL;	LAKE HAVASU FO	LA PAŻ	BUREAU OF LAND MGMT
14 0080N 0160W 029	PROT	ALL;	LAKE HAVASU FO	LA PAZ	BUREAU OF LAND MGMT
14 0080N 0160W 032	ALIQ	N2,N2SW,SESW,SE;	LAKE HAVASU FO	LA PAZ	BUREAU OF LAND MGMT
14 0080N 0160W 033	PROT	ALL;	LAKE HAVASU FO	LA PAZ	BUREAU OF LAND MGMT
14 0080N 0160W 034	PROT	W2,	LAKE HAVASU FO	LA PAZ	BUREAU OF LAND MGMT
14 0080N 0170W 001	PROT	ALL;	LAKE HAVASU FO	LA PAZ	BUREAU OF LAND MGMT
14 0080N 0170W 012	PROT	ALL;	LAKE HAVASU FO	LA PAZ	BUREAU OF LAND MGMT
14 0090N 0170W 004	PROT	ALL;	LAKE HAVASU FO	LA PAZ	BUREAU OF LAND MGMT
14 0090N 0170W 005	PROT	ALL;	LAKE HAVASU FO	LA PAZ	BUREAU OF LAND MGMT
14 0090N 0170W 008	PROT	NE,	LAKE HAVASU FO	LA PAZ	BUREAU OF LAND MGMT
14 0090N 0170W 009	PROT	ALL;	LAKE HAVASU FO	LA PAZ	BUREAU OF LAND MGMT
14 0090N 0170W 010	PROT .	SW;	LAKE HAVASU FO	LA PAZ	BUREAU OF LAND MGMT
14 0090N 0170W 014	PROT	SW;	LAKE HAVASU FO	LA PAZ	BUREAU OF LAND MGMT
14 0090N 0170W 015	PROT	ALL;	LAKE HAVASU FO	LA PAZ	BUREAU OF LAND MGMT
14 0090N 0170W 016	ALIQ	NE;	LAKE HAVASU FO	LA PAZ	BUREAU OF LAND MGMT
14 0090N 0170W 022	PROT	ALL;	LAKE HAVASU FO	LA PAZ	BUREAU OF LAND MGMT
14 0090N 0170W 023	PROT	ALL;	LAKE HAVASU FO	LA PAZ	BUREAU OF LAND MGMT
14 0090N 0170W 025	PROT	ALL;	LAKE HAVASU FO	LA PAZ	BUREAU OF LAND MGMT
14 0090N 0170W 026	PROT	ALL;	LAKE HAVASU FO	LA PAZ	BUREAU OF LAND MGMT
14 0090N 0170W 027	PROT	NE;	LAKE HAVASU FO	LA PAZ	BUREAU OF LAND MGMT
14 0090N 0170W 035	PROT	ALL;	LAKE HAVASU FO	LA PAZ	BUREAU OF LAND MGMT
14 0090N 0170W 036	PROT	ALL;	LAKE HAVASU FO	LA PAZ	BUREAU OF LAND MGMT
14 0100N 0170W 019	ALIQ	E2W2,E2;	LAKE HAVASU FO	LA PAZ	BUREAU OF LAND MGMT
14 0100N 0170W 019	LOTS	1-4;	LAKE HAVASU FO	LA PAZ	BUREAU OF LAND MGMT
14 0100N 0170W 020	ALIQ	ALL;	LAKE HAVASU FO	LA PAZ	BUREAU OF LAND MGMT
14 0100N 0170W 021	ALIQ	SW;	LAKE HAVASU FO	LA PAZ	BUREAU OF LAND MGMT
14 0100N 0170W 028	ALIQ	W2;	LAKE HAVASU FO	LA PAZ	BUREAU OF LAND MGMT
14 0100N 0170W 029	ALIQ	ALL,	LAKE HAVASU FO	LA PAZ	BUREAU OF LAND MGMT
14 0100N 0170W 032	ALIQ	ALL;	LAKE HAVASU FO	LA PAZ	BUREAU OF LAND MGMT
14 0100N 0170W 033	ALIQ	W2;	LAKE HAVASU FO	LA PAZ	BUREAU OF LAND MGMT
			Seria	al Number: AZ	AR 0031307
Relinquished/W	Nithdrawn La	ands			
14 0050N 0010E 727	ALIQ	ALL;	HASSAYAMPA FO	MARICOPA	BUREAU OF LAND MGMT
14 0050N 0010E 728	ALIQ	E2,	HASSAYAMPA FO	MARICOPA	BUREAU OF LAND MGMT
14 0050N 0010W 721	ALIQ	S2;	HASSAYAMPA FO	MARICOPA	BUREAU OF LAND MGMT
	ALIQ	N2,SW;	HASSAYAMPA FO	MARICOPA	BUREAU OF LAND MGMT
	LOTS	1,2;	HASSAYAMPA FO	MARICOPA	BUREAU OF LAND MGMT
	ALIQ	ALL;	HASSAYAMPA FO	MARICOPA	BUREAU OF LAND MGMT
	ALIQ	NE,N2SE,SESE;	HASSAYAMPA FO	MARICOPA	BUREAU OF LAND MGMT
	ALIQ	NE,E2NW;	HASSAYAMPA FO	MARICOPA	BUREAU OF LAND MGMT
	LOTS	1,2,	HASSAYAMPA FO	MARICOPA	BUREAU OF LAND MGMT
	ALIQ	N2,SW,	HASSAYAMPA FO	MARICOPA	BUREAU OF LAND MGMT
	ALIQ	N2NE,SWNE,NW;	HASSAYAMPA FO	MARICOPA	BUREAU OF LAND MGMT
	ALIQ	SE;	HASSAYAMPA FO	MARICOPA	BUREAU OF LAND MGMT
14 0040N 0040W 724	ALIQ	ALL;	HASSAYAMPA FO	MARICOPA	BUREAU OF LAND MGMT
14 0040N 0040W 725	ALIQ	N2;	HASSAYAMPA FO	MARICOPA	BUREAU OF LAND MGMT
14 0040N 0040W 726	ALIQ	ALL,	HASSAYAMPA FO	MARICOPA	BUREAU OF LAND MGMT
14 0040N 0040W 727	ALIQ	S2;	HASSAYAMPA FO	MARICOPA	BUREAU OF LAND MGMT
14 0040N 0040W 728	ALIQ	ALL;	HASSAYAMPA FO	MARICOPA	BUREAU OF LAND MGMT

Run Date/Time: 07	7/13/17 08:45	5 AM			Page 5 of 10
14 0040N 0040W 731	ALIQ	E2W2,E2;	HASSAYAMPA FO	MARICOPA	BUREAU OF LAND MGMT
14 0040N 0040W 731	LOTS	1-4,	HASSAYAMPA FO	MARICOPA	BUREAU OF LAND MGMT
14 0040N 0040W 732	ALIQ	ALL;	HASSAYAMPA FO	MARICOPA	BUREAU OF LAND MGMT
14 0040N 0040W 733	ALIQ	N2;	HASSAYAMPA FO	MARICOPA	BUREAU OF LAND MGMT
14 0030N 0050W 714	ALIQ	NE,E2SE;	HASSAYAMPA FO	MARICOPA	BUREAU OF LAND MGMT
14 0030N 0050W 717	ALIQ	ALL;	HASSAYAMPA FO	MARICOPA	BUREAU OF LAND MGMT
14 0030N 0050W 718	ALIQ	E2SW,E2;	HASSAYAMPA FO	MARICOPA	BUREAU OF LAND MGMT
14 0030N 0050W 718	LOTS	3,4;	HASSAYAMPA FO	MARICOPA	BUREAU OF LAND MGMT
14 0030N 0050W 719	ALIQ	E2W2,E2;	HASSAYAMPA FO	MARICOPA	BUREAU OF LAND MGMT
14 0030N 0050W 719	LOTS	1-4;	HASSAYAMPA FO	MARICOPA	BUREAU OF LAND MGMT
14 0030N 0050W 720	ALIQ	N2;	HASSAYAMPA FO	MARICOPA	BUREAU OF LAND MGMT
14 0030N 0050W 721	ALIQ	N2;	HASSAYAMPA FO	MARICOPA	BUREAU OF LAND MGMT
14 0030N 0050W 722	ALIQ	N2;	HASSAYAMPA FO	MARICOPA	BUREAU OF LAND MGMT
14 0030N 0060W 714	ALIQ	SE;	HASSAYAMPA FO	MARICOPA	BUREAU OF LAND MGMT
14 0030N 0060W 715	ALIQ	N2;	HASSAYAMPA FO	MARICOPA	BUREAU OF LAND MGMT
14 0030N 0060W 716	ALIQ	N2;	HASSAYAMPA FO	MARICOPA	BUREAU OF LAND MGMT
14 0030N 0060W 717	LOTS	N2;	HASSAYAMPA FO	MARICOPA	BUREAU OF LAND MGMT
14 0030N 0060W 718	ALIQ	NE,E2NW,NESW;	HASSAYAMPA FO	MARICOPA	BUREAU OF LAND MGMT
14 0030N 0060W 718	LOTS	1-5;	HASSAYAMPA FO	MARICOPA	BUREAU OF LAND MGMT
14 0030N 0060W 720	ALIQ	SE;	HASSAYAMPA FO	MARICOPA	BUREAU OF LAND MGMT
14 0030N 0060W 723	ALIQ	SW;	HASSAYAMPA FO	MARICOPA	BUREAU OF LAND MGMT
14 0030N 0060W 730	ALIQ	E2SW,	HASSAYAMPA FO	MARICOPA	BUREAU OF LAND MGMT
14 0030N 0060W 730	LOTS	3,4;	HASSAYAMPA FO	MARICOPA	BUREAU OF LAND MGMT
14 0010N 0070E 708	LOTS	4;	LOWER SONORAN FO	MARICOPA	BUREAU OF LAND MGMT
14 0010N 0070E 717	ALIQ	NW;	LOWER SONORAN FO	MARICOPA	BUREAU OF LAND MGMT
14 0010N 0070E 718	ALIQ	NE,E2NW;	LOWER SONORAN FO	MARICOPA	BUREAU OF LAND MGMT
14 0030N 0070W 722	ALIQ	ALL;	HASSAYAMPA FO	MARICOPA	BUREAU OF LAND MGMT
14 0030N 0070W 723	ALIQ	N2,SW;	· HASSAYAMPA FO	MARICOPA	BUREAU OF LAND MGMT
14 0030N 0070W 724	ALIQ	N2,	HASSAYAMPA FO	MARICOPA	BUREAU OF LAND MGMT
14 0030N 0070W 725	ALIQ	SE;	HASSAYAMPA FO	MARICOPA	BUREAU OF LAND MGMT
14 0030N 0070W 727	ALIQ	SE;	HASSAYAMPA FO	MARICOPA	BUREAU OF LAND MGMT
14 0030N 0070W 728	ALIQ	N2,SW;	HASSAYAMPA FO	MARICOPA	BUREAU OF LAND MGMT
14 0030N 0070W 729	ALIQ	ALL;	HASSAYAMPA FO	MARICOPA	BUREAU OF LAND MGMT
14 0030N 0070W 731	ALIQ	E2NW,NE;	HASSAYAMPA FO	MARICOPA	BUREAU OF LAND MGMT
14 0030N 0070W 731	LOTS	1,2;	HASSAYAMPA FO	MARICOPA	BUREAU OF LAND MGMT
14 0020S 0080E 715	ALIQ	W2NE,NW;	LOWER SONORAN FO	PINAL	BUREAU OF LAND MGMT
14 0040S 0080E 713	ALIQ	NWNE,S2NE,NESE;	LOWER SONORAN FO	PINAL	BUREAU OF LAND MGMT
14 0020N 0080W 703	ALIQ	S2N2,S2;	HASSAYAMPA FO	MARICOPA	BUREAU OF LAND MGMT
14 0020N 0080W 703	LOTS	1-4;	HASSAYAMPA FO	MARICOPA	BUREAU OF LAND MGMT
14 0020N 0080W 704	ALIQ	S2NE,	HASSAYAMPA FO	MARICOPA	BUREAU OF LAND MGMT
14 0020N 0080W 704	LOTS	1,2;	HASSAYAMPA FO	MARICOPA	BUREAU OF LAND MGMT
14 0020N 0080W 706	ALIQ	S2NE,SENW,	HASSAYAMPA FO	MARICOPA	BUREAU OF LAND MGMT
14 0020N 0080W 706	LOTS	1-5;	HASSAYAMPA FO	MARICOPA	BUREAU OF LAND MGMT
14 0020N 0080W 710	ALIQ	S2;	HASSAYAMPA FO	MARICOPA	BUREAU OF LAND MGMT
14 0020N 0080W 711	ALIQ	NE,NENW,S2NW;	HASSAYAMPA FO	MARICOPA	BUREAU OF LAND MGMT
14 0020N 0080W 711	LOTS	1;	HASSAYAMPA FO	MARICOPA	BUREAU OF LAND MGMT
14 0020N 0080W 712	ALIQ	,, W2NE,SENE,NW;	HASSAYAMPA FO	MARICOPA	BUREAU OF LAND MGMT
14 0020N 0080W 712	MNR	S2SWNENE;	HASSAYAMPA FO	MARICOPA	BUREAU OF LAND MGMT
14 0030N 0080W 730	PROT	N2;	HASSAYAMPA FO	MARICOPA	BUREAU OF LAND MGMT
14 0030N 0080W 731	PROT	NE;	HASSAYAMPA FO	MARICOPA	BUREAU OF LAND MGMT
14 0030N 0080W 732	ALIQ	NE;	HASSAYAMPA FO	MARICOPA	BUREAU OF LAND MGMT
14 0040S 0090E 718	ALIQ	NL, E2SW;	LOWER SONORAN FO	PINAL	BUREAU OF LAND MGMT
14 0040S 0090E 718	LOTS	3,4;	LOWER SONORAN FO	PINAL	BUREAU OF LAND MGMT
14 0040S 0090E 725	ALIQ	3,4, N2NW,	TUCSON FO	PINAL	BUREAU OF LAND MGMT
	A LE NAK	,,,,,,,,,,,,,,,,,,,,,,,,,,,,,,,,,,,,,,,		FINAL	

Run Date/Time: 07/13/17 08:45 AM

Page 6 of 10

Run Date/Time: 07	<u>7/13/17 08:4</u>	<u>5 AM</u>			Page 6 of 10
14 0040S 0090E 725	ALIQ	N2NW;	LOWER SONORAN FO	PINAL	BUREAU OF LAND MGMT
14 0040S 0090E 726	ALIQ	SWNE,S2NW;	LOWER SONORAN FO	PINAL	BUREAU OF LAND MGMT
14 0040S 0090E 727	ALIQ	S2NE;	LOWER SONORAN FO	PINAL	BUREAU OF LAND MGMT
14 0030N 0090W 719	ALIQ	E2NW,NE;	HASSAYAMPA FO	MARICOPA	BUREAU OF LAND MGMT
14 0030N 0090W 719	LOTS	1,2,	HASSAYAMPA FO	MARICOPA	BUREAU OF LAND MGMT
14 0030N 0090W 720	ALIQ	N2;	HASSAYAMPA FO	MARICOPA	BUREAU OF LAND MGMT
14 0030N 0090W 721	ALIQ	N2;	HASSAYAMPA FO	MARICOPA	BUREAU OF LAND MGMT
14 0030N 0090W 722	ALIQ	N2SW;	HASSAYAMPA FO	MARICOPA	BUREAU OF LAND MGMT
14 0030N 0090W 723	ALIQ	NE,N2NW,SENW,SE;	HASSAYAMPA FO	MARICOPA	BUREAU OF LAND MGMT
14 0030N 0090W 724	ALIQ	ALL;	HASSAYAMPA FO	MARICOPA	BUREAU OF LAND MGMT
14 0030N 0090W 729	ALIQ	S2;	HASSAYAMPA FO	MARICOPA	BUREAU OF LAND MGMT
14 0030N 0090W 730	ALIQ	E2NW,SE;	HASSAYAMPA FO	MARICOPA	BUREAU OF LAND MGMT
14 0040S 0100E 717	ALIQ	SWNE,S2NW;	TUCSON FO	PINAL	BUREAU OF LAND MGMT
14 0040S 0100E 719	ALIQ	SENW;	TUCSON FO	PINAL	BUREAU OF LAND MGMT
14 0040S 0100E 719	LOTS	2;	TUCSON FO	PINAL	BUREAU OF LAND MGMT
14 0030N 0100W 724	ALIQ	E2;	HASSAYAMPA FO	MARICOPA	BUREAU OF LAND MGMT
14 0030N 0110W 707	ALIQ	E2W2,E2;	HASSAYAMPA FO	LA PAZ	BUREAU OF LAND MGMT
14 0030N 0110W 707	LOTS	1-4;	HASSAYAMPA FO	LA PAZ	BUREAU OF LAND MGMT
14 0030N 0120W 711	ALIQ	ALL;	HASSAYAMPA FO	LA PAZ	BUREAU OF LAND MGMT
14 0030N 0120W 712	ALIQ	ALL;	HASSAYAMPA FO	LA PAZ	BUREAU OF LAND MGMT
14 0030N 0120W 714	ALIQ	ALL;	HASSAYAMPA FO	LA PAZ	BUREAU OF LAND MGMT
14 0030N 0120W 727	ALIQ	W2;	YUMA FO	LA PAZ	BUREAU OF LAND MGMT
14 0030N 0120W 732	ALIQ	S2;	YUMA FO	LA PAZ	BUREAU OF LAND MGMT
14 0030N 0130W 707	ALIQ	E2W2,E2;	LAKE HAVASU FO	LA PAZ	BUREAU OF LAND MGMT
14 0030N 0130W 707	LOTS	1-4;	LAKE HAVASU FO	LA PAZ	BUREAU OF LAND MGMT
14 0030N 0130W 707	LOTS	1-4;	YUMA FO	LA PAZ	BUREAU OF LAND MGMT
14 0030N 0130W 719	ALIQ	E2W2,E2;	YUMA FO	LA PAZ	BUREAU OF LAND MGMT
14 0030N 0130W 719	LOTS	1-4;	YUMA FO	LA PAZ	BUREAU OF LAND MGMT
14 0030N 0130W 720	ALIQ	ALL;	YUMA FO	LA PAZ	BUREAU OF LAND MGMT
14 0030N 0130W 724	ALIQ	S2;	YUMA FO	LA PAZ	BUREAU OF LAND MGMT
14 0030N 0130W 730	ALIQ	E2W2,E2;	YUMA FO	LA PAZ	BUREAU OF LAND MGMT
14 0030N 0130W 730	LOTS	1-4;	YUMA FO	LA PAZ	
14 0030N 0140W 701	ALIQ	S2N2,SE,	LAKE HAVASU FO		BUREAU OF LAND MGMT BUREAU OF LAND MGMT
14 0030N 0140W 701	LOTS	1-4;		LA PAZ	
14 0030N 0140W 703	ALIQ	S2NW,S2;			BUREAU OF LAND MGMT
14 0030N 0140W 703	LOTS	3,4;	LAKE HAVASU FO LAKE HAVASU FO	LA PAZ	BUREAU OF LAND MGMT
14 0030N 0140W 704	ALIQ	5,4, S2N2;			BUREAU OF LAND MGMT
14 0030N 0140W 704	LOTS			LA PAZ	BUREAU OF LAND MGMT
14 0030N 0140W 704	ALIQ	1-4; S2NE;			BUREAU OF LAND MGMT
14 0030N 0140W 705	LOTS				BUREAU OF LAND MGMT
14 0030N 0140W 703		1,2,			BUREAU OF LAND MGMT
	ALIQ	ALL;			BUREAU OF LAND MGMT
14 0030N 0140W 710	ALIQ	ALL;			BUREAU OF LAND MGMT
14 0030N 0140W 713	ALIQ	W2,			BUREAU OF LAND MGMT
14 0030N 0140W 714 14 0030N 0140W 724	ALIQ	ALL;			BUREAU OF LAND MGMT
	ALIQ	ALL;	YUMA FO		BUREAU OF LAND MGMT
14 0040N 0140W 705	ALIQ	S2N2,S2;	LAKE HAVASU FO	LA PAZ	BUREAU OF LAND MGMT
14 0040N 0140W 705	LOTS	1-4, NO 05			BUREAU OF LAND MGMT
14 0040N 0140W 708	ALIQ	N2,SE,			BUREAU OF LAND MGMT
14 0040N 0140W 709	ALIQ	W2;	LAKE HAVASU FO		BUREAU OF LAND MGMT
14 0040N 0140W 715	ALIQ	S2,			BUREAU OF LAND MGMT
14 0040N 0140W 718		E2W2,E2;	LAKE HAVASU FO	LA PAZ	BUREAU OF LAND MGMT
14 0040N 0140W 718	LOTS	1-4;	LAKE HAVASU FO	LA PAZ	BUREAU OF LAND MGMT
14 0040N 0140W 719	ALIQ	E2,E2SW;	LAKE HAVASU FO	LA PAZ	BUREAU OF LAND MGMT
14 0040N 0140W 719	LOTS	3,4;	LAKE HAVASU FO	LA PAZ	BUREAU OF LAND MGMT

BUREAU OF LAND MANAGEME CASE RECORDATION (LIVE) SERIAL REGISTER PAGE

Run Date/Time: 07	7/13/17 08	:45 AM			Page 7 of 10
14 0040N 0140W 720	ALIQ	W2;	LAKE HAVASU FO	LA PAZ	BUREAU OF LAND MGMT
14 0040N 0140W 721	ALIQ	NE;	LAKE HAVASU FO	LA PAZ	BUREAU OF LAND MGMT
14 0040N 0140W 722	ALIQ	NE;	LAKE HAVASU FO	LA PAZ	BUREAU OF LAND MGMT
14 0040N 0140W 723	ALIQ	S2;	LAKE HAVASU FO	LA PAZ	BUREAU OF LAND MGMT
14 0040N 0140W 725	ALIQ	ALL;	LAKE HAVASU FO	LA PAZ	BUREAU OF LAND MGMT
14 0040N 0140W 726	ALIQ	ALL;	LAKE HAVASU FO	LA PAZ	BUREAU OF LAND MGMT
14 0040N 0140W 727	ALIQ	NE;	LAKE HAVASU FO	LA PAZ	BUREAU OF LAND MGMT
14 0040N 0140W 728	ALIQ	SW,	LAKE HAVASU FO	LA PAZ	BUREAU OF LAND MGMT
14 0040N 0140W 729	ALIQ	ALL;	LAKE HAVASU FO	LA PAZ	BUREAU OF LAND MGMT
14 0040N 0140W 732	ALIQ	NESW;	LAKE HAVASU FO	LA PAZ	BUREAU OF LAND MGMT
14 0040N 0140W 733	ALIQ	ALL;	LAKE HAVASU FO	LA PAZ	BUREAU OF LAND MGMT
14 0040N 0140W 735	ALIQ	ALL;	LAKE HAVASU FO	LA PAZ	BUREAU OF LAND MGMT
14 0040N 0140W 736	ALIQ	ALL;	LAKE HAVASU FO	LA PAZ	BUREAU OF LAND MGMT
14 0050N 0140W 719	ALIQ	E2,E2W2;	LAKE HAVASU FO	LA PAZ	BUREAU OF LAND MGMT
14 0050N 0140W 719	LOTS	1,2,	LAKE HAVASU FO	LA PAZ	BUREAU OF LAND MGMT
14 0050N 0140W 729	ALIQ	N2,SE,	LAKE HAVASU FO	LA PAZ	BUREAU OF LAND MGMT
14 0050N 0140W 730	ALIQ	NE,E2NW,	LAKE HAVASU FO	LA PAZ	BUREAU OF LAND MGMT
14 0050N 0140W 732	ALIQ	ALL;	LAKE HAVASU FO	LA PAZ	BUREAU OF LAND MGMT
14 0050N 0140W 733	ALIQ	ALL:	LAKE HAVASU FO	LA PAZ	BUREAU OF LAND MGMT
14 0050N 0150W 702	ALIQ	S2N2,S2;	LAKE HAVASU FO	LA PAZ	BUREAU OF LAND MGMT
14 0050N 0150W 702	LOTS	1-4;	LAKE HAVASU FO	LA PAZ	BUREAU OF LAND MGMT
14 0050N 0150W 711	ALIQ	N2,SE;	LAKE HAVASU FO	LA PAZ	BUREAU OF LAND MGMT
14 0050N 0150W 712	ALIQ	ALL;	LAKE HAVASU FO	LA PAZ	BUREAU OF LAND MGMT
14 0050N 0150W 713	ALIQ	ALL;	LAKE HAVASU FO		BUREAU OF LAND MGMT
14 0050N 0150W 724	ALIQ	E2;	LAKE HAVASU FO	LA PAZ	BUREAU OF LAND MGMT
14 0060N 0150W 703	ALIQ	, S2N2,S2,	LAKE HAVASU FO	LA PAZ	BUREAU OF LAND MGMT
14 0060N 0150W 703	LOTS	1-4,	LAKE HAVASU FO	LA PAZ	BUREAU OF LAND MGMT
14 0060N 0150W 710	ALIQ	ALL;	LAKE HAVASU FO	LA PAZ	BUREAU OF LAND MGMT
14 0060N 0150W 715	ALIQ	ALL;	LAKE HAVASU FO	LA PAZ	BUREAU OF LAND MGMT
14 0060N 0150W 722	ALIQ	ALL;	LAKE HAVASU FO	LA PAZ	BUREAU OF LAND MGMT
14 0060N 0150W 726	ALIQ	W2;	LAKE HAVASU FO	LA PAZ	BUREAU OF LAND MGMT
14 0060N 0150W 727	ALIQ	N2,SE;	LAKE HAVASU FO	LA PAZ	BUREAU OF LAND MGMT
14 0060N 0150W 734	ALIQ	E2;	LAKE HAVASU FO	LA PAZ	BUREAU OF LAND MGMT
14 0060N 0150W 735	ALIQ	, ALL;	LAKE HAVASU FO	LA PAZ	BUREAU OF LAND MGMT
14 0070N 0150W 706	ALIQ	S2NE,SENW,E2SW,SE;	LAKE HAVASU FO	LA PAZ	BUREAU OF LAND MGMT
14 0070N 0150W 706	LOTS	1-7;	LAKE HAVASU FO	LA PAZ	BUREAU OF LAND MGMT
14 0070N 0150W 718	ALIQ	E2SW,SE;	LAKE HAVASU FO	LA PAZ	BUREAU OF LAND MGMT
14 0070N 0150W 718	LOTS	3,4;	LAKE HAVASU FO	LA PAZ	BUREAU OF LAND MGMT
14 0070N 0150W 722	ALIQ	S2;	LAKE HAVASU FO	· LA PAZ	BUREAU OF LAND MGMT
14 0070N 0150W 726	ALIQ	W2,	LAKE HAVASU FO	LA PAZ	BUREAU OF LAND MGMT
14 0070N 0150W 727	ALIQ	ALL;	LAKE HAVASU FO	LA PAZ	BUREAU OF LAND MGMT
14 0070N 0150W 734	ALIQ	ALL;	LAKE HAVASU FO	LA PAZ	BUREAU OF LAND MGMT
14 0070N 0150W 735	ALIQ	W2;	LAKE HAVASU FO	LA PAZ	BUREAU OF LAND MGMT
14 0080N 0150W 719	PROT	ALL;	LAKE HAVASU FO	LA PAZ	BUREAU OF LAND MGMT
14 0080N 0150W 730	PROT	ALL;	LAKE HAVASU FO	LA PAZ	BUREAU OF LAND MGMT
14 0080N 0150W 731	PROT	ALL;	LAKE HAVASU FO	LA PAZ	BUREAU OF LAND MGMT
14 0070N 0160W 701	ALIQ	S2N2,S2,	LAKE HAVASU FO	LA PAZ	BUREAU OF LAND MGMT
14 0070N 0160W 701	LOTS	1-4;	LAKE HAVASU FO	LA PAZ	BUREAU OF LAND MGMT
14 0070N 0160W 702	ALIQ	S2N2,SW,W2SE,NESE,	LAKE HAVASU FO	LA PAZ	BUREAU OF LAND MGMT
14 0070N 0160W 702	LOTS	1-4;	LAKE HAVASU FO	LA PAZ	BUREAU OF LAND MGMT
14 0070N 0160W 702	ALIQ	S2NE,SE;	LAKE HAVASU FO	LA PAZ	BUREAU OF LAND MGMT
14 0070N 0160W 703	LOTS	1,2,	LAKE HAVASU FO	LA PAZ	BUREAU OF LAND MGMT
14 0070N 0160W 705	ALIQ	S2N2,S2;	LAKE HAVASU FO	LA PAZ	BUREAU OF LAND MGMT
14 0070N 0160W 705	LOTS	1-4,	LAKE HAVASU FO	LA PAZ	BUREAU OF LAND MGMT
	-010	<i>, ,</i>			DORLAG OF LAND MOM

NO WARRANTY IS MADE BY BLM FOR USE OF THE DATA FOR PURPOSES NOT INTENDED BY BLM

BUREAU OF LAND MANAGEMF **CASE RECORDATION** (LIVE) SERIAL REGISTER PAGE

Run Date/Time: 07	7/13/17 08:4	5 AM			Page 8 of 10
14 0070N 0160W 706	ALIQ	S2NE,SE;	LAKE HAVASU FO	LA PAZ	BUREAU OF LAND MGMT
14 0070N 0160W 706	LOTS	1,2;	LAKE HAVASU FO	LA PAZ	BUREAU OF LAND MGMT
14 0070N 0160W 708	ALIQ	ALL;	LAKE HAVASU FO	LA PAZ	BUREAU OF LAND MGMT
14 0070N 0160W 710	ALIQ	E2,	LAKE HAVASU FO	LA PAZ	BUREAU OF LAND MGMT
14 0070N 0160W 711	ALIQ	ALL;	LAKE HAVASU FO	LA PAZ	BUREAU OF LAND MGMT
14 0070N 0160W 713	ALIQ	ALL;	LAKE HAVASU FO	LA PAZ	BUREAU OF LAND MGMT
14 0070N 0160W 714	ALIQ	NE,	LAKE HAVASU FO	LA PAZ	BUREAU OF LAND MGMT
14 0080N 0160W 701	ALIQ	S2N2,S2;	LAKE HAVASU FO	LA PAZ	BUREAU OF LAND MGMT
14 0080N 0160W 701	LOTS	1-4,	LAKE HAVASU FO	LA PAZ	BUREAU OF LAND MGMT
14 0080N 0160W 702	ALIQ	S2NE,SE;	LAKE HAVASU FO	LA PAZ	BUREAU OF LAND MGMT
14 0080N 0160W 703	PROT	ALL;	LAKE HAVASU FO	LA PAZ	BUREAU OF LAND MGMT
14 0080N 0160W 704	PROT	ALL;	LAKE HAVASU FO	LA PAZ	BUREAU OF LAND MGMT
14 0080N 0160W 705	PROT	ALL;	LAKE HAVASU FO	LA PAZ	BUREAU OF LAND MGMT
14 0080N 0160W 706	PROT	ALL;	LAKE HAVASU FO	LA PAZ	BUREAU OF LAND MGMT
14 0080N 0160W 709	PROT	ALL;	LAKE HAVASU FO	LA PAZ	BUREAU OF LAND MGMT
14 0080N 0160W 710	PROT	ALL;	LAKE HAVASU FO	LA PAZ	BUREAU OF LAND MGMT
14 0080N 0160W 711	PROT	ALL;	LAKE HAVASU FO	LA PAZ	BUREAU OF LAND MGMT
14 0080N 0160W 712	PROT	ALL;	LAKE HAVASU FO	LA PAZ	BUREAU OF LAND MGMT
14 0080N 0160W 713	PROT	ALL;	LAKE HAVASU FO	LA PAZ	BUREAU OF LAND MGMT
14 0080N 0160W 714	PROT	ALL;	LAKE HAVASU FO	LA PAZ	BUREAU OF LAND MGMT
14 0080N 0160W 715	PROT	ALL;	LAKE HAVASU FO	LA PAZ	BUREAU OF LAND MGMT
14 0080N 0160W 719	PROT	W2,SE;	LAKE HAVASU FO	LA PAZ	BUREAU OF LAND MGMT
14 0080N 0160W 722	PROT	ALL,	LAKE HAVASU FO	LA PAZ	BUREAU OF LAND MGMT
14 0080N 0160W 723	PROT	ALL;	LAKE HAVASU FO	LA PAZ	BUREAU OF LAND MGMT
14 0080N 0160W 724	PROT	ALL,	LAKE HAVASU FO	LA PAZ	BUREAU OF LAND MGMT
14 0080N 0160W 725	PROT	ALL;	LAKE HAVASU FO	LA PAZ	BUREAU OF LAND MGMT
14 0080N 0160W 726	PROT	ALL;	LAKE HAVASU FO	LA PAZ	BUREAU OF LAND MGMT
14 0080N 0160W 727	PROT	E2,	LAKE HAVASU FO	LA PAZ	BUREAU OF LAND MGMT
14 0080N 0160W 730	PROT	L, ALL;	LAKE HAVASU FO	LA PAZ	BUREAU OF LAND MGMT
14 0080N 0160W 731	PROT	ALL;	LAKE HAVASU FO	LA PAZ	BUREAU OF LAND MGMT
14 0080N 0160W 734	PROT	E2;	LAKE HAVASU FO	LA PAZ	BUREAU OF LAND MGMT
14 0080N 0160W 735	PROT	ALL;	LAKE HAVASU FO	LA PAZ	BUREAU OF LAND MGMT
14 0080N 0160W 736	PROT	ALL;	LAKE HAVASU FO	LA PAZ	BUREAU OF LAND MGMT
14 0090N 0160W 717	PROT	ALL;	LAKE HAVASU FO	LA PAZ	BUREAU OF LAND MGMT
14 0090N 0160W 718	PROT	ALL;	LAKE HAVASU FO	LA PAZ	BUREAU OF LAND MGMT
14 0090N 0160W 719	PROT	ALL;	LAKE HAVASU FO	LA PAZ	BUREAU OF LAND MGMT
14 0090N 0160W 720	PROT	ALL;	LAKE HAVASU FO	LA PAZ	BUREAU OF LAND MGMT
14 0090N 0160W 721	PROT	ALL,	LAKE HAVAGU FO	LA PAZ	BUREAU OF LAND MGMT
14 0090N 0160W 728	PROT	ALL;	LAKE HAVASU FO	LA PAZ	BUREAU OF LAND MGMT
14 0090N 0160W 729	PROT	ALL;	LAKE HAVASU FO	LA PAZ	BUREAU OF LAND MOMT
14 0090N 0160W 730	PROT	ALL;	LAKE HAVASU FO	LA PAZ	BUREAU OF LAND MGMT
14 0090N 0160W 731	PROT	ALL;	LAKE HAVASU FO	LA PAZ	BUREAU OF LAND MGMT
14 0090N 0160W 732	ALIQ	ALL,	LAKE HAVASU FO	LA PAZ	BUREAU OF LAND MGMT
14 0090N 0160W 733	PROT	ALL;	LAKE HAVASU FO	LA PAZ	BUREAU OF LAND MGMT
14 0090N 0160W 734	PROT	W2,	LAKE HAVASU FO	LA PAZ	BUREAU OF LAND MGMT
14 0080N 0170W 703	PROT	ALL;	LAKE HAVASU FO		BUREAU OF LAND MGMT
14 0080N 0170W 703	PROT	ALL;	LAKE HAVASU FO	LA PAZ LA PAZ	BUREAU OF LAND MGMT
14 0080N 0170W 709	PROT	N2;	LAKE HAVASU FO	LA PAZ	BUREAU OF LAND MGMT
14 0080N 0170W 709	PROT	ALL;	LAKE HAVASU FO	LA PAZ	BUREAU OF LAND MGMT
14 0080N 0170W 710	PROT	ALL;	LAKE HAVASU FO		
14 0080N 0170W 713	PROT	ALL;	LAKE HAVASU FO		BUREAU OF LAND MGMT BUREAU OF LAND MGMT
14 0080N 0170W 713	PROT	ALL;	LAKE HAVASU FO		BUREAU OF LAND MGMT
14 0080N 0170W 714	PROT	ALL;	LAKE HAVASU FO		
14 0000N 0170W 723	PROT			LA PAZ	BUREAU OF LAND MGMT

14 0080N 0170W 724

PROT

ALL;

NO WARRANTY IS MADE BY BLM FOR USE OF THE DATA FOR PURPOSES NOT INTENDED BY BLM

LAKE HAVASU FO

LA PAZ

BUREAU OF LAND MGMT

BUREAU OF LAND MANAGEMF CASE RECORDATION (LIVE) SERIAL REGISTER PAGE

Run Date/Time: 07	7/13/17.08	:45 AM			Page 9 of 10
14 0080N 0170W 725	PROT	ALL;	LAKE HAVASU FO	LA PAZ	BUREAU OF LAND MGMT
14 0090N 0170W 703	PROT	ALL;	LAKE HAVASU FO	LA PAZ	BUREAU OF LAND MGMT
14 0090N 0170W 708	PROT	W2,SE;	LAKE HAVASU FO	LA PAZ	BUREAU OF LAND MGMT
14 0090N 0170W 710	PROT	E2,NW;	LAKE HAVASU FO	LA PAZ	BUREAU OF LAND MGMT
14 0090N 0170W 711	PROT	ALL,	LAKE HAVASU FO	LA PAZ	BUREAU OF LAND MGMT
14 0090N 0170W 712	PROT	S2;	LAKE HAVASU FO	LA PAZ	BUREAU OF LAND MGMT
14 0090N 0170W 713	PROT	ALL;	LAKE HAVASU FO	LA PAZ	BUREAU OF LAND MGMT
14 0090N 0170W 714	PROT	E2,NW;	LAKE HAVASU FO	LA PAZ	BUREAU OF LAND MGMT
14 0090N 0170W 716	ALIQ	W2,SE;	LAKE HAVASU FO	LA PAZ	BUREAU OF LAND MGMT
14 0090N 0170W 721	PROT	ALL;	LAKE HAVASU FO	LA PAZ	BUREAU OF LAND MGMT
14 0090N 0170W 724	PROT	ALL;	LAKE HAVASU FO	LA PAZ	BUREAU OF LAND MGMT
14 0090N 0170W 727	PROT	W2,SE;	LAKE HAVASU FO	LA PAZ	BUREAU OF LAND MGMT
14 0090N 0170W 728	PROT	ALL;	LAKE HAVASU FO	LA PAZ	BUREAU OF LAND MGMT
14 0090N 0170W 732	ALIQ	E2;	LAKE HAVASU FO	LA PAZ	BUREAU OF LAND MGMT
14 0090N 0170W 733	PROT	ALL;	LAKE HAVASU FO	LA PAZ	BUREAU OF LAND MGMT
14 0090N 0170W 734	PROT	ALL;	LAKE HAVASU FO	LA PAZ	BUREAU OF LAND MGMT
14 0100N 0170W 702	ALIQ	S2NW,NWSW,E2SW;	LAKE HAVASU FO	LA PAZ	BUREAU OF LAND MGMT
14 0100N 0170W 702	LOTS	3-5;	LAKE HAVASU FO	LA PAZ	BUREAU OF LAND MGMT
14 0100N 0170W 703	ALIQ	S2NE,S2NW,SW;	LAKE HAVASU FO	LA PAZ	BUREAU OF LAND MGMT
14 0100N 0170W 703	FF	PART OF LOT 4,	LAKE HAVASU FO	LA PAZ	BUREAU OF LAND MGMT
14 0100N 0170W 703	LOTS	1-7;	LAKE HAVASU FO	LA PAZ	BUREAU OF LAND MGMT
14 0100N 0170W 704	ALIQ	SESE;	LAKE HAVASU FO	LA PAZ	BUREAU OF LAND MGMT
14 0100N 0170W 709	ALIQ	E2SE;	LAKE HAVASU FO	LA PAZ	BUREAU OF LAND MGMT
14 0100N 0170W 709	ALIQ	N2,SW,W2SE,	LAKE HAVASU FO	LA PAZ	BUREAU OF LAND MGMT
14 0100N 0170W 710	ALIQ	W2,SWSE;	LAKE HAVASU FO	LA PAZ	BUREAU OF LAND MGMT
14 0100N 0170W 710	LOTS	1-5;	LAKE HAVASU FO	LA PAZ	BUREAU OF LAND MGMT
14 0100N 0170W 711	ALIQ	E2,E2SW;	LAKE HAVASU FO	LA PAZ	BUREAU OF LAND MGMT
14 0100N 0170W 711	LOTS	1-5;	LAKE HAVASU FO	LA PAZ	BUREAU OF LAND MGMT
14 0100N 0170W 714	ALIQ	W2;	LAKE HAVASU FO	LA PAZ	BUREAU OF LAND MGMT
14 0100N 0170W 715	ALIQ	ALL,	LAKE HAVASU FO	LA PAZ	BUREAU OF LAND MGMT
14 0100N 0170W 716	ALIQ	E2;	LAKE HAVASU FO	LA PAZ	BUREAU OF LAND MGMT
14 0100N 0170W 716	ALIQ	W2;	LAKE HAVASU FO	LA PAZ	BUREAU OF LAND MGMT
14 0100N 0170W 717	ALIQ	SE,	LAKE HAVASU FO	LA PAZ	BUREAU OF LAND MGMT
14 0100N 0170W 721	ALIQ	N2,SE;	LAKE HAVASU FO	LA PAZ	BUREAU OF LAND MGMT
14 0100N 0170W 728	ALIQ	E2;	LAKE HAVASU FO	LA PAZ	BUREAU OF LAND MGMT
14 0110N 0170W 728	ALIQ	SESE;	LAKE HAVASU FO	LA PAZ	BUREAU OF LAND MGMT
14 0110N 0170W 728	ALIQ	SESE;	LAKE HAVASU FO	MOHAVE	HAVASU NWR
14 0110N 0170W 729	ALIQ	ALL;	LAKE HAVASU FO	LA PAZ	BUREAU OF LAND MGMT

Serial Number: AZAR-- 0 031307

Act Date	Code	Action	Action Remarks	Pending Office
02/19/1962	124	APLN RECD		
02/19/1962	500	GEOGRAPHIC NAME	CENTRAL AZ PROJECT;	
02/19/1962	543	SEGREGATION (MINERAL)	ALL;	
02/19/1962	544	SEGREGATION (SURFACE)	ALL;	
02/19/1962	552	LAND SEGREGATED		
02/21/1962	103	ADDTL INFO RECD	8N-17W NOT 8S-17W	
04/02/1962	131	APLN WITHDRAWN IN PART		
04/16/1962	131	APLN WITHDRAWN IN PART		
09/13/1962	610	PUBLISHED	27FR9111;	
07/28/1964	104	ADDTL INFO RQSTD	FROM BR	
09/22/1964	104	ADDTL INFO ROSTD	FROM BR - 2ND REQUEST	
10/21/1964	103	ADDTL INFO RECD	FROM BR	
10/21/1964	103	ADDIL INFO RECD	FROM BR	

NO WARRANTY IS MADE BY BLM FOR USE OF THE DATA FOR PURPOSES NOT INTENDED BY BLM

BUREAU OF LAND MANAGEME CASE RECORDATION (LIVE) SERIAL REGISTER PAGE

Run Date/Time	e: 07/13/1	7 08:45 AM		Page 10) of 10
05/10/1965	131	APLN WITHDRAWN IN PART			
05/27/1965	610	PUBLISHED	30FR7114;		
03/25/1988	104	ADDTL INFO RQSTD			
05/31/1988	103	ADDTL INFO RECD			
04/14/1989	131	APLN WITHDRAWN IN PART			
04/14/1989	610	PUBLISHED	54FR15029;		
08/30/ <mark>1990</mark>	131	APLN WITHDRAWN IN PART			
08/30/1990	610	PUBLISHED	55FR35474;		
10/20/1991	372	SEGREGATION TERMINATED			
10/20/1991	873	OPEN TO ENTRY			
04/23/1996	131	APLN WITHDRAWN IN PART	7		
08/01/1997	131	APLN WITHDRAWN IN PART			
04/02/2003	130	APLN WITHDRAWN			
04/02/2003	970	CASE CLOSED			
07/28/2003	074	RESERVED FOR BLM-SO USE	ACKMT LTR TO BR		

Line Nr Remarks

Serial Number: AZAR-- 0 031307

0001	SEGREGATION	EXPIRED	15 YRS AFTER	ENACTMENT	OF FLPMA.
0002	04/02/2003 -	- APLN WD	J PER LETTER	FROM BR	
0003	07/28/2003 -	- SENT LT	R OF ACKNOWLE	EDGEMENT TO	BR

NO WARRANTY IS MADE BY BLM FOR USE OF THE DATA FOR PURPOSES NOT INTENDED BY BLM

Last revised 10/13/2015

TOWNSHIP 09 NORTH RANGE 17 WEST OF THE GILA & SALT RIVER MERIDIAN, ARIZONA

											IBDI					Acres	Kind of Entry or Purpose	Serial Number or Order Number		Remarks
SECs		NE 1			NW 1			SW				SE 1/		Lots	Other Description					
	NE	N₩S	W SE	NË	NW S	N SE	NE	NW	SW	SE	NEN	IW SI	N SE	For orders affecting	ng disposal or use of unidentified la	ands withdrawn for c	lassification, minerals, water, and/or othe	r public purposes, and inc	ian treaties ref	er to Index to Miscellaneous Documents
															ALL SECS 2, 16, 32, 36,		STATE GRANT	ACT OF CONGRESS		TITLE TO STATE TO FIX ON APPROVAL OF SURVEY, SUBJECT TO PRIOR RIGHTS,
															ALL SECS 2, 16, 32, 36,		STATE GRANT	ACT OF CONGRESS	1/25/1927	EXTENDS ACT OF 6/20/1910 TO MINERAL LANDS, SUBJECT TO PRIOR RIGHTS,
16															ALL,					
32															ALL,					
36															ALL,		WAIVER / SX	PHX-077371	1/11/1942	8N 7W,
4												_								
5																	·			
9														-						
10																				
11						_														
13		\perp			_															
14		_										\perp								
24						_	_								M&B, SUBDIV UNDEF,		RW TRANSMISSION LINE	PHX-080582	7/20/1942	PERPETUAL, 11N 18W
2						_						_			ALL,	640 60	WAIVER / SX	PHX-08515	10/14/1948	4N 15W,
4							<u> </u>													n_1
5		_	_								\perp	_								
9		_	_																	4
10						_							1							
11 .		_														_				
13		_	_																	
14						\bot	 										···			
24												_			M&B, SUBDIV UNDEF,		RW TRANSMISSION LINE	PHX-082297	2/2/1950	PERPETUAL, 11N 18W, AMENDED 9/21/1972,
3		\rightarrow											\bot							
4		_																		
5	_	_										_								
10				\square	\perp		\square	\square					\bot							
11		_	_																	
13																				

Page 1

.

											SU	BDIV	/ISIC	N			Acres	Kind of Entry or Purpose	Serial Number or Order Number		
SECs		IE 1/			NW				W 1		Τ		E 1/4		Lots	Other Description					
	NE N	W SI	W SE	NE	NW	sw s	SE I	NE N	WS	w s	iΕΝ	IE N	W SV	V SE	For orders affecti	ng disposal or use of unidentified l	ands withdrawn for	classification, minerals, water, and/or other	public purposes, and inc	tian treaties, ref	er to Index to Miscellaneous Documents
14				Ļ	\square		_	⊥		\downarrow	\perp	⊥		_							
24						_					_					M&B, SUBDIV UNDEF,		R/W CANAL	AR-03774	7/18/1952	11N 18W, REL AND CASE CLOSED 7/15/1985,
13		_							_							SUBDIV UNDEF,					
14													_			SUBDIV UNDEF,					
15					\square											SUBDIV UNDEF,					
16								X I	x		;	x x									
17																SUBDIV UNDEF,					
18																SUBDIV UNDEF,		R/W GAS PIPELINE	AR-031091	11/6/1961	PREPERMIT, 9N 16W, APPVD 1/6/1965, PERPETUAL,
3																ALL,					
4																ALL,					
5																ALL,					
8																ALL,					
9								Т								ALL,					
10																ALL,					
11									T	Τ						ALL,					
12					П			x :	x)	x ()	x)	< x	(X	X							
13								Τ								ALL,					
14					П			Τ								ALL,		· · · · · · · · · · · · · · · · · · ·			
15											T			T		ALL,					
16								T	Τ	1	Τ			Γ		ALL,					
21					Π			Т			Τ			Τ		ALL,					
22			Τ							T						ALL,					
23		┭			\square					T	T	T				ALL,					
24	\square					╈				╈	1		1	1	[ALL,		·····		-	
25			-			\top	╈	╈	\uparrow	\uparrow	\uparrow	╈		┢	1	ALL,		<u> </u>			
26	\square	+-								1	╈		\top	┢	1	ALL,					
27		\top				+	+	-		╈	1		\top			ALL,		<u></u>			
28			-			+	+		1	\dagger	+	1		1	1	ALL,					
32	x x	<u>, x</u>	(x			╈	+	┢		╈	1,	< x	X	X	1			+			
33			+		\vdash	+	1	+		╈	+	+	+-	\uparrow		ALL,					
		I.	I	1	1	I	I	I.	1	I	I.	I.	I	1	I	[,	I	I	I	I	I

Last revised 10/13/2015

TOWNSHIP 09 NORTH RANGE 17 WEST OF THE GILA & SALT RIVER MERIDIAN, ARIZONA

																				Serial Number or		
SECs												JBD			·			Acres	Kind of Entry or Purpose	Order Number	Action Date	Remarks
0200		NE 1		_		V 1/4			SW				SE '			Lots	Other Description					
	NE	NW	SW S	E NE	NW I	SW	SE	NE	NW	SW	SE	NE	NW	SW	SE	For orders affectin		ands withdrawn for o	classification, minerals, water, and/or other	public purposes, and In-	dran treaties_ref T	er to Index to Miscellaneous Documents
34		_	+	╇	┢						-		_	_	_		ALL,					
35		_	_	+-		\square			_	\neg					_		ALL,					
36																	ALL, 5N 1E,		APLN / WDL CENTRAL ARIZONA PROJECT	AR-031307	2/19/1962	PART ELIM 4/5/1965,
14								х	х			-+	х									
15								х	х			х	х									
16								х	х			х	х									
17								х	х	х	х	X	x	х	х							
18										х	х			х	х				RW GAS PIPELINE	AR-031091	1/6/1965	PERPETUAL, OTHER TPS 9N 18W, 9N 19W, AMENDED 3/7/2002,
13						Γ		х	х			х	х									
14				Т	Γ							Х	Х				10N 15W,		R/W GAS PIPËLINE	AR-031043	1/26/1965	PERPETUAL, EFF 1/1/1965,
3															Τ		ALL,					
8				х	X	х	Х	х	Х	х	Х	х	х	x	Х							
10	х	х	x x	(X	X	х	х					х	х	х	Х							
11		T			Γ												ALL,					
12			Τ		1			х	x	Х	х	х	x	х	Х							
13																	ALL,					
14	х	x	x x	(X	X	х	Х					х	х	х	х							
16				X	X	Х	х	X	х	х	X	х	х	х	x							
21																	ALL,					
24					\square	П											ALL,					
27				X	X	X	х	x	x	х	x	х	x	x	х			-				· · · · · · · · · · · · · · · · · · ·
28					\uparrow				1								ALL,		······			
32	х	x	x x		\top			\dashv	-	╡	-†	x	x	x	x			· · ·				
33			\top	\top	1-				+	┫		╡	╡				ALL,					
34						\square			╡			T	T	1			ALL,		ELIM WDL CENTRAL ARIZONA PROJECT, APLN 2/19/1962	AR-031307	4/5/1965	1N 7E,
10						х						1					5N 1E	40 00	APLN / WDL CENTRAL ARIZONA PROJECT	A-997	5/12/1967	RECL,
	ENT	IRE 1	TOWN	SHIP										T			1N 13W,		O PROPOSED CL FOR MULTIPLE USE MANAGEMENT	A-1099		SEGREGATES THE PUBLIC LANDS FROM APPROPRIATION UNDER AGRICULTURAL LAND LAWS, PS SX, PUB IN FR 7/27/1967, O CL 10/17/1967, PUB IN FR 10/23/1967, CL TERM 10/7/1981,

Page 3

Page 4

												BDIV					Acres	Kind of Entry or Purpose	Serial Number or Order Number		
SECs		NE 1/			NW 1				W 1/	4		SI	E 1/4		Lots	Other Description					
	NE I	WV SI	W SE				E NE				E N	ENV	V SW	SE	For orders affecting	ng disposal or use of unidentified la		assification, minerals, water, and/or other			
5		_			X .	_	_	_	$\langle \rangle$	_		\perp	1				<u>.</u>	RW HIGHWAY	A-1175	5/23/1968	TO TERM 5/23/2018, OTHER TPS 10N 17W, 11N 17W,
5		_			<u>×</u> .	×	-	1	$\langle \rangle$	(+				-				
7	X		X	$\left \right $	_	_					Ľ	< [X		S2SWSE,	- - - ,				
8	-	_	_				_		_	1.	_		_			W2W2NW,					
18	_					×)	< X									NWNWNE,		RW ROAD	A-7316	11/8/1974	OTHER TPS 9N 18W, 9N 19W, 10N 17W, 11N 17W, REL 11/27/1989, CAS CLOSED 11/29/1989,
1																ALL,	-				
4																ALL,					
6																ALL,					
8																ALL,					
12	•															ALL,					
14																ALL,					
17												-				ALL,					
22																ALL,					
25																ALL,					
33																ALL,	6398 00	LEASE / OG	A-15367	6/9/1981	EFF 7/1/1981,
5																ALL,					
9																ALL,					
10																ALL,					
11																ALL,					
15																ALL,					
16																ALL,					· · · · · · · · · · · · · · · · · · ·
20																ALL,					
23																ALL,					
27																ALL,					
31																ALL,	6401 00	LEASE / OG	A-15396	5/28/1981	EFF 6/1/1981, TERM 6/1/1984, OG SIM PART OCT 1984,
2		X	(X		;	< >	x x	X	X	x	X	(X	X	Х	1-4						
7																ALL,					
13																ALL,					
19				II								Γ				ALL,					

Page 5

											sı	UBD			I			Acres	Kind of Entry or Purpose	Serial Number or Order Number	Action Date	Remarks
SECs	I	NE 1	/4		NW 1	1/4		S	SM .	1/4			SE	1/4		Lots	Other Description		······································			
	NE I	WW S	SW SE	NE	NW S	SW S	EN	EN	Ŵ	sw	SE	NE	₩W	SW	SE	For orders affectin	g disposal or use of unidentified la	ands withdrawn for o	assification, minerals, water, and/or other	public purposes, and Inc	ian treaties, ref	er to Index to Miscellaneous Documents
21					\square				_								ALL,					
32																	ALL,					
36																. .	ALL,	4475 60	LEASE / OG	A-14319	7/16/1981	EFF 8/1/1981, TERM 8/1/1984, OG SIM PART FEB 1985,
28																	ALL,					
29																	ALL,					
30																	ALL,	1919 00	LEASE / OG	A-16038	7/16/1981	EFF 8/1/1981,
4						x			х	Х	Х			Х								
5	х		x																			
9	х	х	X	X				Τ										-				
10					П	x)	$\langle \rangle$	$\langle $		T		х	Х		х							
11		Τ		1	Π		Τ	Т		Х	Х											
13						х	×		х				х	х	х							
14	x	X I	x x	х	Π		Τ	Т									1N 4W,		RW TRANSMISSION SITE	A-10987	10/12/1981	PERPETUAL, RECL,
24						Т				Τ							ALL,					
26																	ALL,					
34																	ALL,					
35								Т		T							ALL,	2560 00	LEASE / OG	A-16972	10/14/1981	EFF 11/1/1981,
5	х	х		х	х	x	(10N 17W,		FUP	A-17607	6/29/1982	CASE CLOSED 5/8/1998,
4					х	x	×		х	х	х											
5								Τ				_					E2E2NE,					
9		x :	x	x	х	x)		Τ	Т		Π	х	Х	Х	х							
10								Т		х												
15				X	х	x)	< X		x	x	х		х	Х								
16	x								Т													
22	X	x ;	хх	x					1		1	х			х							
23				1			X		x	x	x						SWSWSWNW,			1		
26	_†	┭		X	х	x)								Х								
35	X	x ;	хх	-	х	_		╈	1	╈		х	_		х		LD TP 5N 1E,		RW CENTRAL ARIZONA PROJECT	A-22075	5/13/1986	PERPETUAL,
5	1					x	1	1;	x	x					-+					<u>, </u>		
7	x	+	x				1	\dagger	╈	_	x	x		х	x							

Page 6


											s		DIVIS					Acres	Kind of Entry or Purpose	Serial Number or Order Number		Remarks
SECs		NE 1				1/4				1/4				1/4		Lots	Other Description					
	NE	NW S	SW SE	: NE			SĒ	NE	NW	SW	SE	NE	NW	SW	SE	For orders affects	ng disposal or use of unidentified la	inds withdrawn for	classification, minerals, water, and/or other	r public purposes, and Inc	tan treaties, ref	er to Index to Miscellaneous Documents
8		_		+	X	Х		_	_				 	_	-							
18		$ \downarrow$		X	X	Х	Х		_								NWNWNE,		RW ACCESS ROAD	A-23854	5/15/1989	PERPETUAL,
24		_									X	X	X	X	x		PART NESW, SENWSW, SWSW,					
25																	ALL,					
36																	ALL,		WDL EAST CACTUS PLAIN WILDERNESS AREA, PL 101-628	AZA-25498	11/28/1990	SEGREGATED FROM THE PUBLIC LAND LAWS AND THE MINING LAW INCLUDING THE MINERAL LEASING LAWS, PERPETUAL, LD TP 8N 16V.
19																	ALL,					
20																	PART,					
21																	PART,					
22															İ –		PART,					
23														\vdash			PART,					
26					_												PART,					· · · · · · · · · · · · · · · · · · ·
27				\top										1		<u> </u>	ALL,					••••
28																	ALL,					
29											-			╞──		1	ALL,					
30																	ALL,					
31										_							ALL,		······································			
32																	ALL,					
33																·	ALL,					
34																	ALL,					
35								1									PART,		WDL EAST CACTUS PLAIN WILDERNESS AREA, PL 101-628	AZA-32444		SEGREGATED FROM THE PUBLIC LAND LAWS AND THE MINING LAW INCLUDING THE MINERAL LEASING LAWS, PERPETUAL, LD TP 8N 16
5																	PART W2W2NW,		· · · · · · · · · · · · · · · · · · ·			
6	х	X	х	X	х	х	х	x	х	х	х		х	х			PART SENE, E2SE,					
7				х	х	х			×	х							PART NENE, W2NE, SENW E2SW,					
18					х										-		PART NENW, S2NW,		WDL GIBRALTAR MOUNTAIN WILDERNESS AREA PL 101-628	AZA-25499		SEGREGATED FROM THE PUBLIC LAND LAWS AND THE MINING LAWS, INCLUDING THE MINERAL LEASING LAWS PERPETUAL, OTHER TPS 9N 18W, 10N 17W 10N 18W, 11N 18W,
5																	SESWNW					
7							٦			Π		х										

Last revised 10/13/2015

TOWNSHIP 09 NORTH RANGE 17 WEST OF THE GILA & SALT RIVER MERIDIAN, ARIZONA

	SUBDIVISION																			Serial Number or		
SECs		NE 1	14	1	NW	1/4	1/4 SW 1/-					SOR				Lots	Other Description	Acres	Kind of Entry or Purpose	Order Number	Action Date	Remarks
					1						SE 1/4						ande withdrown for	classification, minerals, water, and/or other	public purpages, and in	dan trantan raf	ar ta Indev la Missellangeus Desumante	
8			, 11 JL	-		304	JL	NL		300	I		199	1 30	36	For orders anecti		ands withdrawn for	classification, minerals, water, and/or other	public purposes, and in-	dian treaties, rei	er to index to miscellaneous Documents
<u> </u>		+		+						+	╞	╇	+	+		 	NENWNW,					
18																	NWNESE, SENESE,		R/W APIARY SITES	AZA-29444	3/5/1996	TO TERM 3/4/2016, OTHER TP 10N 17W,
5	x	х		X	x	х	х										10N 17W,		FUP	AZA-29590	5/1/1996	EXPIRED 5/1/2007, CASE CLOSED 8/6/2008,
4						х			x	X	X		Т	X				-				
5	X		X	Τ								Γ	Τ		T							
9	X	x	X	X					Γ	Γ		Γ	Τ	Τ								
10	Π			1		х	х	х		Γ	Γ	X	X		X					_		
11				Γ	Τ					Х	X	Τ				_						
13			Т		1	х		х	х		Γ		X	X	X							
14	×	X	××	x													LD TP 1N 4W,		R/W FIBER OPTIC COMMUNICATION SYSTEM	AZA-30316	6/4/1999	TO TERM 10/16/2036,
16								х	x	X	X	Γ									T	
17										X	X	Γ	Γ	X	x							
18										X	X		Τ	X	х							
21	X	x		X	X																	
22	х	X :	x x	X	X	х	х		Γ	Γ		Τ	Γ									
23			Τ			х	х	х				X	X									
24	X	x :	x x				х	х	x								LD TP 9N 16W,		RW NATURAL GAS PIPELINE AMENDED	AR-031091	3/7/2002	PERPETUAL,

Page 7





7015 0640 0003 5824 0564







Arizona BLM Attn: Cashier One N. Central Ave., Ste. 800 Phoenix, AZ 85004

PHUENCK, ARIZONA

